



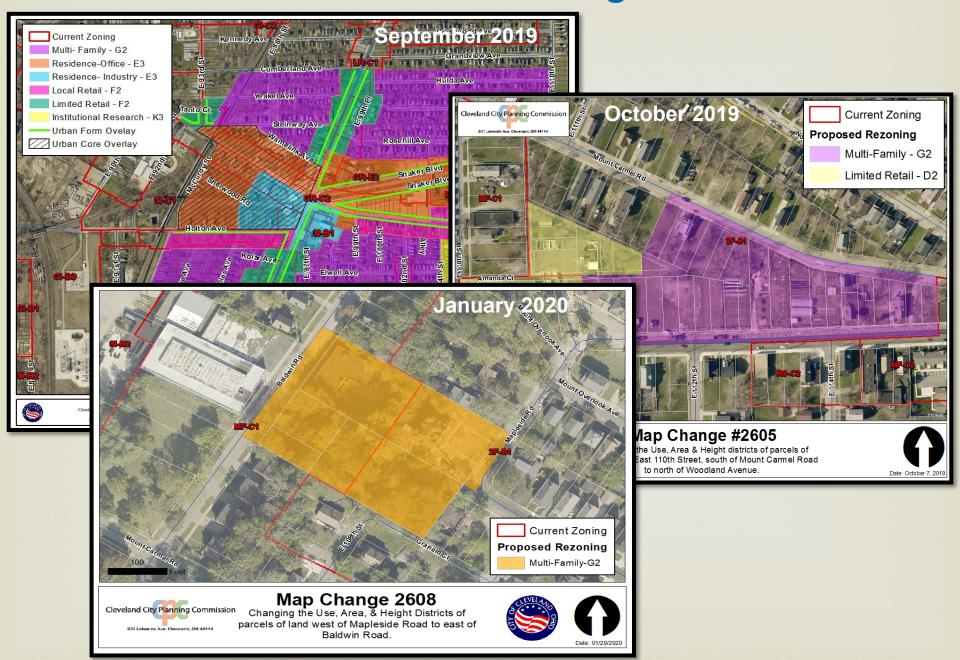


## **Purpose of Rezoning**

To consolidate a variety of zoning districts to align with the #WoodhillUpNext Choice Neighborhood Transformation Plan

- To allow implementation of HUD grant to address core goals of neighborhood revitalization strategy
  - To permit by right rebuilding of distressed public housing, create new + safe housing options, leverage community investment to provide vital services, improved educational opportunities and access to transit and jobs

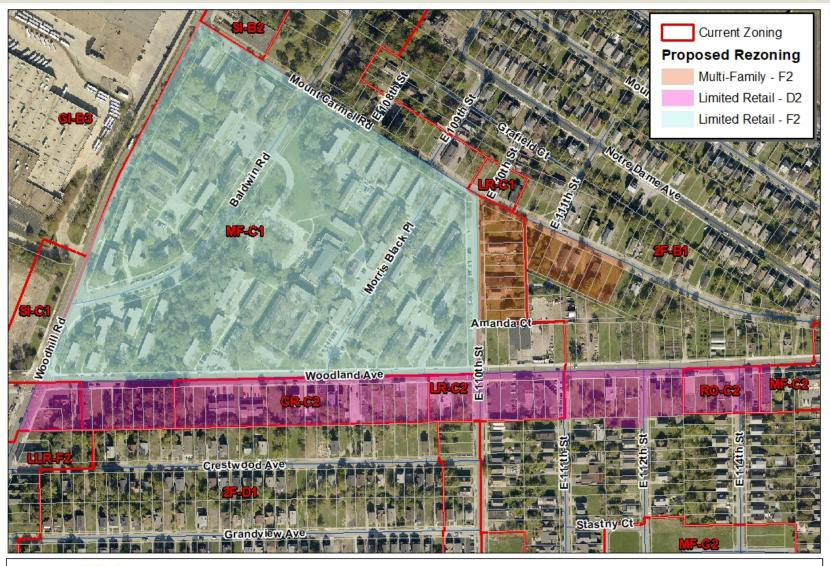
#### **Recent Rezonings**



# **Current Zoning & Permitted Uses**



#### **Proposal**



Cleveland City Planning Commission 601 Lakeside Ave. Dieveland, OH 44114

Date: August 20, 2020

Map Change 2617
Changing the Use, Area, & Height Districts of parcels of land east of Woodhill Road and South of Mount Carmel Road.



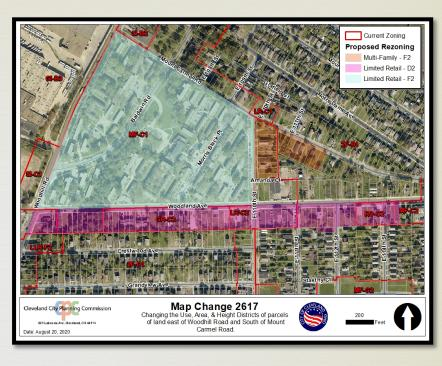




### **Proposal**

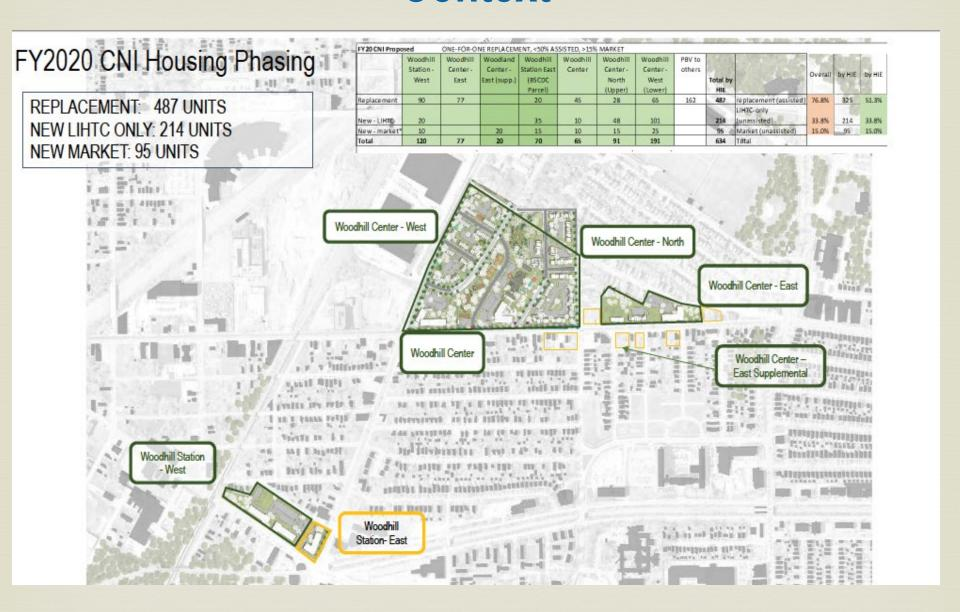
Multi-Family Residential – F2: This allows infill development, and allows CMHA to use the Choice Award to neighborhood revitilization. Permits by right townhouses, row houses, apartment houses, one family houses and two family houses.

Limited Retail – D2/F2: Permits Residential Uses, retail stores, food stores, variety stores, shoe stores, drug stores, eating places, professional offices, office buildings, hotels, banks, and other retail business uses. (§343.22). This will allow current neighborhood business to continue operating without issue, giving maximum flexibility while prohibiting nuisance uses.






#### Context



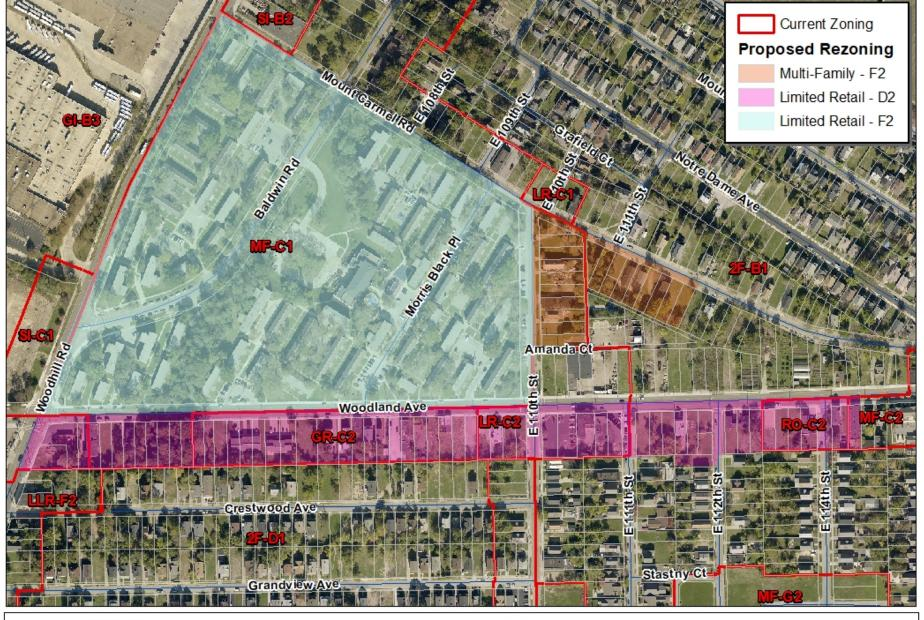
# **Existing Conditions**













Date: August 20, 2020

Map Change 2617
Changing the Use, Area, & Height Districts of parcels of land east of Woodhill Road and South of Mount Carmel Road.



