Map Change 2613: 2258 Literary

DP&S: October 6, 2020





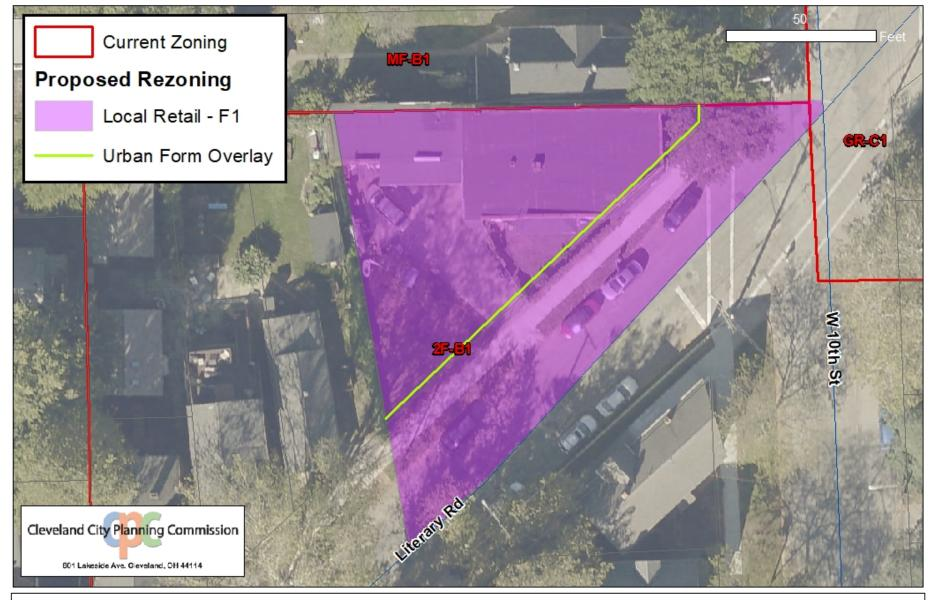
Purpose of Rezoning

- To rehab and develop a mixed use building with a storefront with upstairs apartments & carriage house
- In process to split lot to allow for new mixed use building on other side of driveway
- To develop this important mixed use node at this intersection to contribute to character of neighborhood

Process

- Comprehensive project development with City Planning Staff & other stakeholders
 - Planning Commission
 - City Council
 - Adoption

 To ensure that new uses & development will promote quality, pedestrian friendly, & sustainable development





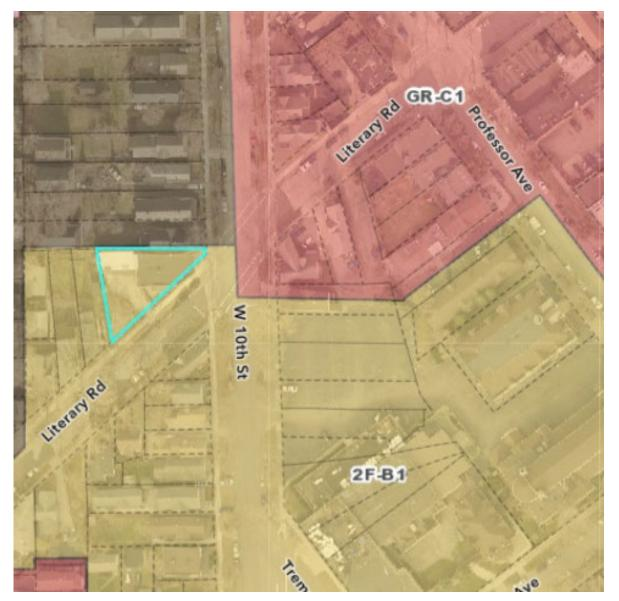
Map Change 2613

Changing the Use, Area & Height Districts of a parcel of land on the northwest side of Literary Road at the intersection of West10th Street known as Permanent Parcel Number 004-12-091 and adding an Urban Form Overlay along the Literary Road frontage.



Date: 07/07/2020

Current Zoning



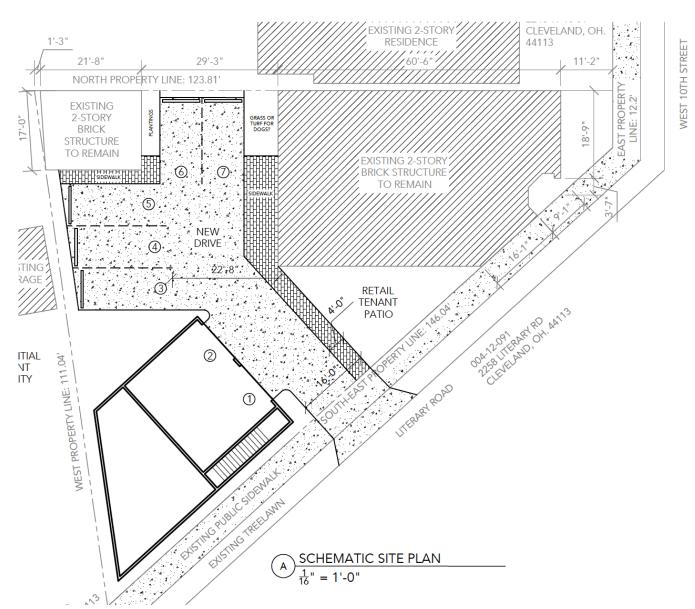
Two Family Residential: One family houses, two family houses, playgrounds, churches, libraries, hospitals, etc. (§337.03)








Development Proposal



Site Plan Credit: Developer DR Proposal 2020





Map Change 2613

Changing the Use, Area & Height Districts of a parcel of land on the northwest side of Literary Road at the intersection of West10th Street known as Permanent Parcel Number 004-12-091 and adding an Urban Form Overlay along the Literary Road frontage.



Date: 07/07/2020