CITY PLANNING COMMISSION

#### Map Change 2674

#### Development, Planning & Sustainability

April 09, 2024



**CITY PLANNING COMMISSION** 

CITY PLANNING COMMISSION

# Proposal

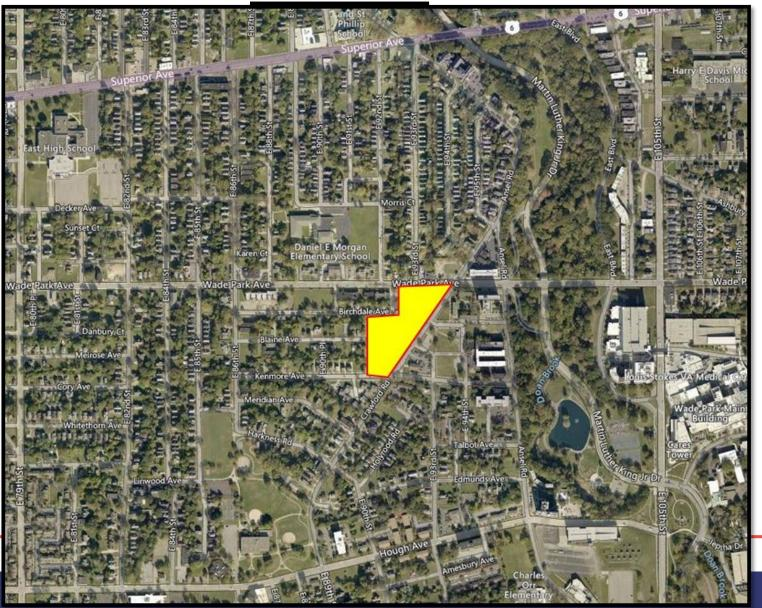
Changing the Use, Area & Height Districts of parcels of land west of Crawford Road between Wade Park Avenue and Kenmore Avenue and adding an Urban Form Overlay to the south side of Wade Park Avenue. (MC 2674)

# Purpose

- To correct a split-zoning issue to enable the proposed multifamily LIHTC development
  - To promote a diversity of housing typologies

**CITY PLANNING COMMISSION** 

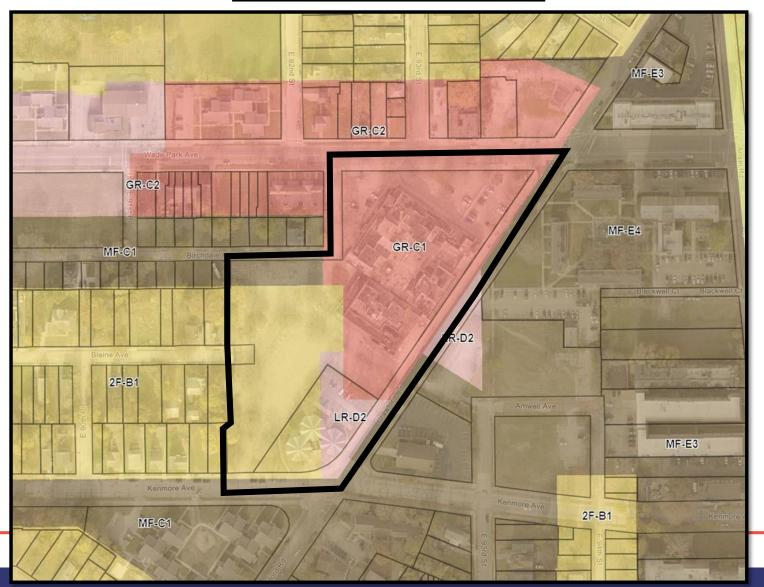
```
Location
```





**CITY PLANNING COMMISSION** 

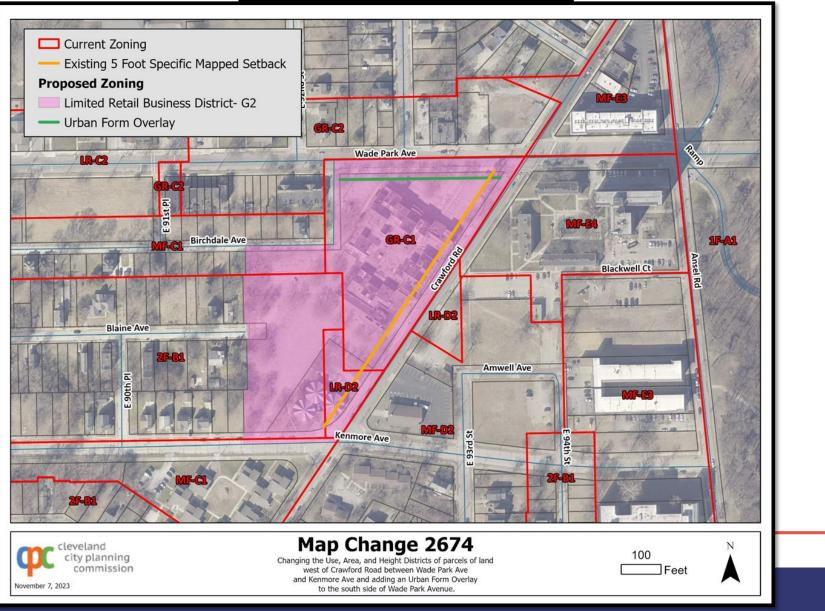
# Current Zoning



CITY of CLEVELAND

**CITY PLANNING COMMISSION** 

## Proposed Zoning





**CITY PLANNING COMMISSION** 



#### CITY of CLEVELAND

**CITY PLANNING COMMISSION** 



## Existing Context







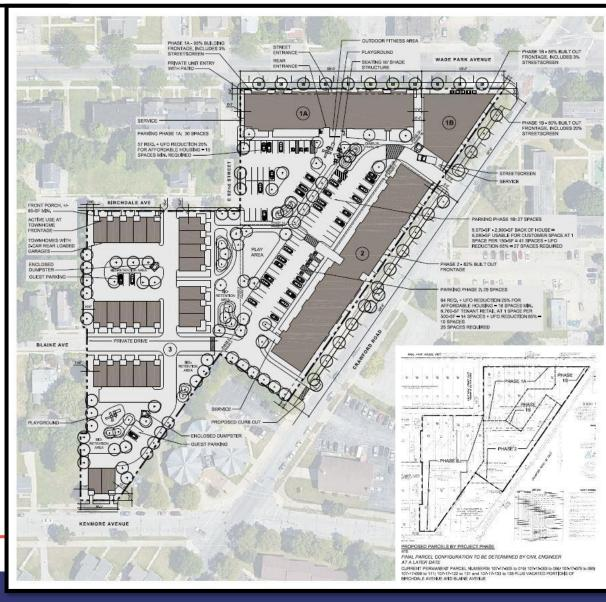
#### CITY of CLEVELAND

\_\_\_\_\_

**CITY PLANNING COMMISSION** 

# Site Plan

- 4 Story Multi-Family Building
  - 54 Units
- 4 Story Mixed-Use Residential
  - 64 Units
  - 6,700 sf tenant spaces
- 2-3 Story Town Homes
  - 24 Units
- Food Hall Market
  - 9,000 sf



CITY of CLEVELAND MAYOR JUSTIN M. BIBB

**CITY PLANNING COMMISSION** 

### Proposed

