Map Change 2662

Development, Planning & Sustainability Committee February 7, 2023





Proposal

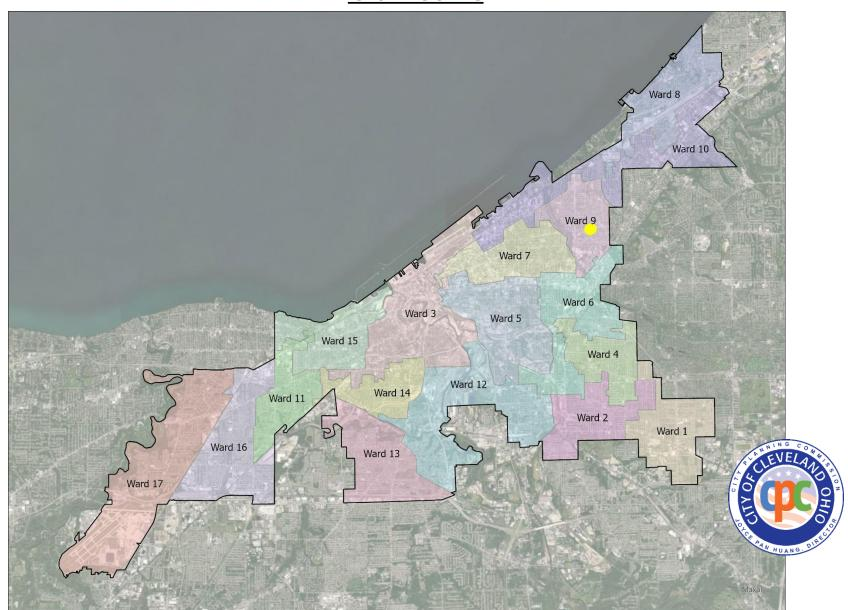
Changing the Use, Area & Height Districts of parcels of land south of Superior Avenue between East 111th Street & East 112th Street (MC 2662)

<u>Purpose</u>

- To allow CHN & EDEN LIHTC development
 - To allow different housing typologies
 - Consolidate Zoning Districts



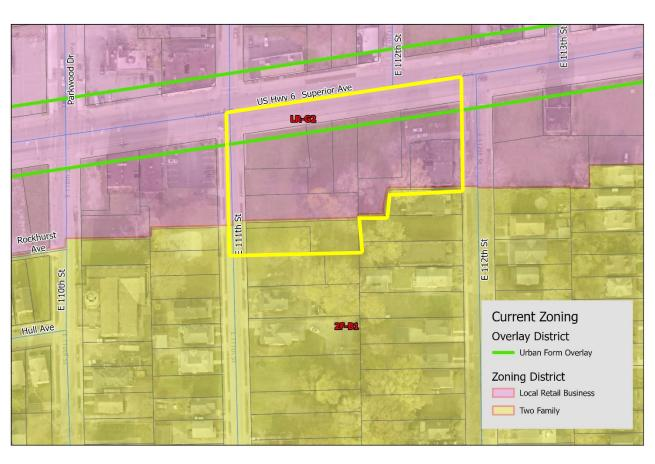
<u>Cleveland</u> <u>Context</u>



Current Zoning

Local Retail Business – G2 Two Family – B1

Urban Form Overlay -- Superior Ave



Existing Conditions



Superior & E 111St Southeast view

Existing Conditions






Superior Ave Southeast view

Existing Conditions

E112 St Northwest View



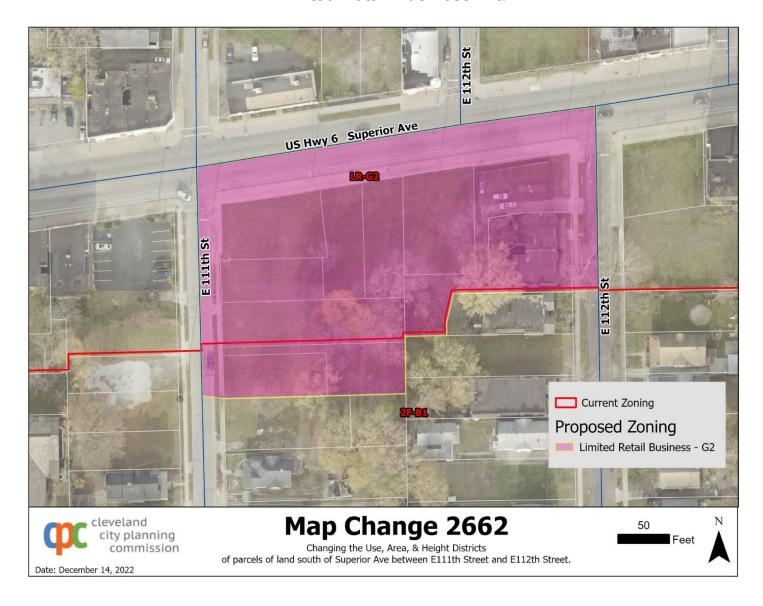
Existing Conditions

E111 St Northeast View



Proposed Zoning

Limited Retail Business - G2



Proposed Development







11100 SUPERIOR AVE. CLEVELAND, OHIO 44106 NOVEMBER 16, 2022 EDEN, INC. CHN HOUSING PARTNERS HITI, DIFRANCESCO AND SIEBOLD, INC.

Proposed Zoning

Limited Retail Business - G2

