Map Change 2655

Development, Planning & Sustainability Committee

October 18, 2022



cleveland city planning commission



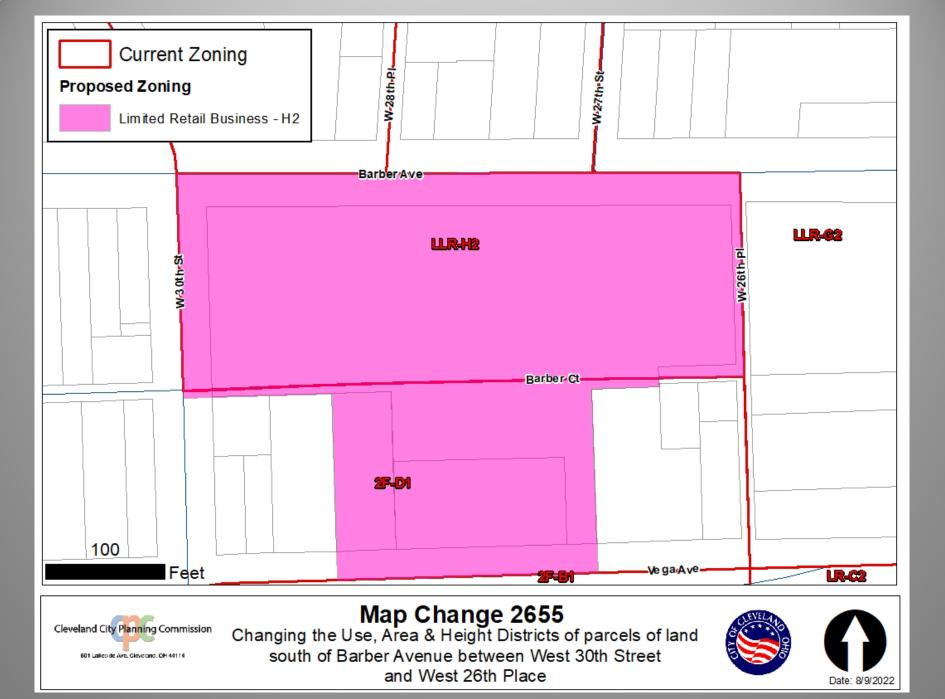
Proposal

Changing the Use, Area & Height Districts of parcels of land south of Barber Avenue between West 30th Street and West 26th Place (Map Change 2655).

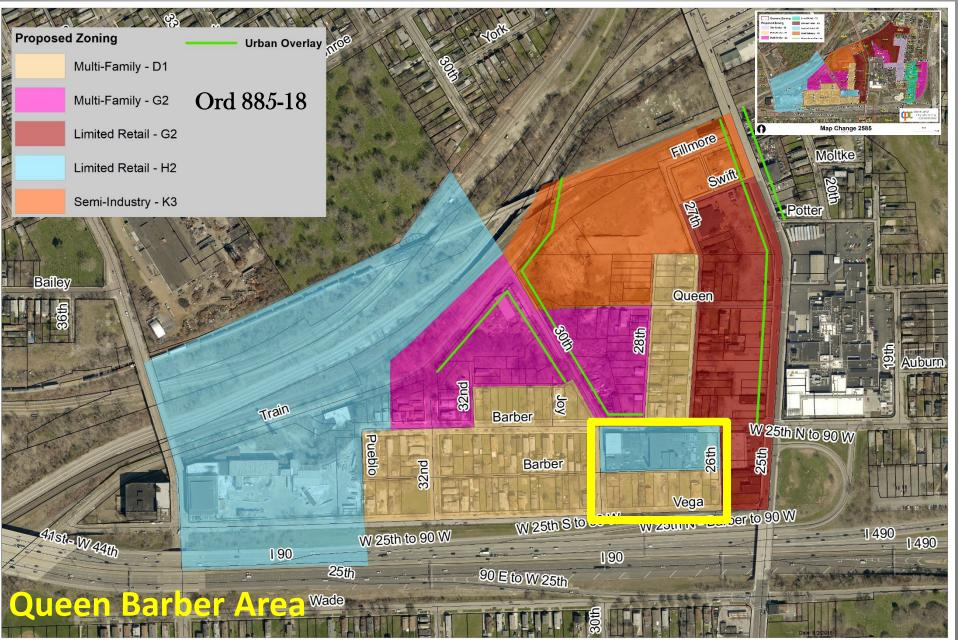
<u>Purpose</u>

Align zoning with the land use

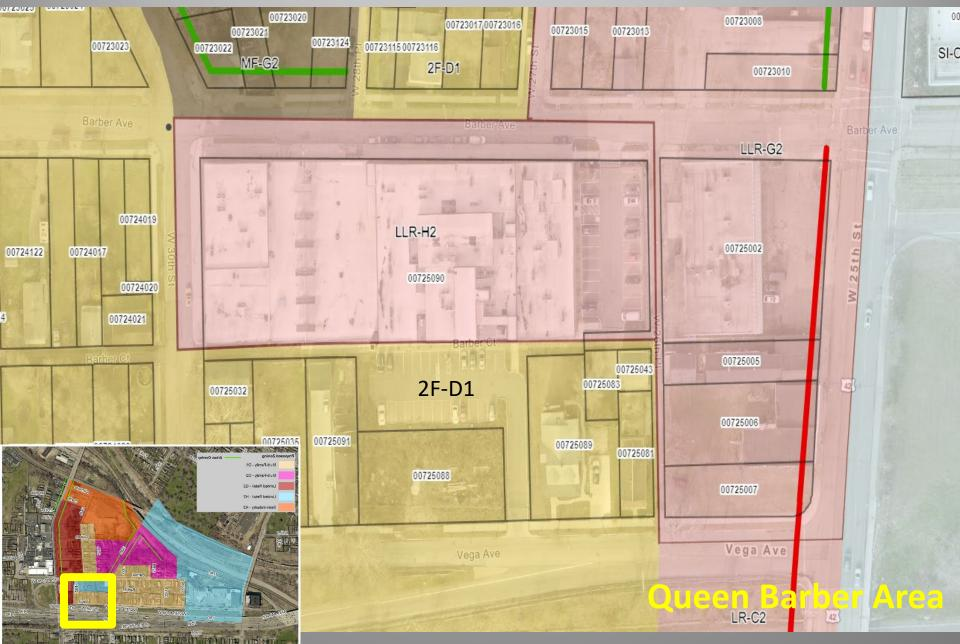
- Southern portion of PPN 007-25-090 of BVQ Lofts is zoned Two-Family Residential while the northern portion of this property is zoned Limited Retail.
- Split-zoning defaults to most restrictive zoning so lot considered 2F-D1.
- Presents refinancing issue due to §359.03 Nonconforming Uses & Structures




Neighborhood Rezoning Proposal – Jan 2019



Current Zoning
















Rezoning Proposal

