City of Cleveland Property Inventory 2022 Update

> Cleveland City Council September 27, 2022



Western Reserve Land Conservancy

land • people • community

Thriving Communities Program

Formed in 2011 to extend the Conservancy's mission into urban areas:

- 1. Establish county land banks throughout the WRLC footprint, then through the state of Ohio
- 2. Seek funding for demolition or rehabilitation of blighted properties
- 3. Restore Cleveland's depleted tree canopy through creation of greening interventions, grant programs, and educational outreach
- 4. Create change in land use to foster ecological, community, and financial resiliency.



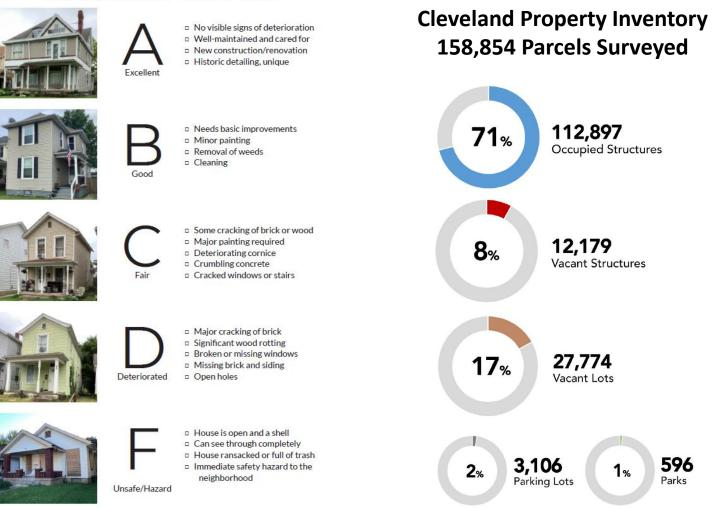
Thriving Communities Program



Remove toxins, add nutrients



Property Inventory Grading Scale





Occupied Buildings

85% Of Occupied Structures are in Excellent or Good Condition.

Only 1,528 occupied structures were rated as "Deteriorated." 107 occupied structures were rated as "Unsafe." Occupied Structures by Condition 1% 0% 0%

43%

14%

42%

A - Excellent

B - Good C - Fair

D - Deteriorated

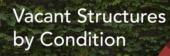
F - Unsafe/Hazard

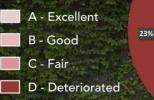
Vacant Buildings

10% Of Structures in Cleveland are Vacant.

The majority of vacant structures were rated as fair, deteriorated, or unsafe.

1,667 of vacant structures rated as unsafe will likely require demolition in near future.





F - Unsafe/Hazard



| Neighborhood | Resid Structure | Occupied Resid Structure | Vacant Resid Structure | Structure | Resid D | Resid Vacant D or F | % Resid Structure vac D or F |
|-------------------------|--------------------|--------------------------------|------------------------------|-----------|---------|---------------------------|------------------------------------|
| St.Clair-Superior | 1956 | 1524 | 432 | 22% | 289 | 234 | 12.0% |
| Kinsman | 1704 | 1399 | 305 | 18% | 221 | 151 | 8.9% |
| Glenville | 8678 | 7127 | 1551 | 18% | 1054 | 757 | 8.7% |
| Hough | 2330 | 1944 | 386 | 17% | 256 | 196 | 8.4% |
| Buckeye-Woodhill | 1518 | 1269 | 249 | 16% | 157 | 127 | 8.4% |
| Mount Pleasant | 5581 | 4689 | 892 | 16% | 539 | 405 | 7.3% |
| Broadway-Slavic Village | 7101 | 5983 | 1118 | 16% | 636 | 491 | 6.9% |
| Union-Miles | 7086 | 6032 | 1054 | 15% | 671 | 494 | 7.0% |
| Collinwood-Nottingham | 3686 | 3204 | 482 | 13% | 271 | 185 | 5.0% |
| Fairfax | 1518 | 1339 | 179 | 12% | 135 | 87 | 5.7% |

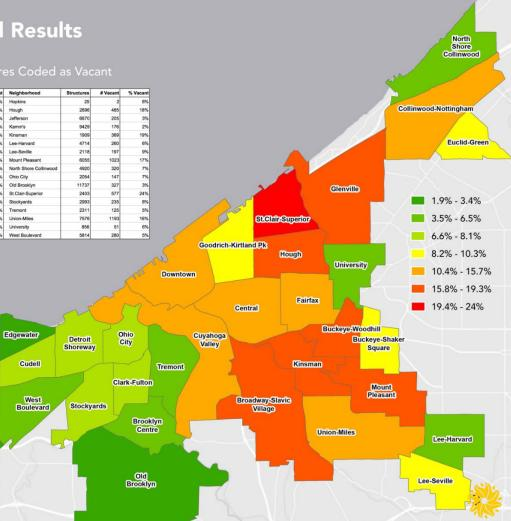


Neighborhood Results

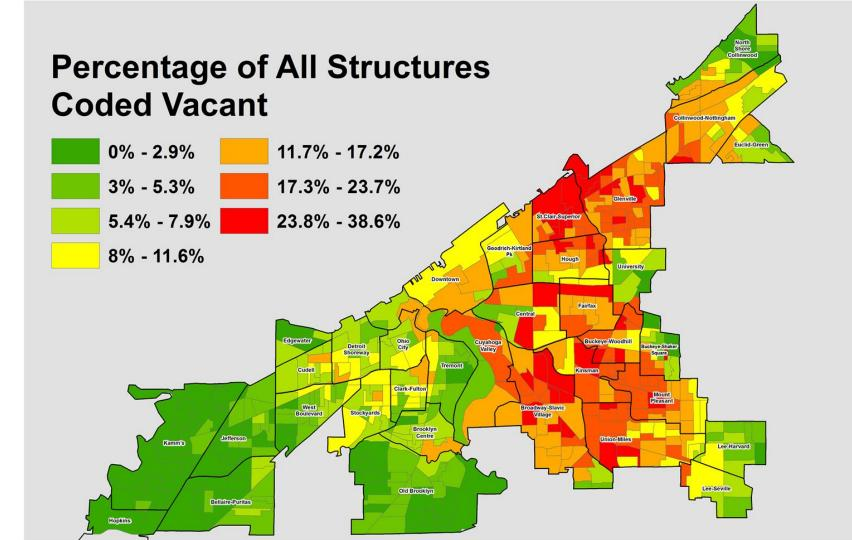
Kamm's

Bellaire-Puritas

| Neighborhood | Structures | # Vacant | % Vacant | Neighborhood | Structures | # Vacant | % Vacan |
|-------------------------|------------|----------|----------|------------------------|------------|----------|---------|
| Bellaire-Puritas | 5515 | 187 | 3% | Hopkins | 25 | 2 | 8% |
| Broadway-Slavic Village | 7989 | 1342 | 17% | Hough | 2696 | 485 | 18% |
| Brooklyn Centre | 2525 | 155 | 6% | Jefferson | 6670 | 205 | 3% |
| Buckeye-Shaker Square | 3086 | 318 | 10% | Kamm's | 9429 | 176 | 2% |
| Buckeye-Woodhill | 1745 | 311 | 18% | Kinsman | 1909 | 369 | 19% |
| Central | 1187 | 160 | 13% | Lee-Harvard | 4714 | 260 | 6% |
| Clark-Fulton | 2403 | 184 | 8% | Lee-Seville | 2118 | 197 | 9% |
| Collinwood-Nottingham | 4255 | 629 | 15% | Mount Pleasant | 6055 | 1023 | 17% |
| Cudell | 2416 | 175 | 7% | North Shore Collinwood | 4920 | 320 | 7% |
| Cuyahoga Valley | 226 | 30 | 13% | Ohio City | 2054 | 147 | 7% |
| Detroit Shoreway | 3155 | 255 | 8% | Old Brooklyn | 11737 | 327 | 3% |
| Downtown | 638 | 79 | 12% | St.Clair-Superior | 2403 | 577 | 24% |
| Edgewater | 1296 | 34 | 3% | Stockyards | 2993 | 235 | 8% |
| Euclid-Green | 1764 | 173 | 10% | Tremont | 2311 | 125 | 5% |
| Fairfax | 1828 | 254 | 14% | Union-Miles | 7576 | 1193 | 16% |
| Glenville | 9360 | 1782 | 19% | University | 856 | 51 | 6% |
| Goodrich-Kirtland Pk | 1408 | 139 | 10% | West Boulevard | 5814 | 280 | 5% |



Esri, HERE, DeLorme, MapmyIndia, © OpenStreetMa

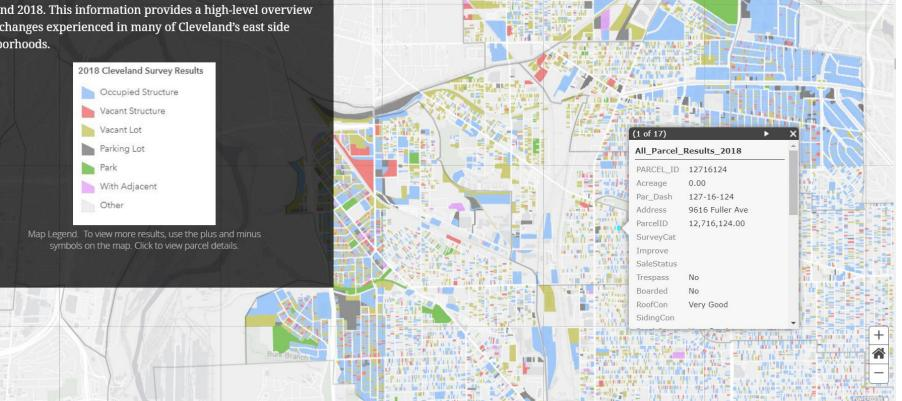




| 🐔 Chrome File | Edit View | History | Bookmarks | People Wi | ndow | Help | | ŝ | | * 🛇 | 99 | % 💽 | Thu 10 | 33 AM | Paul Boeh | nlein | QIE |
|---|--------------------|-------------|-----------------|------------------|------------|-----------------------------|------------|------------|---------|-----------|------------------------|--------|--------|-----------|-------------|----------|---------------------|
| \varTheta 🔿 🖸 🕒 [NST] Expl | orer > | | | | | | | | | | | | | | | | Paul ⊯ [∂] |
| | eocando.case.e | du/nst/v | iew.jsp | | | | | | | | | | | | | | ☆ = |
| 🔛 Apps 🧉 Apple W | Wikipedia 🕒 G | Google 🙎 | Google Maps | 📀 7-Day Fore | cast for L | 📄 Bills | TV | 🚞 Loveland | 💋 Field | Directors | WebM | | | | | Cthe | Bookmarks |
| MANDEL SCHOOL OF APPLIED SOCIAL SCIENC CASE WESTERN RE U N I V E R S I T Y | | | | | | | | | с | WRU Home | e Apply | / Give | Visit | Find | search | wru | ۹) |
| NST Home NST Resource | es Data Dictiona | ary NST / | ArcGIS Online N | laps About the | e Poverty | y Center C | Contact Us | 5 | | | | | pt | oehnlein@ | wrlandconse | rvancy.c | org [log out] |
| | | | | | | | | | | | | | | | | | |
| | | | | Select Colu | mns | | | | | × | | | | | | | |
| | | | | - TCI 201 | 5 Surve | ev (all / no | one) | | | | | | | | | | |
| Select Columns | Download U | lpload | Reports | Surve | ey Date | | | | | | | | | | | | |
| Browsing parcels from the | | inty group |) | Gene | | Use | | | | | age | Next | Page | Reload | 10 | ▼ recor | ds per page |
| Showing 1 to 10 of 55041 | L3 records | | | Cate | | | | | | | | | | | | recor | us per page |
| | | | | Grad | _ | | | | | | | | | | | | |
| | Core | | | ✓ Open | | | | | | | | | | | | | |
| | Parcel Numbe | er | | | | | | | | | | | | | | | |
| | 001-01-001 9 | | | | | perty Use | alt i | | | | R | | | | | | |
| | 001-01-002 • | | | | | perty Capa er visisble o | | ida | | | | | | | | | |
| | 001-01-003 • | | | | | dows or do | | esiur | | | R | | | | | | |
| | 001-01-004 9 | | | Solard Broke | | | UIS | | | | R | | | | | | |
| | 001-01-005 • | | | ☑ Broke ☑ Roof | | | | | | | R | | | | | | |
| | 001-01-006 • | | | Chim | - | | | | | | R | | | | | | |
| | 001-01-007 • | ۲ | | | nev dan | inde: | | | | | R | | | | | | |
| | 001-01-008 • | ۲ | | | | | | | | ОК | R | | | | | | |
| | 001-01-009 오 | ۲ | | | | | | | | | | | | | | | |
| | 001-01-010 • | ۲ | | 11 | 510 | | | | EDG | EWATER [| DR | | | | | | |
| | | | | | | | | | | | | | | | | | |
| | 0 s meta | | | | | | | | | | | | | | | | |
| | 0 s data | | | | | | | | | | | | | | | | |

Cleveland Neighborhoods by the Numbers

Below you will find comparative summaries of data collected in 2015 and 2018. This information provides a high-level overview of the changes experienced in many of Cleveland's east side neighborhoods.



1 10 10



| | 2015 | 2018 | | |
|---|------------------|------------------|--|--|
| % Occupied Structure (percentage of all structures) | 84% | 88% | | |
| % Vacant Structure (percentage of all structures) | 16% | 12% | | |
| | | | | |
| % of Structures ranked as A or B (noted to be in excellent or good condition) | 68% | 67% | | |
| % of Structures ranked as C (noted to be in fair condition) | 23% | 27% | | |
| % of Structures ranked as D or F (noted to be in a deteriorated or hazardous condition) | <mark>9</mark> % | <mark>6</mark> % | | |
| | | | | |
| % of Structures ranked as condemned A, B, or C and vacant D or F (noted as a likely candidate for demolition) | 9% | 7% | | |
| | | | | |
| % Vacant Land (percentage of all parcels designated as vacant lot, parking lot, or park) | 26% | 32% | | |





Thank You!

195

CALLS IN

Isaac Robb Vice President of Planning, Research, & Urban Projects

irobb@wrlandconservancy.org

www.wrlandconservancy.org @wrlandconservancy