

Proposal

To add a six (6) foot setback along Roanoke Avenue between State Road and West 30th.

<u>Purpose</u>

To permit appropriate infill housing development on Roanoke Avenue in the Old Brooklyn Neighborhood.

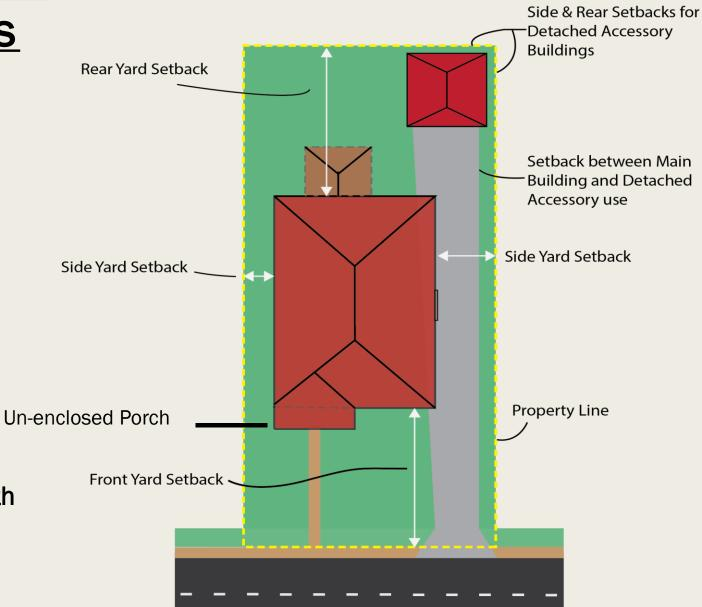


Residential Setbacks

Front Yard Req =

of Lot

15 % of Avg Depth



Front, Rear & Side
Yard Setbacks
Required for all
Main Buildings in
Residential
Districts

On Roanoke, the average required front yard setback is 14.25 feet



 ∞

Mapped Setbacks

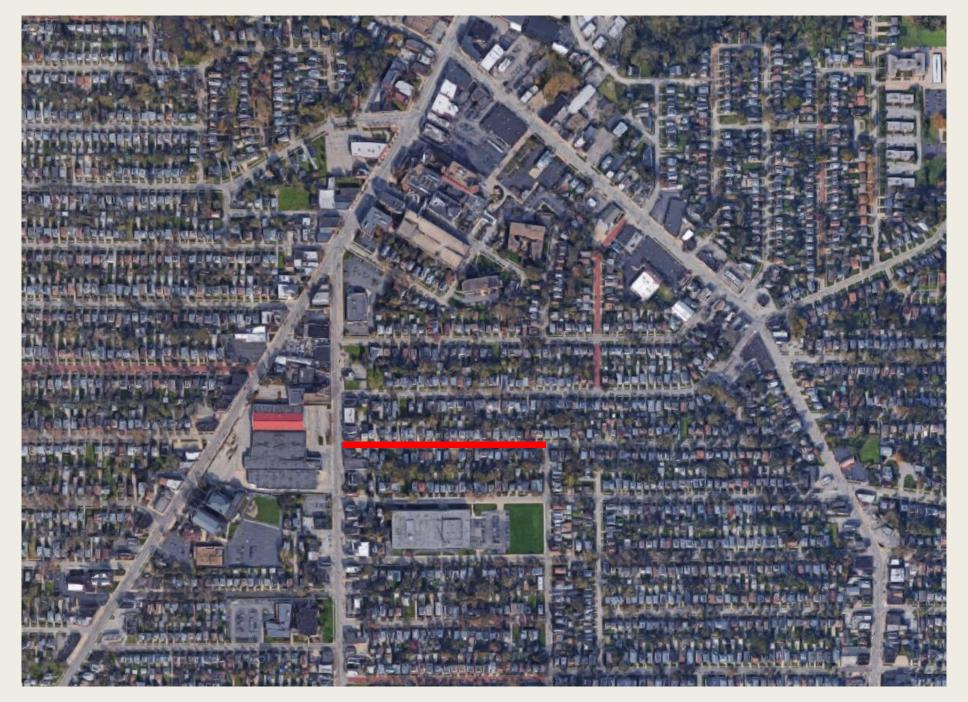
A required front yard space in which no structures may be located, except where specifically allowed by Cleveland Zoning Code

Indicated on
Building Zone Maps
of the City as from
either the property
line or the street
centerline

Take precedence over all other setback regulations

Can only be changed with legislation

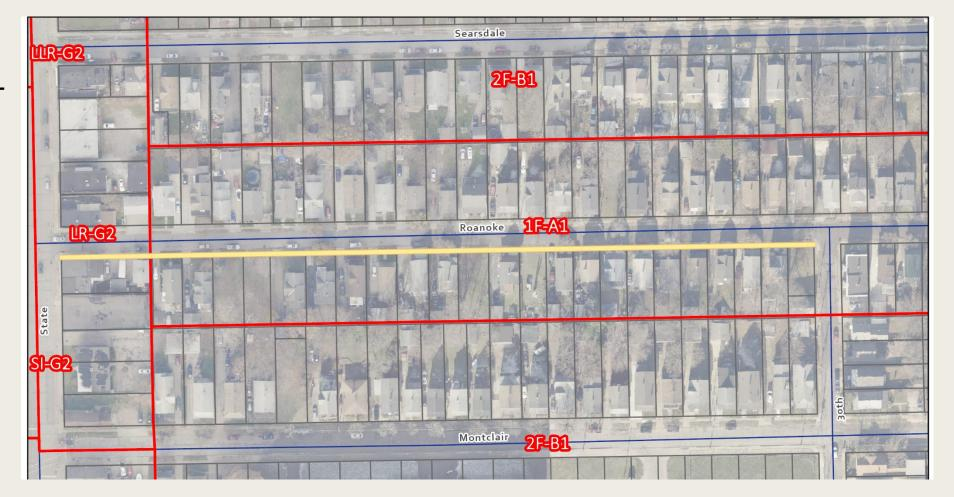






Mapped Setbacks

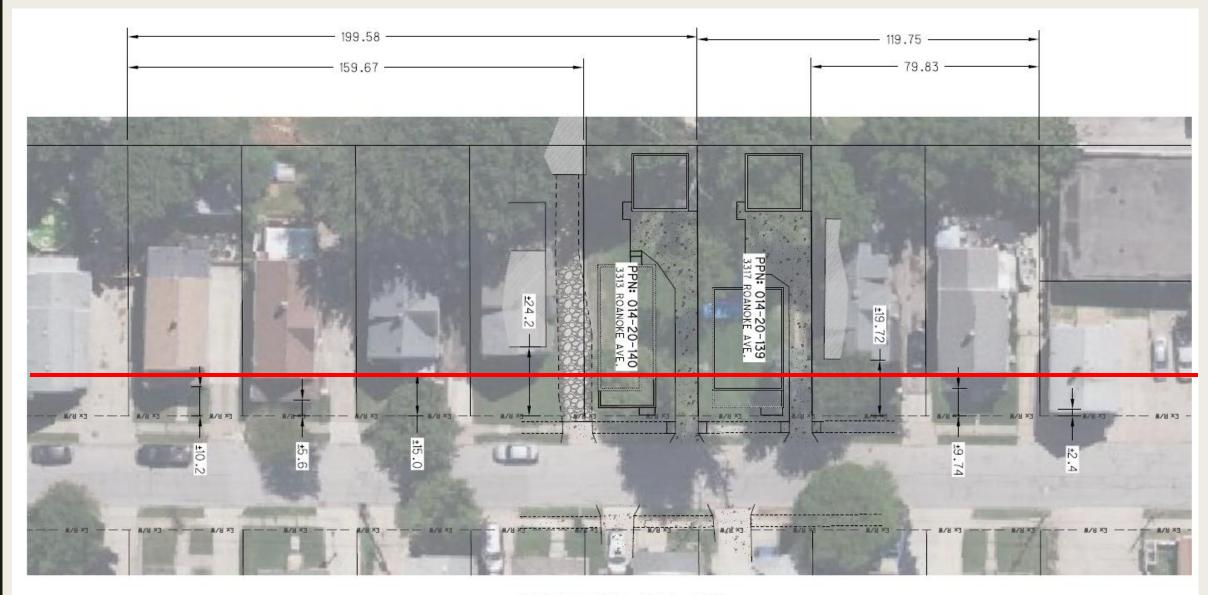
6' Mapped Setback











ROANOKE AVE (40')

