



Proposal

Changing the Use, Area and Height Districts of parcels of land bounded by Detroit Avenue, the Cuyahoga River, Carnegie Ave and W. 25th Street and adding the Urban Form Overlay. (Map Change 2622)

Purpose

- Facilitate the development of the new Irish Town Bend Park
 - Permit residential Uses by-right in the Flats
- Leverage public assets and investments to spur new private investment
- Ensure compatibility between new non-industrial and existing industrial uses
 - Ensure new developments are advancing the City's walkability goals



Canal Rd Center St Cuyahoga River Stores French St British St Merwin Ave Current Zoning **Proposed Zoning** Franklin Ave Open Space Recreation-B3 Semi Industry-K4 **Urban Form Overlay**

Proposed New Districts

Semi-Industry – K4 Open Space Recreation – B3

Proposed New Overlays

Urban Form Overly

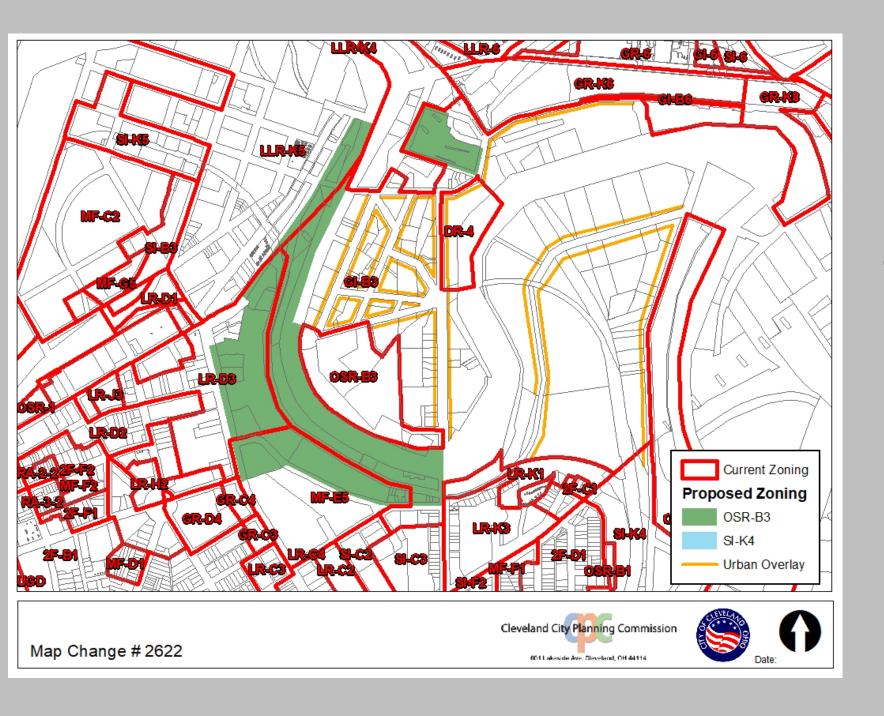


Map Change 2622

Changing the Use, Area and Height Districts of parcels of land bounded by Detroit Avenue, the Cuyahoga River, Carnegie Ave and W. 25th Street and adding the Urban Form Overlay.




Date: 11.18.2021



Changing to OSR-B3

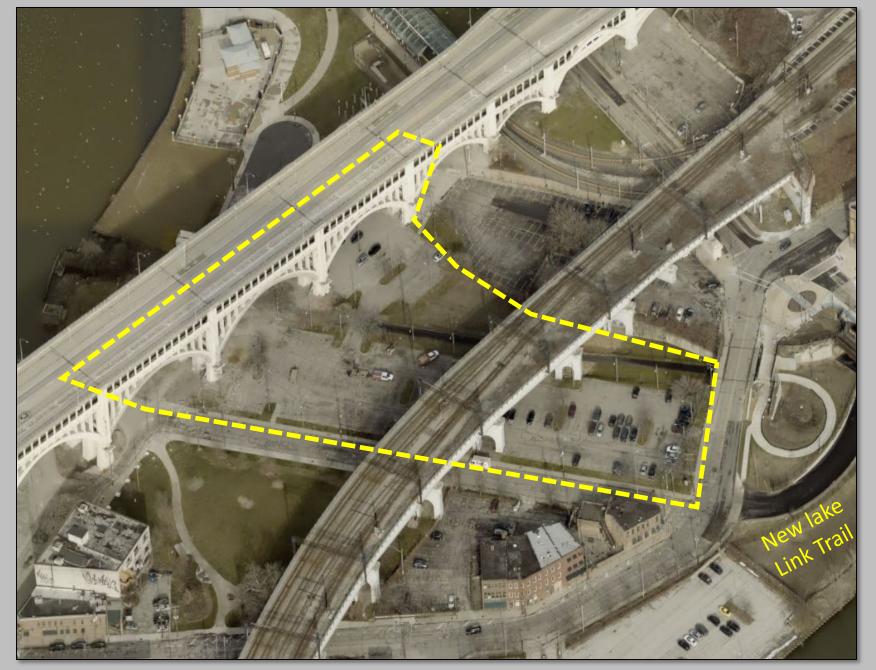
General Industry – B3 Limited Local Retail -K5 Local Retail – D3 Multi- Family – E5







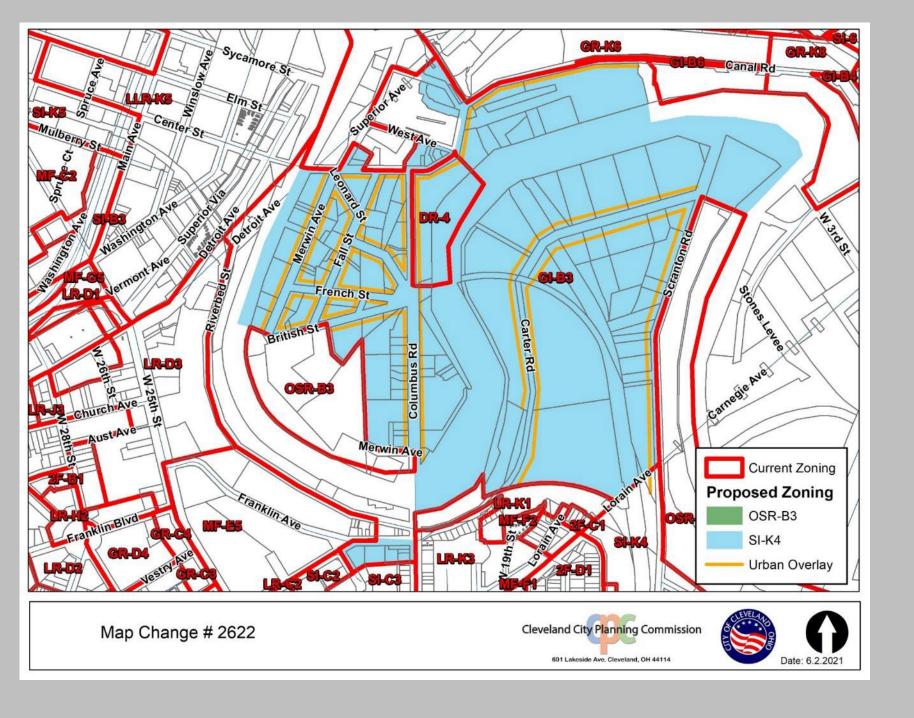




City owned parcel Future phase of Canal Basin Park







Changing to SI-K4

General Industry – B3 Downtown Residential - 4





Columbus Road Peninsula


















Carter Road











Scranton Road





<u>Urban Form</u> <u>Overlay</u>

Building Design:

improve walkable characteristics to promote safety by promoting interaction between interior/exterior space

Building Setbacks: Builds a street wall while still allowing room for façade articulation & patios

Goals

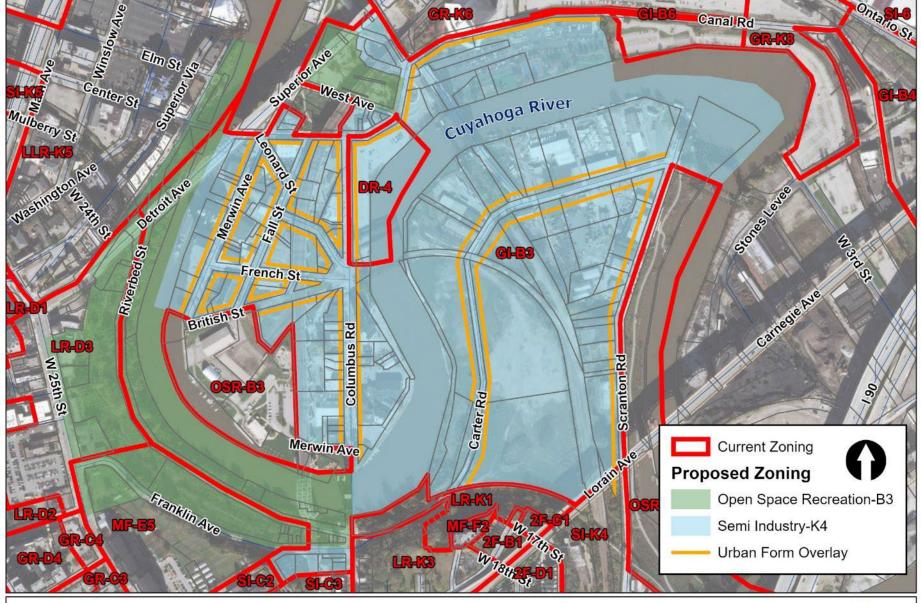
- Support walkable neighborhoods & mixed-use districts
- encourage alternative transit methods
- Establish strong urban form

Parking:

Encourages right amount in right place to support walkable neighborhoods (car + bike)









Date: 11.18.2021

Map Change 2622

Changing the Use, Area and Height Districts of parcels of land bounded by Detroit Avenue, the Cuyahoga River, Carnegie Ave and W. 25th Street and adding the Urban Form Overlay.



Purpose

- Facilitate the development of the new Irish Town Bend Park
- Permit residential Uses by-right in the Flats
- Leverage public assets and investments to spur new private investment
- Ensure compatibility
 between new non industrial and existing
 industrial uses
 - Ensure new developments are advancing the City's walkability goals