This file includes:

PETITION

# DOWNTOWN CLEVELAND IMPROVEMENT DISTRICT COMPREHENSIVE SERVICES PLAN (2026-2032)

## 2026-2032 SID ASSESSMENT ESTIMATES

AMENDED ARTICLES OF INCORPORATION

PETITION

## PETITION

## TO APPROVE THE ADJUSTMENT OF THE DOWNTOWN CLEVELAND IMPROVEMENT DISTRICT AND TO APPROVE THE COMPREHENSIVE SERVICES PLAN OF THE DISTRICT

City of Cleveland, Ohio , 2024

To the Mayor and the Council of the City of Cleveland, Ohio:

The undersigned hereby petition the City of Cleveland (the "City") to approve the expansion of the Downtown Cleveland Improvement District (the "District") as a special improvement district under Ohio Revised Code ("Revised Code") Chapter 1710, containing the boundaries described in the map included in the proposed Amended Articles of Incorporation further referenced below and attached hereto as **EXHIBIT B**, for the purpose of developing and implementing plans for public improvements and public services that benefit the District.

We are the owners of 60% or more of the front footage of property within the District that abuts upon any street, alley, public road, place, boulevard, parkway, park entrance, easement, or other existing public improvement, excluding, as required by law, the Excluded Parcels (as defined herein). For the purposes hereof, the term "Excluded Parcels" includes (a) any properties owned by the federal and state governments, and (b) any properties owned by a church or by city or county governments, unless the church or city or county specifically requested in writing that its designated property be included in the District.

A list of all the properties included in the proposed, adjusted Downtown Cleveland Improvement District (as identified by permanent parcel numbers shown on the records in the Cuyahoga County Fiscal Officer's office) is set forth on the attached **EXHIBIT C**. The parcels described on **EXHIBIT C** are herein referred to as the "Included Parcels".

The District is to continue to be governed by the Downtown Cleveland Improvement Corporation ("**DCIC**"), an Ohio nonprofit corporation formed pursuant to Chapters 1702 and 1710 of the Ohio Revised Code. The proposed Amended Articles of Incorporation of DCIC, which amend the current Articles of Incorporation to include the adjusted territory, are attached hereto as **EXHIBIT B**. We petition the Council of the City to approve the Amended Articles of Incorporation of DCIC.

We hereby approve the Comprehensive Services Plan of the District in the form attached as  $\underline{EXHIBIT A}$  (the "District Plan"). DCIC is to provide, or contract for the provision of, the

services described in the District Plan. The City is to levy special assessments upon the Included Parcels to pay for the costs of the services described in the District Plan.

We petition the Council of the City to approve the District Plan. We request that our properties be assessed under the District Plan in proportion to the benefits. We agree that the determination of the benefits shall be in accordance with the formula outlined in the District Plan. We request that the assessments be payable in 7 annual installments, payable in advance of the services to be provided by the Plan. A schedule of those estimated assessments is shown on **EXHIBIT C**. We acknowledge that the actual final assessments may include an additional amount for the costs expended by the City in levying and collecting the assessments. We further acknowledge that the actual final assessments will be calculated and determined following the City's review and verification of property information and may include other adjustments that may result from the City's assessment equalization processes and related matters.

We further acknowledge and agree that, in consideration of the services of the District Plan, (i) the assessment of our properties does not exceed the benefit to be received from the District Plan by each of the Included Parcels, (ii) no other property other than the Included Parcels will receive special benefits from the District Plan for which any such property should be assessed, (iii) the undersigned will pay promptly all special assessments levied against the properties, respectively, pursuant to this petition as they become due, and (iv) the determination by the Council of the special assessment against the Included Parcels in accordance with this Petition will be final, conclusive and binding upon the undersigned, its successors, assigns and any grantees of the Included Parcels or any portion thereof.

The undersigned hereby (A) consent to the foregoing and request that, subject to the terms hereof, these special assessments be levied and collected without limitation as to the value of the property assessed, (B) consent to our respective properties being included in more than one special improvement district, if applicable, and (C) waive all the following relating to the District Plan and the special assessments described herein:

- (1) any and all rights, benefits and privileges specified by Ohio Revised Code Sections 727.03 and 727.06 that may be deemed applicable to the District Plan and thereby restrict these special assessments to 33-1/3% of the actual improved value of the properties as enhanced by the District Plan;
- (2) any and all resolutions, ordinances and notices required for the District Plan, including the notice of the adoption of the resolution of necessity and the filing of estimated special assessments, the equalization of the estimated special assessments, any increase in the cost of labor and materials over the estimated cost, and the passage of the assessing ordinance, including but not limited to notices authorized and required by Ohio Revised Code Sections 727.13, 727.16, 727.17, 727.24 and 727.26; and
- (3) any and all irregularities and defects in the proceedings.

The undersigned property owners further request that all legislation, to the extent required to be enacted pursuant to Chapter 727 of the Ohio Revised Code to permit the District Plan to commence immediately, be enacted at one Council meeting, and hereby consent to the enactment of such legislation at one meeting.

Each of the undersigned who has executed this Petition on behalf of an entity represents and warrants that he/she has the full power and authority to sign on behalf of such entity and that such execution is binding and effective upon such entity.

## Owner of Record:

Name: \_\_\_\_\_

Type of Entity (if not a natural person):

State of Incorporation/Organization (if applicable):

## Name, Title and Signature of Authorized Representative of Owner

Signature:

Name: \_\_\_\_\_

Title (if applicable):

## **Property Identification:**

Address:

Cuyahoga County Permanent Parcel No.:

Please refer to the enclosed instructions for signing this Petition.

## AFFIDAVIT

My legal name is \_\_\_\_\_\_ ("Affiant").

Being duly sworn, I hereby swear under oath that:

1. I am the \_\_\_\_\_\_(insert title of authorized representative) of \_\_\_\_\_\_(insert owner/entity's name) (the "Organization"), and I am duly authorized to execute the foregoing Petition on behalf of the Organization.

2. The Organization is the current owner of all of the parcels listed in the foregoing Petition regardless of any deviations or variations in the name of the titled owner listed on the land records of the County of Cuyahoga, and I am therefore authorized to execute the Petition with respect to each parcel listed in the forgoing Petition.

Under penalty of perjury, I hereby declare and affirm that the above-mentioned statements are, to the best of my knowledge, true and correct.

FURTHER, AFFIANT SAYETH NAUGHT

Affiant's Signature:	Date:	
0		

STATE OF OHIO ) ) SS: COUNTY OF CUYAHOGA )

SWORN TO before me and subscribed in my presence, this \_\_\_\_\_ day of \_\_\_\_\_, 2024.

Notary Public

My commission expires: \_\_\_\_\_

## **INSTRUCTIONS FOR EXECUTION OF PETITION**

It is very important that this document be executed correctly. Please read these instructions carefully.

The name of the owner must be correct. Please double-check and correct.

Certain information would allow us to better serve you and get the information correct the first time. Please note any requests for information below. If there would be no inconvenience in providing the information, it would be very much appreciated.

## 1. <u>CORPORATION:</u>

- a. Please indicate the exact name of the corporation, and indicate the state of incorporation.
- b. <u>Note</u>: Only an authorized officer of the corporation can execute this Petition. Below the name of the person who executes the document for the corporation, please state his/her title; i.e. whether the person is President, Vice President, Treasurer or Secretary, etc. of the corporation.

## 2. <u>GENERAL PARTNERSHIP</u>:

- a. Please indicate the exact name of the partnership, and indicate the state of organization.
- b. <u>Note</u>: Only a partner of the general partnership can execute this Petition. Below the name of the person who executes the document for the partnership, please state his/her title as Partner.

## 3. <u>LIMITED PARTNERSHIP</u>:

- a. Please indicate the exact name of the partnership, and indicate the state of organization.
- c. <u>Note</u>: Only a general partner, or an authorized officer of a general partner, can execute this Petition. Below the name of the person who executes the document for the limited partnership, please state his/her title.

## 4. <u>LIMITED LIABILITY COMPANY</u>:

- a. Please indicate the exact name of the limited liability company, and indicate the state of organization.
- d. <u>Note</u>: Only a Managing Member, or an authorized officer of a Managing Member, or an authorized Manager, can execute this Petition. Below the name of the person who executes the document for the limited liability company, please state his/her title.

## 5. <u>TRUST</u>:

- a. Please indicate the full name of the Trust, and indicate the date of the Trust Agreement.
- b. <u>Note</u>: Only a Trustee of the Trust can execute this Petition. Next to the name of the person who executes the document for the Trust, please state his/her title as Trustee.

# DOWNTOWN CLEVELAND IMPROVEMENT DISTRICT COMPREHENSIVE SERVICES PLAN (2026-2032)

# Downtown Cleveland Improvement District Comprehensive Services Plan 2026-2032

Downtown Cleveland Improvement District

Exhibit A

# **Downtown Cleveland Improvement District Background**

Property owners formed the Downtown Cleveland Improvement District (DCID; "the District") in 2005 to enhance the safety, vibrancy, and attractiveness of the downtown neighborhood.

The District is governed by the board of directors of the Downtown Cleveland Improvement Corporation (DCIC). DCIC is the property owner engagement arm of Downtown Cleveland, Inc., which brings together property owners, businesses, residents, and civic partners to champion downtown.

Ohio law requires that the DCIC board be comprised of property owners within the District. In addition, the Mayor and the City Council President have statutorily required appointees. Through DCIC, property owners decide how DCID assessments are budgeted. DCIC Board Officers also determine the Comprehensive Services Plan. This document defines the services and terms that DCIC proposes for reauthorizing the district.

DCIC's flagship service is Clean & Safe. Over the last three years, DCIC has invested in re-energizing the Clean & Safe program to ensure more responsive, higher quality services. These investments include:

- Upgrading Safety Ambassadors to emphasize conflict de-escalation, as a new national best practice
- Increasing Ambassador wages
- Investing in equipment to provide more efficient cleaning and beautification services
- Implementing quality assurance management and protocols
- Auditing and reforming our dispatch systems to improve responsiveness
- Launching a Court Watch program to ensure effective communication between courts, prosecutors, and victims
- Reporting public infrastructure issues to the City of Cleveland for remediation

These Clean & Safe services are funded through an annual assessment that real property owners petition the City of Cleveland to levy.

# **Downtown Cleveland Improvement District Background**

The current term of the Downtown Cleveland Improvement District expires at the end of 2025. To renew the district for another term, we must collect signed petitions representing 60 percent of the linear front footage in the district. The key elements of this Comprehensive Services Plan are:

- Prioritizing cleanliness and safety services
- Reducing the district's size to provide more efficient services
- Connecting DCIC members to the City of Cleveland's security camera sharing system
- Aligning the term to coincide with Cuyahoga County's sexennial appraisals
- Maintaining the same formula for calculating assessments that has been used since 2005
- Raising \$5,800,000 district-wide in 2026 to account for increased demand for services and the rising costs of the Clean & Safe program ( (the City of Cleveland and Cuyahoga County opting properties into the Distsrict is projected to account for the revenue increase)
- Limiting annual increases to 2.35 percent



# **Action Requested**

Please review the Comprehensive Services Plan and the additional materials in your packet. Then, please sign your petition and follow the instructions listed on the petition to mail it to Downtown Cleveland, Inc. at the following address:

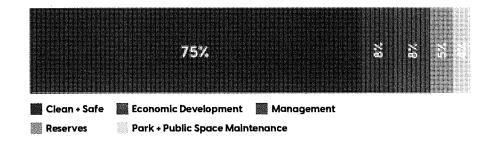
## 668 Euclid Avenue, Suite #101, Cleveland OH 44114

If you have any questions or would like to discuss the DCID, please contact Special Improvement District Senior Manager Mark Pugacz at mpugacz@downtowncleveland.com.

1

# **Use and Leveraging of DCID Assessments**

DCID assessments are incorporated as part of the Cuyahoga County property tax bill. During the upcoming term of the DCID (2026-2032), the assessment will generate \$5,800,000. An example of how the 2026 budget may be allocated is to the right.



# Leveraging District Assessments to Attract Additional Funding

DCIC funds the entirety of the Clean & Safe Program. In recent years, DCIC has budgeted over 75 percent of district revenue for Clean & Safe. While DCIC provides some support to economic development and placemaking services, Downtown Cleveland, Inc. raises \$0.95 for every \$1.00 that property owners contribute. These funds are raised from corporations, foundations, individuals, and government. Downtown Cleveland, Inc. uses these funds to create a physical and business environment that enables investment through safety, placemaking, and development initiatives.

Below are examples of funds Downtown Cleveland has raised and/or stewarded for public realm improvements.

# Leveraging assessment revenue to fund our work to influence the downtown market



Project	Amount
Old River Rd. Development	\$3,500,000
Flats East Bank Improvements, including a new riverfront performance stage	\$2,000,000
Public Square improvements, including play features and a new kiosk	\$850,000
Lighthouse Park and Superior Hill Park Construction	\$500,000
New Tree Plantings Across the District	\$97,000

# **Programs and Services**

## Clean + Safe

Clean and Safe is funded entirely by Downtown Cleveland Improvement District assessments, accounting for 75% of a typical budget.

## **Program Overview**

Clean and Safe Ambassadors provide a visible uniformed presence working seven days a week, year-round, to create a clean, safe, and welcoming environment for all.

## Clean & Safe services include:

- Employing Safety Ambassadors trained in conflict de-escalation to patrol the district
- Conducting outreach to connect individuals in need with shelter and services
- Connecting private security cameras to the City of Cleveland's shared camera system
- Conducting Court Watch to track notable offenders' court cases and advocate on behalf of downtown
- Removing graffiti tags, trash, and litter
- Cleaning up human and pet waste on sidewalks
- Recording and reporting public realm deficiencies to Downtown Cleveland, Inc. and City of Cleveland
- Maintaining public realm improvements

## **Economic Development**

Our economic development work is primarily funded through earned income and philanthropic, corporate, and government support. Our sample 2026 budget projects that 8% of assessment revenue will support our economic development programs.

## **Program Overview**

#### The Economic Development services that DCIC will partially fund include:

- Retail Corridor Development
- Market Research
- Office Building Outreach
- Business Technical Assistance
- Public Realm Improvements
- Marketing and Communications

Continued on next page

## **Public Space Management + Activation**

The City of Cleveland has transferred responsibility for managing, programming, and marketing Public Square to Downtown Cleveland, DCIC's umbrella organization. A clean, safe, and vibrant Public Square is essential to downtown's economy and investment-readiness. Downtown Cleveland's management of Public Square will bring greater operational efficiency and align it with the organization's overall leadership of downtown.

## **Program Overview**

People feel and are safer when there is ample foot traffic and an active environment. Since the last DCID reauthorization, DCIC's support has helped leverage the resources necessary to substantially increase the amount and quality of regular programming and activation in the District.

## Typical public space maintenance and activation services include:

- Food Truck Events
- Live Music
- Festivals and Holiday Celebrations
- Recreational Opportunities
- Outdoor Markets
- Maintaining public realm improvements

# 2026-2032 Downtown Cleveland Improvement District Term

Each year of the term will bring a 2.35% annual inflation adjustment. Budgeting will be led by the Downtown Cleveland Improvement Corporation board directors, all of whom are assessment-paying property owners. Board meetings are open to the public.

## **Assessment Methodology**

**The method for calculating property assessments will remain unchanged from that of the current term.** It is based on two factors: (1) linear front serviceable footage, and (2) certified value\*. The formula is based on a budget derived from 25 percent of the serviceable linear front footage and 75 percent of the certified value of the parcels in aggregate within the service geography.

Certified Value is the total value within the DCID as determined by the Cuyahoga County Fiscal Officer as of December 8, 2023 for valuation purposes. The Certified Value is a fixed number and is not subject to fluctuation due to any subsequent revisions to the value of property. These values will be used for Years (2026 through 2032). A copy of the Certified Value of each parcel is on file and available for review in the offices of Downtown Cleveland, Inc.

Similarly, how assessments are spent is also a calculation of linear front serviceable footage and assessed value. The costs of DCID services are determined as follows:

## Enhanced Maintenance Services (ie, Cleanliness, beautification, maintenance)

Focus on sidewalks throughout the district and provide direct benefit to the frontage of commercial properties. As such, costs for these services are calculated based on linear front footage. Enhanced maintenance costs account for 25% of the total assessment budget.

(25% of Total Assessment Budget)/(Total District Sidewalk Lot Frontage) = \$10.81 per linear foot of sidewalk lot frontage

## **Public Safety and Economic Development Services**

Benefits all properties and their users, including residents, employees, and visitors. As such, costs for these services are calculated based on certified value. Public safety and economic development costs account for 75% of the total assessment budget.

## (75% of Total Assessment Budget)/(Total Certified Value of Properties) = 0.125% of assessed market value

## **Total Per Property Assessment Calculation**

To calculate assessments for individual properties, the preceding variables will be combined in the following formula:

## (\$10.81 x linear feet of sidewalk frontage) + (0.00125 x Certified Value)

## Value Cap

A value cap is applied to individual properties that comprise more than \$50 million in Certified Value and to any spatially contiguous properties under Single Ownership\*, including vertically contiguous parcels such as air rights. The value cap is in recognition that benefits from SID programs will be diluted for properties with an extraordinary concentration of value. For properties more than \$50 million in Certified Value, the full SID assessment rate on Certified Value will apply to the first \$50 million in Certified Value and the SID assessment rate will be reduced by 50% for all Certified Value more than \$50 million but less than \$100 million. No assessment on Certified Value will apply to any value of an individual property more than \$100 million. The owners of such properties already will be making very significant contributions to the SID. This cap shall not apply to the lot frontage portion of the assessment. The assessment formula for individual properties, incorporating the value cap, will be:

## (\$10.81 x linear feet of sidewalk frontage)

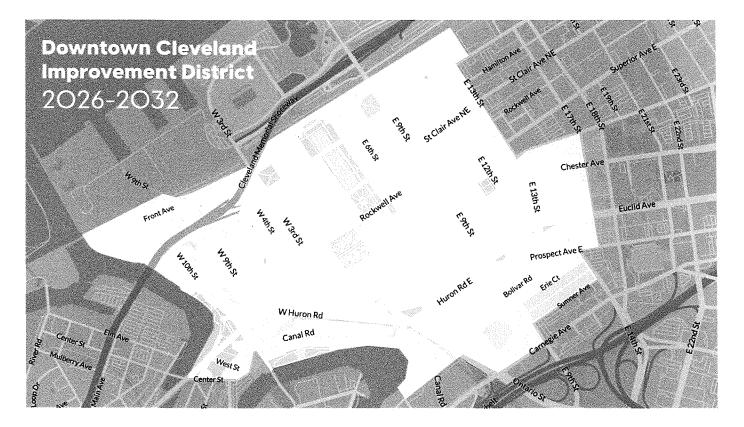
## 1.0 (0.00125 x first \$50 million of Certified Value) + 0.5(0.00125 x Certified Value in excess of \$50 million but less than \$100 million) + 0.0(0.00125 x Certified Value in excess of \$100 million)

\*"Single Ownership" shall mean: (1) ownership by a single entity; or (2) ownership by a single entity and one or more of the following: (a) any whollyowned subsidiary of that single entity; (b) any partnership of which that single entity is a general partner; (c) any limited liability company the sole member of which is that single entity

	Estimated Rate per percent of Certified Value	Estimated Rate of Assessment per linear foot of lot frontage
Year 1	0.12500 %	\$10.81
Year 2	0.12794%	\$11.06404
Year 3	0.13094 %	\$11.32404
Year 4	0.13402 %	\$11.59015
Year 5	0.13717 %	\$11.86252
Year 6	0.14039%	\$12.14129
Year 7	0.14369%	\$12.42661

**Downtown Cleveland Improvement District** 

## **Map + Boundaries**



## **Boundary Changes**

- If the District boundaries expand beyond the proposed boundaries, the total annual Assessment shall increase to an
  amount equal to the then-current total annual Assessment plus Assessments generated by additional parcels. Additional
  Assessments shall be calculated using the formula above.
- If the District boundaries contract from these proposed boundaries, the total annual Assessment shall decrease to an amount equal to the then-current total annual Assessment less the amount of Assessments that would have generated by properties excluded by the new boundaries using the formula above.

## Governance

Downtown Cleveland Improvement Corporation (a non-profit organization) will continue to oversee the activities of the Downtown Cleveland Improvement District. Formed in 2005, DCIC has a 27-member board of directors composed of property owners that represent all geographic areas within the DCID. Board directors serve 3-year staggered terms, and an annual election is held to fill board vacancies. Specific duties and responsibilities for the DCIC board of directors include:

- Setting the annual budget and work programs
- Developing policies and procedures related to implementing the work program
- Recommending future plans for services or improvements
- Scheduling and conducting an annual meeting
- Developing a strategic plan for the continuing operation of the DCID

## **Exempt Properties**

While federal, state, city, and county government-owned properties are exempt from special improvement districts, the DCIC board of directors will encourage these owners to opt-in to the District as voting, rate paying members. It is assumed payments from these statutorily exempt properties would be added to the overall estimated budget and would not impact the estimated assessments.

## Safeguards

The DCID will continue to have control or "safeguards" that maximize cost certainty and accountability to property owners, including:

- Ongoing Property Database Update: Each year the DCID property database will be updated.
- Annual Report: The DCID will provide an annual report to all property owners at its annual membership meeting. The
  report will summarize the progress made on each element of the DCID plan.
- **Plan Term:** The Plan is proposed to expire in 2032. At the expiration of its term, continuation of district operations will require the creation of a new business plan and a petition by property owners representing 60% of the front footage.
- **Protocol Agreements:** The DCID will renew the protocol and contractual agreement with the City of Cleveland that document existing levels of City services being provided in the DCID and will monitor those service levels on an on-going basis to ensure the service level remains constant.

# **Thank You for Supporting Downtown Cleveland**

Over the last 18 years, Downtown Cleveland has experienced tremendous growth supported by the Downtown Cleveland Improvement Corporation. Thanks to our strong track record of success, the DCIC has received widespread support. Thank you for contributing to a brighter future in downtown Cleveland.

## **Next Steps**

To ensure a smooth DCID renewal process, at your earliest convenience, please:

- Review the other materials in your packet
- Sign your petition and follow the mailing instructions
- Get in touch with Special Improvement District Senior Manager Mark Pugacz at mpugacz@downtowncleveland.com if you have any questions.



# AMENDED ARTICLES OF INCORPORATION

## AMENDED ARTICLES OF INCORPORATION

## OF

## DOWNTOWN CLEVELAND IMPROVEMENT CORPORATION

Downtown Cleveland Improvements Corporation was incorporated under Articles of Incorporation recorded on October 11, 2005, with the Secretary of State of Ohio (Charter No. 1574805) as a nonprofit corporation in accordance with Chapter 1702 and Chapter 1710 of the Ohio Revised Code ("ORC"). By approval of the affirmative vote of a majority of the total votes eligible to be cast by the Members in attendance at a meeting held on \_\_\_\_July 24th\_, 2024, and by a resolution of the City of Cleveland duly adopted at a meeting held on \_\_\_\_\_, 2024, the Articles of Incorporation, were amended, and as so amended, are restated in entirety as follows:

## ARTICLE ONE

#### NAME OF CORPORATION

The name of this corporation is the Downtown Cleveland Improvement Corporation ("the Corporation").

## **ARTICLE TWO**

## LOCATION OF PRINCIPAL OFFICE

The place where its principal office will be located is the City of Cleveland ("City"), Cuyahoga County, Ohio.

## **ARTICLE THREE**

### NAME OF SPECIAL IMPROVEMENT DISTRICT

The name of the special improvement district formed by the Corporation under ORC Chapter 1710 shall be the Downtown Cleveland Improvement District.

## **ARTICLE FOUR**

## **PURPOSES**

The Corporation is organized and shall at all times be a nonprofit corporation and operated for any lawful purposes, including the following:

(a) To govern the Downtown Cleveland Improvement District as a special improvement district created pursuant to ORC Chapter 1710.

(b) To encourage and participate in projects and programs that will maintain, improve and build the District as a viable business, commercial, residential, cultural and entertainment area and thereby contribute to the development of the City, County and State.

(c) To undertake, in cooperation with the City and others, the acquisition, construction and installation of public improvements and the delivery of public services, including without limitation public improvements and public services that will be funded from special assessments levied on the properties in the District.

(d) To encourage and participate in programs to preserve the aesthetic, architectural, and historic character of the District.

(e) To engage in any lawful act or activity for which corporations may be formed under ORC Chapter 1702 and amendments thereto, as may be deemed appropriate by the Trustees of the Corporation, and to exercise any powers or rights now or hereafter conferred on nonprofit

- 2 -

corporations under the laws of the State of Ohio which are in furtherance of any of the purposes for which the Corporation is formed and which do not conflict with the provisions of ORC Chapter 1710.

### **ARTICLE FIVE**

## **REASONS FOR CREATING DISTRICT**

The Downtown Cleveland Improvement District is being created by property owners in the District in an effort to strengthen the economic vitality, livability and commerce of the District. The District is intended to facilitate programs, services and improvements that will enhance public safety services, enhance maintenance services, decrease vacancies, and attract jobs, businesses and investment to Downtown Cleveland, which will, in turn, be conducive to the public health, safety, peace, convenience and welfare of the District.

## ARTICLE SIX

### **MEMBERS**

Each owner of real property within the District, other than the State of Ohio and the United States of America, will be a member of the District ("Members"), subject however to the requirement in ORC Chapter 1710.01 that any county, municipal corporation or church owning property in the District must request in writing that its property be included in the District. Members shall have such voting rights as are described in the Code of Regulations of the Corporation.

## **ARTICLE SEVEN**

## **TERRITORY OF THE DISTRICT**

The Territory of the District shall be the geographic area shown on the map attached as <u>Exhibit A</u>. That consists of that portion of the City of Cleveland, Ohio, which is bounded on the North by the Conrail lines; then South along the Cuyahoga River to Center Street; Center Street to intersection of Robert Lockwood Dr and Columbus Road, south to the Cuyahoga River. From East side of the Cuyahoga River continuing South to West 3<sup>rd</sup> Street. West 3<sup>rd</sup> street south to Eagle and then Eagle Avenue to Ontario Street; Carnegie Avenue from Ontario to East 9<sup>th</sup> then North to Sumner Avenue, East to East 14<sup>th</sup> Street, North to Prospect Avenue Eastward to East 17<sup>th</sup> Street and then North to Payne Avenue. From the intersection of E 17<sup>th</sup> and Payne westward to East 13<sup>th</sup> Street. North on East 13<sup>th</sup> Street to Lakeside Avenue. From Lakeside Eastward to include 1333 Lakeside Ave and then North to Railroad tracks and then westward back to Cuyahoga River. The proposed boundary description is subject to adjustment and will be finalized and determined following the completion of the petition process and the City's review and verification of property information and may include other adjustments that may result from the City's assessment equalization processes and related matters.

## **ARTICLE EIGHT**

### **DIRECTORS**

The Board of Directors of the Corporation shall be determined in accordance with the Code of Regulations and shall consist of not less than five individuals, one of whom shall be appointed by Council of the City of Cleveland and one of whom shall be the Mayor of the City, or alternatively if so designated by the Mayor to serve in her stead, an employee of the City involved with its planning or economic development functions who shall serve at the pleasure of the Mayor, and the remainder of whom shall be Members elected by the Members, or in the case of Members that are not natural persons, designees of such Members elected by the Members.

## **ARTICLE NINE**

#### **AMENDMENTS**

These Articles may be amended as follows: (A) only by the affirmative vote of a majority of the total votes eligible to be cast by the Members in attendance at a meeting, approving such amendments or amended articles; (B) after receipt of approval of such amendment or amended articles by resolution of the Council of the City; and (C) upon filing of such amendment or amended articles and a certified copy of such resolution with the Ohio Secretary of State.

#### ARTICLE TEN

### CERTAIN RESTRICTIONS ON ACTIVITIES

No part of the net earnings of the Corporation shall inure to the benefit of, or be distributable to its Members, Directors, officers, or other private persons, except that the Corporation shall be authorized and empowered to pay reasonable compensation or consideration for services rendered and goods acquired and to make payments and distributions in furtherance of the purposes set forth in Article Four hereof. No substantial part of the activities of the Corporation shall be the carrying on of propaganda, or otherwise attempting to influence legislation, and the Corporation shall not participate in, or intervene in (including the publishing or distribution of statements), any political campaign on behalf of or in opposition to any candidate for public office.

## **ARTICLE ELEVEN**

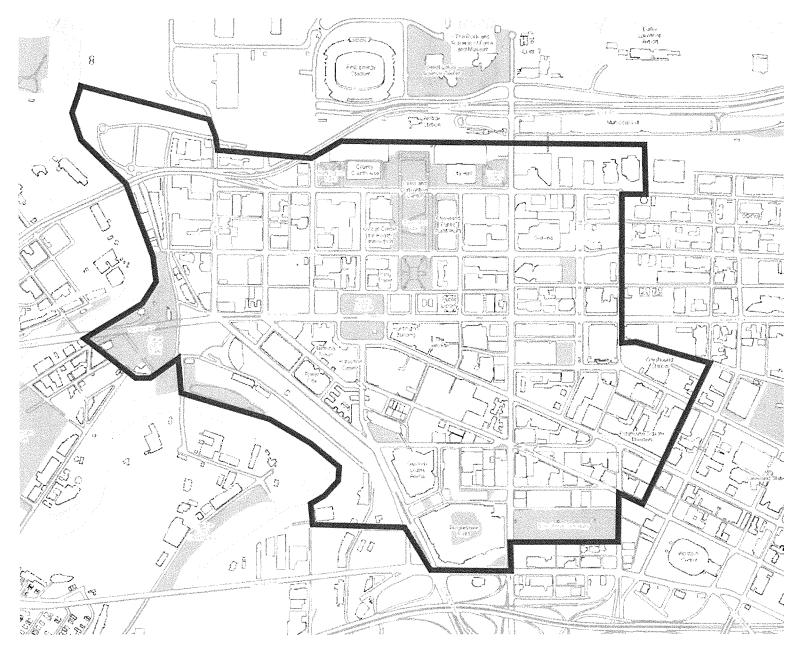
#### **DISSOLUTION**

Upon the dissolution of the Corporation, all assets remaining after paying or making provision for the payment of all the liabilities of the Corporation shall be distributed exclusively for one or more purposes of this Corporation or shall be distributed to the federal government, or to the State or local government, for a public purpose. Any such assets not so disposed of shall be disposed of by the Court of Common Pleas of Cuyahoga County exclusively for such purposes or to such organization or organizations as said Court shall determine, which are organized and operated exclusively for such purposes. Upon dissolution of the District, any assets of the District, after payment of all obligations of the District, shall be deposited in a special account in the treasury of the City of Cleveland to be used for the benefit of the territory that made up the District, if and to the extent required by ORC Chapter 1710.

## EXHIBIT A

## (To Amended Articles of incorporation)

## PROPOSED DOWNTOWN CLEVELAND SPECIAL IMPROVEMENT DISTRICT MAP



# 2026-2032 SID ASSESSMENT ESTIMATES

#### 2026-2032 SID assessment estimates based upon certified 2023 property data of 12/8/2023

#### Frontage subject to verification by the City of Cleveland Department of Engineering

The estimated assessments are subject to adjustment, and actual final assessments will be calculated and determined following the City's review and

verification of property information and may include other adjustments that may result from the City's assessment equalization processes and related matters.

verification o	f property information and may include other adjustments t															
PARCEL_ID			PA			PAR			ValASSMNT	2026	2027	2028	2029	2030	2031	2032
10101013	872.38 FLATS EAST NORTHEAST SURFACE PAR		<b> </b>		AVE	ļ	2500600	9430.43	3125.75	12556.18	12851.25	13153.25	13462.35	13778.72	14102.52	14433.93
10101015	458.94 FLATS EAST PHASE 2 LLC		<b> </b>		AVE	ļ	4945700	4961.14	6182.13	11143.27	11405,13	11673.15	11947.47	12228.24	12515.60	12809.72
10102007	145.55 C & K PROPERTIES INC	1151	W		ST		1440200	1573.40	1800.25	3373.65	3452,93	3534.07	3617.12	3702.12	3789.12	3878.17
10102008	239.1 CLEVELAND CITY OF	1085	W		ST		16435400	2584.67	20544.25	23128.92	23672.45	24228.75	24798.13	25380.88	25977.34	26587.80
10102011	1157.63 CUYAHOGA COUNTY BD OF COMM	1	<b> </b>	LAKESIDE			20225600	12513.98	25282.00	37795.98	38684.19	39593.26	40523.71	41476.01	42450.70	43448.29
10103005	1091.78 CLEVELAND CITY OF-CITY HALL	601	ļ	LAKESIDE		ļ	26910300	11802.14	33637.88	45440.02	46507.86	47600.79	48719.41	49864.32	51036.13	52235.48
10103008	207 CLEVELAND CITY OF	1100	E	· • · · · · · · · · · · · · · · · · · ·	ST	ļ	27656500	2237.67	34570.63	36808.30	37673.29	38558.61	39464.74	40392.16	41341.38	42312.90
10103026	492.5 THE COUNTY OF CUYAHOGA, OHIO	0	ļ	LAKESIDE			16332700	5323.93	20415.88	25739.80	26344.69	26963.79	27597.43	28245,97	28909.75	29589.13
10104004	399.47 1300 EAST NINTH STREET CLEVELAND, L		E		ST		39453600	4318.27	49317.00	53635.27	54895.70	56185.75	57506.11	58857,51	60240.66	61656.31
10104008	100 1300 EAST NINTH STREET CLEVELAND, L		ļ		AVE	L	1199500	1081.00	1499.38	2580.38	2641.01	2703.08	2766.60	2831.62	2898.16	2966.26
10104009	372.25 MADISON 777 SAINT CLAIR LLC	00777	L		AVE	ļ	33136500	4024.02	41420.63	45444.65	46512.60	47605.64	48724.38	49869.40	51041.33	52240.80
10104012	1659.41 THE COUNTY OF CUYAHOGA, OHIO	1		ST CLAIR			425000000	17938.22	93750.00	111688.22	114312.90	116999.25	119748.73	122562.83	125443.05	128390.96
10104023	126.8 1300 EAST NINTH STREET CLEVELAND, L		Ε		ST		7156300	1370.71	8945.38	10316.08	10558.51	10806.64	11060.59	11320.52	11586.55	11858.83
10104028	1654.69 CLEVELAND CITY OF MALL	1220	E		ST		37452100	17887.20	46815.13	64702.32	66222.83	67779.06	69371.87	71002.11	72670.66	74378.42
10105003		01380	Ε	-	ST		13914500	8431.80	17393.13	25824.93	26431.81	27052.96	27688.70	28339,39	29005.36	29686,99
10105004	80 CLEVELAND CITY OF MALL	502		ST CLAIR			1773900	864.80	2217.38	3082.18	3154.61	3228.74	3304.61	3382.27	3461.76	3543.11
10105011	160.2 DOWNTOWN PROPERTIES LTD	00815		SUPERIOF		L	3435300	1731.76	4294.13	6025.89	6167.50	6312.43	6460.77	6612.60	6768.00	6927.05
10105012	225.2 EAST9TH TITAN LLC	00833		SUPERIOF	AVE		13708800	2434.41	17136.00	19570.41	20030.32	20501.03	20982.80	21475.90	21980.58	22497.13
10105013	132.67 CITY OF CLEVELAND			ROCKWEL		L	416600	1434.16	520.75	1954.91	2000.85	2047.87	2096.00	2145.25	2195.67	2247.27
10105014	125.6 AUBURN PARKING LLC	00801		ROCKWEL	AVE		5732800	1357.74	7166.00	8523.74	8724.04	8929.06	9138.89	9353.66	9573.47	9798.44
10105015	278.36 NINTH STREET CDC	01404	E		ST		7004900	3009.07	8756.13	11765.20	12041.68	12324.66	12614.29	12910.72	13214.13	13524.66
10105017	128 ROCKWELL LAND MGMNT. CO.	00777		ROCKWEL	AVE		3300000	1383.68	4125.00	5508.68	5638.13	5770.63	5906.24	6045.04	6187.09	6332.49
10105018	282.2 ROCKWELL PROPERTY, LLC	01403	E	6	ST		16625300	3050.58	20781.63	23832.21	24392.26	24965.48	25552.17	26152.65	26767.23	27396.26
10105019	60 EAST 6TH MALL PROPERTIES LLC	01375	E	6	ST	L	303700	648.60	379.63	1028.23	1052,39	1077.12	1102.43	1128.34	1154.85	1181.99
10105020	0 EAST 6TH MALL PROPERTIES LLC	01375	E	6	ST	REAF	221300	0.00	276.63	276.63	283.13	289.78	296.59	303,56	310.69	317.99
10105021	182 CLEVELAND CITY OF			SUPERIOF	AVE		2262500	1967.42	2828.13	4795.55	4908.24	5023.58	5141,64	5262.47	5386.13	5512.71
10105023	467.5 CLEVELAND LINCOLN GARAGE, LLC		E	6	ST	<u> </u>	4600000	5053,68	5750.00	10803.68	11057,56	11317.41	11583.37	11855.58	12134.19	12419.34
10105024	278.67 1360 EAST NINTH CLE, LLC		E	6	ST		11000000	3012.42	13750.00	16762.42	17156.34	17559.51	17972.16	18394.51	18826.78	19269.21
10105301	0 CALFEE, HALTER & GRISWOLD LLP		L	ROCKWEL	AVE		283200	0.00	354.00	354.00	362.32	370.83	379.55	388.47	397.60	406.94
10105302	0 CALFEE, HALTER & GRISWOLD LLP	00000		ROCKWEL	AVE		1000	0.00	1.25	1.25	1.28	1.31	1.34	1.37	1.40	1.44
10105303	0 CALFEE, HALTER & GRISWOLD LLP	00000		ROCKWEL	AVE		1000	0.00	1.25	1.25	1.28	1.31	1,34	1.37	1.40	1.44
10106001	596.54 CLEVELAND-CUYAHOGA COUNTY PORT	100		LAKESIDE	AVE		71317900		see 10104012	6448.60	6600,14	6755.24	6913.99	7076.47	7242.77	7412.97
10106003	1187 BD OF COUNTY COMM	1200-1250		ONTARIO	ST		77809200	12831.47	93750.00	106581.47	109086.13	111649.66	114273.43	116958.85	119707.38	122520.51
10106010	66 BD OF COUNTY COMM	1215-1265	W	3	ST		32375200		see 10106003	713.46	730.23	747.39	764.95	782.93	801.33	820,16
10106011	263.33 BD OF COUNTY COMM	220	W	3	ST		43817000		see 10106003	2846.60	2913.49	2981.96	3052,04	3123.76	3197.17	3272.30
10106012	100.08 BD OF COUNTY COMM	208		ST CLAIR	AVE		2426800		see 10106003	1081.86	1107.29	1133.31	1159.94	1187.20	1215.10	1243.66
10106013	529.5 COUNTY OF CUYAHOGA	116		ST CLAIR	AVE		46720800		see 10106003	5723.90	5858.41	5996.08	6136.99	6281.21	6428.81	6579,89
10107001	532.3 127 PS FEE OWNER, LLC	01360		WEST MA	DR	<u> </u>	20666500		see 10107022	5754.16	5889.39	6027,79	6169.44	6314.42	6462.81	6614.69
10107003	146.83 CITY OF CLEVELAND	205		WEST ST	AVE		3334200	1587.23	4167.75	5754.98	5890.22	6028.64	6170.32	6315.32	6463.73	6615.63
10107004	771,43 KD 55 PUBLIC SQUARE LLC	00055		PUBLIC SC	UARE		28404000	8339,16	35505.00	43844.16	44874.50	45929.05	47008.38	48113.08	49243.73	50400.96
10107005	167 229 ST. CLAIR PARKING LLC	00229		ST CLAIR	AVE		400000	1805.27	500.00	2305.27	2359.44	2414.89	2471.64	2529.72	2589.17	2650.02
10107019	238.9 75PUBLIC SQUARE OHIO, LLC	00075		PUBLIC SC	UARE		17473500	2582.51	21841.88	24424.38	24998.36	25585.82	26187.09	26802.48	27432.34	28077.00
10107021	300 99 WEST SAINT CLAIR OWNER LLC	00099		W ST CLA	ST		32109300	3243.00	40136.63	43379.63	44399.05	45442.42	46510.32	47603.31	48721.99	49866.96
10107022	700.4 127 PS FEE OWNER, LLC	00120-001	27	PUBLIC SC	QUARE		230250000	7571.32	93750.00	101321.32	103702.38	106139.38	108633.66	111186.55	113799.43	116473.72
10107026	905 W3ST LL I LLC & WEST LL II LLC		W	3	ST		8956200	9783.05	11195.25	20978.30	21471.29	21975.87	22492.30	23020.87	23561.86	24115.56
10108001	257.33 BRD OF COMMISSIONERS CUYAHOGA CO	310		LAKESIDE		ļ	4478500	2781.74	5598.13	8379.86	8576.79	8778.34	8984.63	9195.77	9411.87	9633.05
10108004	208.15 BOARD OF COUNTY COMISSIONERS	426		LAKESIDE	AVE	L	1744600	2250,10	2180.75	4430.85	4534.98	4641.55	4750.62	4862.26	4976,53	5093,48
10108007	0 WATER STREET ASSOC		w		ST		553400	0.00	691.75	691.75	708.01	724.64	741.67	759,10	776.94	795.20
10108008	190.3 BD OF CUYAHOGA COUNTY COMM	1199	W	9	ST		585000	2057.14	731.25	2788.39	2853.92	2920.99	2989.63	3059.89	3131.79	3205.39
10108009	175 CUY CO BD OF COMM MN BRIDGE			BRIDGE	AVE		697300	1891.75	871.63	2763.38	2828.31	2894.78	2962.81	3032,43	3103.70	3176.63
10108011	0 ROSENTHAL, JEREMY S. & ROSENTHAL,	SANDRA H	К.	FRONT	AVE	REA	33900	0.00	42.38	42.38	43.37	44.39	45.43	46.50	47.59	48.71
L																

Difference         Difference <thdifference< th="">         Difference         Differen</thdifference<>		000 70	WODI DOOM NETWORK SEDVICES	01150	W 3	ST	1	3951100	2170.54	4938.88	7109.41	7276,49	7447.48	7622.50	7801.63	7984.97	8172.61
Displand         Status         Displand         All and all and all and all and all and all and all all all all all all all all all al	10108012			01150													
Display         A.2         THE WATER STREET CONCOMINANTS (NOTION 0         P         PT         138         ONE         PS         PS <th< td=""><td></td><td></td><td></td><td>00000</td><td></td><td></td><td></td><td></td><td></td><td></td><td></td><td></td><td></td><td></td><td></td><td></td><td></td></th<>				00000													
1         2																79.01	80,86
100         1100         100         100         100         1100         100         1100         100         100         1100         100         100         100         100         100         100         100         100         100         100         100         100							100					254.82		266,93		279.63	286.20
11         DAPET BY 2VATES STREET LLC         0133         P<         P<<         P<<         P<<         P<<         P<<							_							178.08	182.26	186.54	190.93
10:         Instrument Processes         10:         Processes         12:         Processes         11:         Processes         12:         Processes         12:         Processes         12:         Processes         12:         Processes         12:         Processes												133.79	136.93	140.15	143.44	146.81	150,26
1000005         113         1000007         100         97700         122         122.2         122.2         123.2         143.0         147.2         143.0         147.2         143.0         147.2         143.0         147.2         193.0         143.0         143.0         143.0         143.0         144.00         147.2         123.0         143.0         144.00         147.2         123.0         143.0         144.00         147.2         123.0         143.0         144.00         147.2         123.0         143.0         144.0         147.2         123.0         143.0         144.0         147.2         123.0         144.0         147.2         123.0         144.0         147.2         123.0         144.0         147.2         123.0         123.0         144.0         147.2         123.0         123.0         134.0         134.0         134.0         134.0         134.0         134.0         134.0         134.0         134.0         134.0         134.0         134.0         134.0         137.0         137.0         137.0         137.0         137.0         137.0         137.0         137.0         137.0         137.0         137.0         137.0         137.0         137.0         137.0         137.0         <											107.47	109.99	112.58	115.22	117.93	120.70	123,54
1:0:000000         1:0:0         0.0000000         1:0:0         0.0000000         1:0:0         0.0000000         0.0000000         0.0000000         0.00000000000000000000000000000000000											134.34	137.50	140.73	144.04	147.42	150.88	154.43
Display         Display <thdisplay< th=""> <thdisplay< th=""> <thd< td=""><td></td><td></td><td></td><td></td><td></td><td></td><td></td><td></td><td></td><td></td><td></td><td>109.10</td><td></td><td>114.28</td><td>116,97</td><td>119.72</td><td>122.53</td></thd<></thdisplay<></thdisplay<>												109.10		114.28	116,97	119.72	122.53
0.0000000         11.3         AAARTIMENT 92 WATES STREET LLC         01133         W 19         97         100         80000         12.22         107.50         119.72         122.53         125.41         123.43         131.43         134.446         137.62           0000000         11.3         AAARTIMENT 92 WATES STREET LLC         01133         W 19         57         110         80000         12.22         107.50         119.72         122.53         125.41         123.43         131.32         144.46         137.62           0000001         11.3         AVATES STREET LLC         01133         W 19         57         111         450000         12.22         107.50         112.00         12.22         107.60         120.00         122.21         107.60         120.00         122.22         100.00         122.22         100.01         110.00         122.22         100.01         110.00         122.22         100.01         110.00         110.00         110.00         110.00         110.00         110.00         110.00         110.00         110.00         110.00         110.00         110.00         110.00         112.20         100.10         110.00         112.20         100.10         110.00         112.20         100.10						_						111.27	113.88	116.56	119.30	122.10	124.97
1000000000000000000000000000000000000													125.41	128,36	131.37	134.46	137.62
Dirobit         11.13         APARTIMENT 92 WATTER STREET LC         0133         W  =         Str         110         Becol         12.22         107.60         119.72         122.53         122.64         123.86         113.74         154.444         117.62           0709312         11.31         JONES ALEX         0133         W  =         ST         112         12200         12.22         177.60         117.02         177.63         113.64         117.62         122.23         12.84         127.63         123.64         127.65         183.64         147.05         183.64         147.05         183.64         113.64         113.64         116.76         112.22         120.65         113.84         127.65         113.64         116.64         114.84         152.86         116.85         116.05         116.84         116.05         100.62         120.65         128.64         123.64         128.75         128.26         113.24         113.63         116.05         100.22         103.15         116.05         100.22         103.15         116.05         100.22         103.15         116.05         100.22         103.15         116.05         100.22         103.15         116.05         100.22         103.15         116.05         100.24 <td></td> <td></td> <td></td> <td></td> <td></td> <td></td> <td>-</td> <td></td> <td></td> <td></td> <td></td> <td>122.53</td> <td>125.41</td> <td>128,36</td> <td>131.37</td> <td>134.46</td> <td>137,62</td>							-					122.53	125.41	128,36	131.37	134.46	137,62
OBSENDENT RUMPHER VANTER STREEFLC         0113         M         9         07         111         80000         1222         19250         11920         1102 <t< td=""><td></td><td></td><td></td><td></td><td></td><td></td><td></td><td></td><td></td><td></td><td></td><td></td><td>125,41</td><td>128.36</td><td>131.37</td><td>134,46</td><td>137,62</td></t<>													125,41	128.36	131.37	134,46	137,62
000000         01000000         01000000         01000000         0100000000000000000         0100000000000000000000000000000000000																134.46	
000011         113         CONDUCT         113         CONDUCT         114         19000         1222         200.8         210.00         214.10         223.24         223.84         229.33         224.83         224.83         224.81         122.84         140.75         122.7         112.78         125.90         113.90         114.28							-							179.15	183.36	187.67	192.08
111         DAPARTMENT 22 WATE STREET LLC         1113         W 9         ST         116         010001         122         126.76         128.70         123.70         123.80         128.80         128.70         123.80         128.80         12													223.22	228,47	233.84	239.33	244.96
113         131         APATTMENT 22 WATER STREET LLC         0133         W  =         ST         115         194.00         112.22         12.65         198.64         142.01         146.44         148.46         123.36         155.34         1199.00           010911         113         APATTMENT STEET LLC         0133         W  =         ST         117         222         103.31         115.34         118.05         10.042         123.46         123.47         123.46         123.47         123.46         123.47         123.46         123.47         123.46         123.47         123.46         123.47         123.46         123.47         123.46         123.47         123.46         123.47         123.46         123.47         123.46         123.47         123.46         123.47         123.46         123.47         123.46         123.47         123.46         123.47         123.46         123.47         123.48         143.49         123.42         123.48         143.49         123.42         123.48         143.49         123.42         123.48         143.49         127.42         123.46         133.47         123.48         133.49         143.41         123.42         123.48         143.49         127.42         123.47         123.49 <td></td> <td></td> <td></td> <td></td> <td>· • · · · · · · · · · · · · · · · · · ·</td> <td></td> <td></td> <td></td> <td></td> <td></td> <td></td> <td>126.75</td> <td>129.73</td> <td>132.78</td> <td>135.90</td> <td>139.09</td> <td>142.36</td>					· • · · · · · · · · · · · · · · · · · ·							126.75	129.73	132.78	135.90	139.09	142.36
1133         1133         1133         1133         1133         11534         11534         11534         11534         1133         11534         1133         11534         1133         11534         1133         11534         1133         11534         1134													145.44	148.86	152.36	155.94	159.60
111         112         APATTMENT 82 WATER STREET LLC         0113         W         9         ST         117         82200         1222         100.13         115.4         110.06         120.86         122.86         122.86         122.86         122.86         122.86         122.86         122.86         122.86         122.86         122.86         122.86         122.86         122.86         122.86         122.86         122.86         122.86         122.86         122.86         123.87         110.06         120.82         122.86         126.57         128.54         112.86         110.06         120.82         123.86         126.57         128.54         112.86         113.87         100.94.29         122.2         100.31         115.84         112.06         122.86         126.57         128.54         123.86         126.57         128.54         123.86         112.86												118.05	120.82	123.66	126.57	129.54	132.59
Instructure											115.34	118.05	120.82	123.66	126.57	129.54	132.59
113       APARTMENT 22 WATER STREET LLC       01133       W       G       ST       120       1222       123.3       115.34       116.05       120.02       123.86       126.57       128.54       123.54         10108320       1.13       APARTMENT 22 WATER STREET LLC       01133       W       9       ST       121       82500       1222       123.54       116.05       110.42       123.64       124.57       122.54       123.54         10108322       1.13       DAPARTMENT 22 WATER STREET LLC       01133       W       9       ST       201       85100       122.2       108.38       118.56       121.42       127.42       123.54       124.53       124.53       124.53       124.53       124.53       124.54       124.42       124.42       124.42       124.42       124.42       124.42       124.42       124.43       124.55								82500		103.13	115.34	118.05	120.82	123.66	126.57	129.54	132.59
0108320       113       01001       Properties LLC       01133       W       9       ST       122       17.38       186.00       190.46       194.44       199.52       204.21       209.01       213.82         01098321       1.13       APARTMENT 92 WATER STREET LLC       01133       W       9       ST       201       82500       12.22       104.85       112.42       104.84       123.86       124.86       126.87       122.86       126.87       123.86       113.87       113.87       104.82       121.83       124.86       127.15       113.41       113.85       121.83       124.86       127.15       113.41       113.87       114.84       112.81       124.48       113.84       114.15       124.49       113.84       114.15       124.49       113.84       114.15       124.49       113.84       114.10       113.84       114.10       113.84       114.15       124.49       112.22       112.65       115.85       113.57       144.66       113.84       114.10       112.49       110.93       112.24       112.65       115.85       113.57       144.66       113.84       114.10       112.49       112.49       112.49       112.49       112.49       112.49       112.49       112.4							119	82500	12.22	103.13	115.34	118.05	120.82	123.66	126.57	129.54	132.59
1118       DAPARTMENT 92 WATER STREET LLC       01133       W  9       ST       121       0220       11.3       115.4       111.00       122.8       112.89       112.89       112.89       112.89       113.89       112.89       115.89       115.89       115.89       115.89       112.91       115.89       115.89       112.93       115.89       112.93       112.93       114.84<								139100	12,22	173.88	186.09	190.46	194.94	199.52	204.21	209.01	213.92
11:33       11:31       11:47.0       11:32       11:34       <						-		82500	12.22	103.13	115.34	118.05	120.82	123.66	126.57	129.54	132.59
113       APARTMENT 52 WATER STREET LLC       01133       W       9       ST       202       B6100       12.22       100.88       118.69       121.83       124.23       127.15       130.14       133.26       136.61         10108324       1.13       APARTMENT 52 WATER STREET LLC       01133       W       9       ST       204       88400       12.22       110.50       122.72       126.50       128.55       131.57       144.66       137.83       141.07         10108326       11.31       APARTMENT 52 WATER STREET LLC       01133       W       9       ST       204       88400       12.22       140.50       122.72       126.50       128.55       131.57       144.66       137.83       141.07         10108326       11.31       MORTSON, LECP & SANDRA K.       01133       W       9       ST       206       222.100       12.22       244.50       101.73       30.66       31.15       33.43       33.43       33.48       31.15       33.48       31.15       33.48       31.15       33.46       34.51       506.76       516.69       71.25       112.55       112.55       13.51       11.70.91       112.55       33.51.15       33.53       30.11       33.32       32.3						ST	201	113400	12,22	141.75	153.97	157.58	161.29	165.08	168.96	172.93	176.99
11.3       APARTMENT 92 WATER STREET LLC       01133       W       9       ST       203       88300       12.22       106.63       118.84       121.63       124.64       127.42       130.41       133.48       138.66       137.83       141.07         10106325       11.3       APARTMENT 92 WATER STREET LLC       01133       W       9       ST       206       77200       12.22       96.50       100.72       111.27       113.86       116.56       119.30       122.10       124.97         10106326       11.3       PARTMENT 92 WATER STREET LLC       01133       W       9       ST       206       77200       12.22       294.64       301.77       308.68       316.12       323.55       531.15       538.67       518.69       1010329       1.13       APARTMENT 92 WATER STREET LLC       01133       W       9       ST       200       722.22       97.75       109.97       111.25       115.19       117.90       120.67       123.51       124.64       300.53       308.61       310.33       308.64       310.30       308.64       310.30       302.37.84       294.60       301.55       306.64       310.30       320.48       327.91       335.62       345.195       351.58       301.53<						ST	202	85100	12.22	106.38	118,59	121.38	124.23	127.15	130.14	133.20	136.33
113       APARTMENT 92 WATER STREET LLC       01133       W 9       ST       206       88400       12.22       110.50       122.72       125.60       128.55       131.57       134.66       137.63       141.07         10108326       1.13       APARTMENT 92 WATER STREET LLC       01133       W 9       ST       206       222100       12.22       282.63       294.84       301.77       308.86       316.12       322.55       331.15       339.93         10108328       1.13       PETERSON.LORI & RONALD       01133       W 9       ST       207       735.10.09       712.22       461.82       472.67       483.78       495.15       506.78       518.69         10108329       1.13       APARTMENT 92 WATER STREET LLC       01133       W 9       ST       209       7200       12.22       256.25       284.47       274.77       281.38       287.64       294.60       301.53       308.61         10108330       1.13       MATER STREET LLC       01133       W 9       ST       301       220.22       293.63       305.44       313.03       320.38       327.91       335.62       343.51       351.89       301.82       316.89       131.89       127.65       118.99       121.75						ST	203	85300	12.22	106.63	118.84	121.63	124.49	127.42	130.41	133.48	136.61
11:13       APARTMENT 92 WATER STREET LLC       01133       W 9       ST       205       77200       12.22       99.60       100.72       111.27       111.38       111.56       119.30       122.10       122.3487         10108327       11.39       MCRISON, ALEC P, & SANDRA K.       01133       W 9       ST       207       351200       12.22       292.63       294.64       301.77       308.66       316.12       333.51       333.51       333.51       533.33       49.51       500.76       618.69       110.62.27       483.76       495.15       506.76       618.69       110.62.27       483.76       495.15       506.77       122.65       111.51       117.70       120.67       123.51       126.641         10108331       1.13       FOTH, ALEXANDER       01133       W 9       ST       301       210.000       12.22       295.65       305.64       310.55       333.51       533.32       12.16       100.833       1.31       MADTAZ PROFERTIES LLC       01133       W 9       ST       303       85400       12.22       108.75       118.97       121.76       124.62       127.55       130.55       133.22       133.62       135.02       133.62       135.02       133.62       135.62						ST	204	88400	12.22	110.50	122.72	125.60	128.55	131.57	134.66	137.83	141.07
113       MORRISON, ALEC P. & SANDRA K.       01133       W 9       ST       200       222100       12.22       242.63       294.44       301.77       309.86       316.12       323.55       331.15       338.89         10108328       1.13       PETERSON. LORI & RONALD       01133       W 9       ST       200       351200       12.22       493.00       451.22       461.82       472.67       483.76       495.15       506.78       518.69         10108320       1.13       PETERSON. LORI & RONALD       01133       W 9       ST       200       72.22       256.25       288.47       274.77       281.23       287.84       294.60       301.63       303.61       1010333       1.13       MORTALEXANDER       01133       W 9       ST       301       21000       12.22       293.63       305.84       313.03       320.38       327.91       336.62       343.61       51.58       1010333       1.13       APARTMENT 92 WATER STREET LLC       01133       W 9       ST       304       238000       12.22       297.50       309.72       316.92       244.44       32.07       339.87       347.46       356.01       136.76       136.76       136.76       136.76       136.76       136.76				01133	w 9	ST	205	77200	12.22	96.50	108.72	111.27	113.88	116.56	119.30	122.10	124.97
113       PETERSON, LORI & RONALD       01133       W       9       ST       207       351200       12.22       493.00       451.22       427.67       483.78       485.16       505.78       518.08         10108329       1.13       APARTMENT 92 WATER STREET LLC       01133       W       9       ST       210       205000       12.22       297.75       109.97       112.55       117.9       12.08       287.84       284.62       286.12       287.47       281.23       287.84       284.66       301.53       308.61         10108332       1.13       MOTA_ALEXANDER       01133       W       9       ST       302       234000       12.22       286.25       276.47       286.10       291.71       286.56       305.64       313.03       303.83       303.84       313.03       303.84       313.03       303.84       313.03       303.84       313.05       133.05       133.62       136.59       310.65       135.58       130.55       133.62       136.59       310.65       135.69       326.60       12.22       200.13       220.44       326.24       241.76       244.85       266.32       276.44       326.71       399.67       130.55       133.62       135.58       101033				01133	W 9	ST	206	226100	12.22	282.63	294.84	301.77	308.86	316.12	323.55	331.15	
113       APARTMENT 92 WATER STREET LLC       01133       W       9       ST       209       77200       12.22       97.75       109.97       112.55       115.19       117.90       120.67       122.51       122.611       122.611       122.51       122.611       122.51       122.611       122.51       122.611       122.51       122.611       123.51       122.611       123.51       122.611       123.51       122.611       123.51       122.611       123.51       122.611       123.51       122.51       122.611       123.51       122.611       123.51       1				01133	W 9	ST	207	351200	12.22	439.00	451.22	461.82	472.67	483.78	495.15	506.78	
113       HENNESSEY, KIRA K.       01133       W  9       ST       210       20000       12.22       226.25       228.47       227.77       221.23       227.84       294.60       301.53       300.61         10108331       1.13       MOTH, ALEXANDER       01133       W  9       ST       302       2234900       12.22       226.25       278.47       285.01       291.71       298.56       305.58       312.76       330.61         10108333       1.13       APARTMENT 92 WATER STREET LLC       01133       W  9       ST       303       85400       12.22       293.63       305.84       316.99       322.44       332.07       333.62       343.51       351.59         10108333       1.13       APARTMENT 92 WATER STREET LLC       01133       W  9       ST       304       238000       12.22       297.50       306.72       316.99       324.44       332.073       339.87       347.86       350.29         10108336       1.13       MSS GO HOLDINGS, LLC       01133       W  9       ST       306       166500       12.22       275.00       237.22       242.79       248.50       248.50       248.51       255.12       208.03       236.22       208.03       236.22       20				01133	W 9	ST	209	78200	12.22	97.75	109.97	112.55	115.19	117.90	120.67	123.51	
113       TOTH, ALEXANDER       01133       W       9       ST       301       213000       12.22       2266.25       278.47       285.01       291.71       298.56       302.58       312,76       335.58       320.38       327.91       335.62       332.76       335.62       335.76       335.15       335.158       333.13       APARTMENT 32 WATER STREET LLC       01133       W       9       ST       302       234900       12.22       293.63       305.84       313.03       320.38       327.91       335.55       133.65       133.62       136.76         10108334       1.13       HENRICHSEN, MARC ERIC & BRENDA       01133       W       9       ST       305       166500       12.22       207.50       399.72       316.99       324.44       332.07       339.87       377.86       565.33       100333       1.13       PARCHARDA & W       9       ST       305       166500       12.22       207.50       237.22       242.79       248.50       254.34       260.31       266.43       272.69       1010333       1.13       Wildger - Knee Amy A Trs       01133       W       9       ST       306       78200       12.22       277.55       160.97       185.22       189.57       194.03<				01133	W 9	ST	210	205000	12.22	256.25	268.47	274.77	281.23	287.84	294.60		
113       MADTAZ PROPERTIES LLC       01133       W 9       ST       302       224900       12.22       293.63       305.84       313.03       322.38       327.91       335.62       343.51       351.58         10108333       1.13       APARTMENT 92 WATER STREET LLC       01133       W       9       ST       303       85400       12.22       106.76       118.97       121.76       124.26       127.55       130.65       133.62       133.62       133.62       133.62       133.62       133.62       133.62       133.62       133.62       136.56       100.55       113.69       121.76       124.76       124.76       124.76       130.55       133.62       136.60       356.03         10108335       1.13       PASS GO HOLDINGS, LLC       01133       W       9       ST       305       166500       12.22       220.61.3       220.42       226.24       241.79       246.43       266.43       277.59         10108337       1.13       WILLIAMS, KELLY L & KYLE M.       01133       W       9       ST       308       78200       12.22       297.75       190.97       112.55       115.19       117.09       120.67       148.51       489.80       501.31         1				01133	W 9	ST	301	213000	12.22	266.25	278.47	285.01	291.71	298.56	305.58		
113       APARTMENT 92 WATER STREET LLC       01133       W       9       ST       003       65400       12.22       106.75       118.97       121.76       124.62       127.55       130.56       133.62       133.62       133.62       133.62       133.62       133.62       133.62       133.62       133.62       133.62       134.65       332.07       339.87       347.66       356.03         10108335       1.13       PASS GO HOLDINGS, LLC       011133       W       9       ST       306       180000       12.22       220.04       225.52       230.82       224.44       230.01       266.43       272.69         10108336       1.13       WILLIAMS, KELLY L. & KYLE M.       01133       W       9       ST       306       180000       12.22       225.00       237.22       242.79       248.50       254.34       260.31       266.43       272.69         10108337       1.13       PARTMENT 92 WATER STREET LLC       01133       W       9       ST       306       782.00       12.22       97.75       190.97       112.55       151.51       91.40.3       98.55       489.80       501.31         10108330       1.13       JENSLEL, LINCOLN P.       01133       W				01133	W 9	ST	302	234900	12.22	293.63	305.84	313.03	320.38				
11.3       HENRICHSEN, MARC ERIC & BRENDA       01133       W       9       ST       304       228000       12.22       297.50       309.72       316.99       322.44       332.07       339.77       347.66       355.02         10108335       1.13       PASS GO HOLDINGS, LLC       01133       W       9       ST       305       166500       12.22       208.13       220.34       225.52       230.82       236.42       241.79       247.48       255.29         10108336       1.13       Wulger- Knee Amy A Trs       01133       W       9       ST       307       135000       12.22       188.75       180.97       1165.22       119.403       198.59       203.25       200.03         10108338       1.13       PARTMENT 92 WATER STREET LLC       01133       W       9       ST       309       78200       12.22       47.75       109.97       112.55       115.19       117.00       120.67       123.51       125.11       116.31       1103.33       W       9       ST       319       240.00       12.22       247.50       279.72       286.29       293.02       299.90       306.95       314.16       321.55       1010834       1.13       CORNEL, LICON P.       01133 <td></td> <td>1.13</td> <td>APARTMENT 92 WATER STREET LLC</td> <td>01133</td> <td>W 9</td> <td>ST</td> <td>303</td> <td>85400</td> <td>12.22</td> <td>106.75</td> <td>118.97</td> <td>121.76</td> <td></td> <td></td> <td></td> <td></td> <td></td>		1.13	APARTMENT 92 WATER STREET LLC	01133	W 9	ST	303	85400	12.22	106.75	118.97	121.76					
113       PASS GO HOLDINGS, LLC       01133       W       9       ST       305       166500       12.22       200.13       220.34       225.52       230.82       236.44       241.79       247.48       253.29         10108336       1.13       WILLIAMS, KELLY L. & KYLE M.       01133       W       9       ST       306       180000       12.22       225.00       237.22       242.79       248.50       254.34       260.31       266.43       277.69         10108337       1.13       WUlger - Knee Amy A Trs       01133       W       9       ST       306       78200       12.22       97.76       109.97       112.55       115.19       117.90       120.67       123.51       126.41         10108338       1.13       APARTMENT 92 WATER STREET LLC       01133       W       9       ST       309       339100       12.22       473.88       436.09       446.34       456.33       467.56       489.80       501.31         10108340       1.13       CARENDAS, B. JEFFREY & NANCY LOUISE-       01133       W       9       ST       313       160600       12.22       239.75       257.97       257.99       230.23       230.30       239.19       244.81 <td< td=""><td></td><td>1.13</td><td></td><td>01133</td><td>W 9</td><td>ST</td><td>304</td><td>238000</td><td>12.22</td><td>297.50</td><td>309.72</td><td>316.99</td><td>324.44</td><td></td><td></td><td></td><td></td></td<>		1.13		01133	W 9	ST	304	238000	12.22	297.50	309.72	316.99	324.44				
113       WILLIAMS, KELLY L & KYLE M.       01133       W       9       ST       306       160000       12.22       225.00       237.22       242.79       248.50       254.34       260.31       266.43       272.69         10108337       1.13       Wuliger - Knee Amy A Trs       01133       W       9       ST       307       135000       12.22       168.75       169.97       115.19       117.90       120.67       123.51       208.03         10108338       1.13       APARTMENT 92 WATER STREET LLC       01133       W       9       ST       308       78200       12.22       97.75       109.97       112.55       115.19       117.90       120.67       123.51       106.41         10108330       1.13       CORNEL, LINCOLN P.       01133       W       9       ST       311       214000       12.22       267.50       279.72       286.29       230.02       299.90       306.95       314.16       321.55         10108341       1.13       ARENDAS, B. JEFFREY & NANCY LOUISE       01133       W       9       ST       313       160600       12.22       209.75       21.97       271.97       223.90       233.70       239.19       244.81         10108		1.13	PASS GO HOLDINGS, LLC	01133	W 9	ST	305	166500	12.22	208.13	220.34	225.52	230,82				
1.13       Wulger - Knee Amy A Trs       01133       W       9       ST       307       135000       12.22       186.75       180.97       185.22       189.57       194.03       196.59       203.25       208.03         10108338       1.13       APARTMENT 92 WATER STREET LLC       01133       W       9       ST       308       78200       12.22       97.75       109.97       112.55       115.19       117.90       120.67       123.51       126.41         10108339       1.13       HENSLEE, LYNNE L       01133       W       9       ST       309       339100       12.22       423.88       436.09       446.34       456.83       467.55       449.69       511.31         10108340       1.13       ACRNDAS, B. JEFFREY & NANCY LOUISE-       01133       W       9       ST       312       191800       12.22       239.75       251.97       257.69       263.95       270.15       276.50       283.00       289.40       233.01       239.04       244.81         10108342       1.13       CHORNEY, KEVIN       01133       W       9       ST       316       204.70       12.22       200.75       212.97       217.97       223.09       228.85       233.37				01133	W 9	ST	306	180000	12.22	225.00	237.22						
110       APARTMENT 92 WATER STREET LLC       01133       W       9       ST       308       78200       12.22       97.75       109.97       112.55       115.19       117.90       120.67       123.51       126.41         10108339       1.13       HENSLEE, LYNNE L.       01133       W       9       ST       309       339100       12.22       423.88       436.09       446.34       456.83       467.56       478.55       489.00       501.31         10108340       1.13       CORNEIL, LINCOLN P.       01133       W       9       ST       311       214000       12.22       267.50       279.72       286.29       293.02       299.09       305.55       314.16       321.55         10108341       1.13       ARENDAS, B. JEFFREY & NANCY LOUISE-       01133       W       9       ST       313       160600       12.22       200.75       212.97       217.97       223.09       228.33       233.70       239.19       244.81         10108343       1.13       CHORNEY, KEVIN       01133       W       9       ST       315       165000       12.22       229.50       241.72       247.40       253.21       259.16       265.25       271.48       277.86 <td></td> <td></td> <td></td> <td>01133</td> <td>W 9</td> <td>ST</td> <td>307</td> <td>135000</td> <td>12.22</td> <td>168.75</td> <td>180.97</td> <td></td> <td></td> <td></td> <td></td> <td></td> <td></td>				01133	W 9	ST	307	135000	12.22	168.75	180.97						
1108339       1.13       HENSLEE, LYNNE L.       01133       W       9       ST       309       339100       12.22       423.88       436.09       446.34       456.63       467.56       478.55       489.80       501.31         10108340       1.13       CORNEIL, LINCOLN P.       01133       W       9       ST       311       214000       12.22       287.50       279.72       286.29       293.02       299.90       306.95       314.16       321.55         10108341       1.13       ARENDAS, B. JEFFREY & NANCY LOUISE       01133       W       9       ST       312       191800       12.22       239.75       251.97       2263.95       270.15       276.50       283.00       289.65         10108342       1.13       YOST, TYLER R.       01133       W       9       ST       314       183600       12.22       229.50       241.72       247.40       253.21       259.16       265.25       271.48       277.66         10108343       1.13       CHORNEY, KEVIN       01133       W       9       ST       316       204700       12.22       226.58       268.09       274.39       280.42       284.23       239.74       245.37       251.14				01133	W 9	ST	308	78200	12.22	97.75	109.97						
1113       CORNEIL, LINCOLN P.       01133       W       9       ST       311       214000       12.22       267.50       279.72       286.29       293.02       299.90       306.95       314.16       321.55         10108341       1.13       ARENDAS, B. JEFFREY & NANCY LOUISE-       01133       W       9       ST       312       191800       12.22       239.75       251.97       257.89       263.95       270.15       276.50       283.00       288.65         10108342       1.13       YOST, TYLER R.       01133       W       9       ST       313       160600       12.22       200.75       217.97       223.09       228.33       233.70       239.19       244.81         10108343       1.13       CHORNEY, KEVIN       01133       W       9       ST       314       186000       12.22       229.50       241.72       247.40       253.21       259.43       239.74       245.37       251.14         10108344       1.13       STACEY, MARIKA       01133       W       9       ST       316       204700       12.22       206.55       286.89       274.39       280.84       287.44       294.19       301.11       308.18       10108345       1.13				01133	W 9	ST	309	339100	12.22								
1108341       1.13       ARENDAS, B. JEFFREY & NANCY LOUISE-       01133       W       9       ST       312       191800       12.22       239.75       251.97       257.89       263.95       270.15       276.50       283.00       289.65         10108342       1.13       YOST, TYLER R.       01133       W       9       ST       313       160600       12.22       200.75       212.97       217.97       223.09       228.33       233.70       239.19       244.81         10108343       1.13       CHORNEY, KEVIN       01133       W       9       ST       314       183600       12.22       229.50       241.72       247.40       253.21       259.16       265.25       271.48       277.86         10108344       1.13       STACEY, MARIKA       01133       W       9       ST       316       204700       12.22       2265.88       268.09       274.39       280.84       287.44       294.19       301.11       308.18         10108345       1.13       RATHBUN, D CRAIG-TRUSTEE       01133       W       9       ST       316       204700       12.22       255.88       268.09       274.39       280.84       287.44       294.19       301.11       308.1				01133	W 9	ST	311	214000	12.22	267.50	279.72						
110       YOST, TYLER R.       01133       W       9       ST       313       160600       12.22       200.75       212.97       217.97       223.09       228.33       233.70       239.19       244.81         10108343       1.13       CHORNEY, KEVIN       01133       W       9       ST       314       183600       12.22       229.50       241.72       247.40       253.21       259.16       265.25       271.48       277.86         10108344       1.13       STACEY, MARIKA       01133       W       9       ST       315       165000       12.22       206.25       218.47       223.60       228.85       234.23       239.74       245.37       251.14         10108345       1.13       RATHBUN, D CRAIG-TRUSTEE       01133       W       9       ST       316       204700       12.22       255.86       268.09       274.39       280.84       287.44       294.19       301.11       308.18         10108346       1.13       AWAD, CASSIDY M.       01133       W       9       ST       318       238700       12.22       255.86       268.09       274.39       280.84       287.44       294.19       301.11       308.18         10108347				01133	W 9	ST	312	191800									
110       CHORNEY, KEVIN       01133       W       9       ST       314       183600       12.22       229.50       241.72       247.40       253.21       259.16       265.25       271.48       277.86         10108344       1.13       STACEY, MARIKA       01133       W       9       ST       315       165000       12.22       206.25       218.47       223.60       228.85       234.23       239.74       245.37       251.14         10108345       1.13       RATHBUN, D CRAIG-TRUSTEE       01133       W       9       ST       316       204700       12.22       255.85       268.09       274.39       280.84       287.44       294.19       301.11       308.18         10108346       1.13       AWAD, CASSIDY M.       01133       W       9       ST       316       204700       12.22       255.85       268.09       274.39       280.84       287.44       294.19       301.11       308.18         10108347       1.13       SHEARER, MICHAEL R.       01133       W       9       ST       318       238700       12.22       298.38       310.59       317.89       325.36       333.01       340.83       348.84       357.04       10108348 <t< td=""><td></td><td></td><td></td><td></td><td></td><td>ST</td><td>313</td><td>160600</td><td>12.22</td><td></td><td></td><td></td><td></td><td></td><td></td><td></td><td></td></t<>						ST	313	160600	12.22								
110       STACEY, MARIKA       01133       W       9       ST       315       165000       12.22       206.25       218.47       223.60       228.85       234.23       239.74       245.37       251.14         10108345       1.13       RATHBUN, D CRAIG-TRUSTEE       01133       W       9       ST       316       204700       12.22       255.86       268.09       274.39       280.84       287.44       294.19       301.11       308.18         10108346       1.13       AWAD, CASSIDY M.       01133       W       9       ST       316       204700       12.22       255.86       268.09       274.39       280.84       287.44       294.19       301.11       308.18         10108346       1.13       AWAD, CASSIDY M.       01133       W       9       ST       316       238700       12.22       298.38       310.59       317.89       325.36       333.01       340.83       348.84       357.04       310.83       348.84       357.04       316.83       340.84       357.04       316.83       316.59       316.59       317.89       325.36       333.01       340.83       348.84       357.04       326.37       316.83       340.83       346.84       357.04				01133	W 9			183600	12.22								
110       RATHBUN, D CRAIG-TRUSTEE       01133       W       9       ST       316       204700       12.22       255.88       268.09       274.39       280.84       287.44       294.19       301.11       308.18         10108346       1.13       AWAD, CASSIDY M.       01133       W       9       ST       317       204700       12.22       255.88       268.09       274.39       280.84       287.44       294.19       301.11       308.18         10108346       1.13       AWAD, CASSIDY M.       01133       W       9       ST       316       204700       12.22       255.88       268.09       274.39       280.84       287.44       294.19       301.11       308.18         10108347       1.13       SHEARER, MICHAEL R.       01133       W       9       ST       318       238700       12.22       298.38       310.59       317.89       325.36       333.01       340.83       348.84       357.04         10108348       1.13       APARTMENT 92 WATER STREET LLC       01133       W       9       ST       319       75600       12.22       94.50       106.72       109.22       111.79       114.42       117.11       119.86       222.04 <tr< td=""><td></td><td></td><td></td><td>01133</td><td></td><td>ST</td><td></td><td></td><td></td><td></td><td></td><td></td><td></td><td></td><td></td><td></td><td></td></tr<>				01133		ST											
10108346       1.13       AWAD, CASSIDY M.       01133       W       9       ST       317       204700       12.22       255.88       268.09       274.39       280.84       287.44       294.19       301.11       308.18         10108347       1.13       SHEARER, MICHAEL R.       01133       W       9       ST       318       238700       12.22       298.38       310.59       317.89       325.36       333.01       340.83       348.84       357.04         10108348       1.13       APARTMENT 92 WATER STREET LLC       01133       W       9       ST       319       75600       12.22       94.50       106.72       109.22       111.79       114.42       117.11       119.86       122.67         10108349       1.13       APARTMENT 92 WATER STREET LLC       01133       W       9       ST       320       155900       12.22       194.88       207.09       211.96       216.94       222.04       227.75       232.59       238.06         10108350       1.13       APARTMENT 92 WATER STREET LLC       01133       W       9       ST       321       75600       12.22       94.50       106.72       109.22       111.79       114.42       117.11       119.86 <td></td> <td></td> <td></td> <td>01133</td> <td></td> <td>ST</td> <td></td> <td>204700</td> <td></td> <td></td> <td></td> <td></td> <td></td> <td></td> <td></td> <td></td> <td></td>				01133		ST		204700									
1.13       SHEARER, MICHAEL R.       01133       W       9       ST       318       238700       12.22       298.38       310.59       317.89       325.36       333.01       340.83       348.84       357.04         10108347       1.13       APARTMENT 92 WATER STREET LLC       01133       W       9       ST       319       75600       12.22       94.50       106.72       109.22       111.79       114.42       117.11       119.86       122.67         10108349       1.13       MANCHIR, STEPHAN A.       01133       W       9       ST       320       155900       12.22       94.50       106.72       109.22       111.79       114.42       117.11       119.86       122.67         10108349       1.13       MANCHIR, STEPHAN A.       01133       W       9       ST       321       75600       12.22       94.50       106.72       109.22       111.79       114.42       117.11       119.86       122.67         10108350       1.13       APARTMENT 92 WATER STREET LLC       01133       W       9       ST       321       75600       12.22       94.50       106.72       109.22       111.79       114.42       117.11       119.86       122.67		1.13	AWAD, CASSIDY M.	01133			317										
10108348       1.13       APARTMENT 92 WATER STREET LLC       01133       W       9       ST       319       75600       12.22       94.50       106.72       109.22       111.79       114.42       111.11       119.66       122.67         10108349       1.13       MANCHIR, STEPHAN A.       01133       W       9       ST       320       155900       12.22       194.88       207.09       211.96       216.94       222.04       227.25       232.95       238.06         10108350       1.13       APARTMENT 92 WATER STREET LLC       01133       W       9       ST       321       75600       12.22       94.50       106.72       109.22       111.79       114.42       117.11       119.86       122.67         10108350       1.13       APARTMENT 92 WATER STREET LLC       01133       W       9       ST       321       75600       12.22       94.50       106.72       109.22       111.79       114.42       117.11       119.86       122.67         10108351       1.13       APARTMENT 92 WATER STREET LLC       01133       W       9       ST       322       75600       12.22       94.50       106.72       109.22       111.79       114.42       117.11       1		1.13	SHEARER, MICHAEL R.	01133	W 9	ST		238700									
1.13       MANCHIR, STEPHAN A.       01133       W       9       ST       320       155900       12.22       194.88       207.09       216.94       222.04       227.25       232.59       238.06         10108349       1.13       APARTMENT 92 WATER STREET LLC       01133       W       9       ST       321       75600       12.22       94.50       106.72       109.22       111.79       114.42       117.11       119.86       122.67         10108350       1.13       APARTMENT 92 WATER STREET LLC       01133       W       9       ST       322       75600       12.22       94.50       106.72       109.22       111.79       114.42       117.11       119.86       122.67         10108351       1.13       APARTMENT 92 WATER STREET LLC       01133       W       9       ST       322       75600       12.22       94.50       106.72       109.22       111.79       114.42       117.11       119.86       122.67         10108351       1.13       APARTMENT 92 WATER STREET LLC       01133       W       9       ST       322       75600       12.22       94.50       106.72       109.22       111.79       114.42       117.11       119.86       122.67		1.13	APARTMENT 92 WATER STREET LLC	01133	W 9	ST		75600									
1.13         APARTMENT 92 WATER STREET LLC         01133         W         9         ST         321         75600         12.22         94.50         106.72         109.22         111.79         114.42         117.11         119.86         122.67           10108350         1.13         APARTMENT 92 WATER STREET LLC         01133         W         9         ST         322         75600         12.22         94.50         106.72         109.22         111.79         114.42         117.11         119.86         122.67           10108351         1.13         APARTMENT 92 WATER STREET LLC         01133         W         9         ST         322         75600         12.22         94.50         106.72         109.22         111.79         114.42         117.11         119.86         122.67           10108351         1.13         APARTMENT 92 WATER STREET LLC         01133         W         9         ST         322         176.02         106.72         109.22         111.79         114.42         117.11         119.86         122.67           10108351         1.13         APARTMENT 92 WATER STREET LLC         01133         W         9         ST         322         176.02         188.47         192.89         197.43				01133	W 9												
10108351 1.13 APARTMENT 92 WATER STREET LLC 01133 W 9 ST 322 75600 12.22 94.50 106.72 109.22 111.79 114.42 117.11 119.86 122.67				01133	W 9	ST	321		f								
		1,13	APARTMENT 92 WATER STREET LLC	01133	W 9												
	10108352			01133	W 9	ST	323	141000	12.22	176.25	188.47	192.89	197.43	202.07	206.82	211.68	216.65

r					<u> </u>		004	00000	40.00	115.00	127,22	130.20	133,26	136.40	139.60	142.88	146.24
10108353			01133	W		ST	324	92000	12.22	115.00	221.59	226.80	232,13	237.58	243.17	248.88	254.73
10108354				w		ST	401	167500	12.22	209.38			318.68	326.17	333.84	341.68	349.71
10108355			01133	w		ST	402	233600	12.22	292.00	304.22	311.36			241,93	247.62	253,44
10108356	1.13		01133	w		ST	403	166600	12.22	208.25	220.47	225.65	230.95	236.38		259,41	265.51
10108357	1.13		01133	w		ST	404	175000	12.22	218.75	230.97	236.39	241.95	247.63	253.45		
10108358	1.13	SURIANO, MAUREEN ET AL	01133	w		ST	405	130000	12.22	162.50	174.72	178.82	183.02	187.32	191.73	196.23	200.84
10108359	1.13	MADTAZ PROPERTIES LLC	01133	w		ST	406	333200	12.22	416.50	428.72	438,79	449.10	459.66	470.46	481.51	492.83
10108360	1.13	DEBEEZ, LLC	01133	W	9	ST	407	168500	12.22	210.63	222.84	228,08	233.44	238.92	244.54	250,28	256.17
10108361	1.13	APARTMENT 92 WATER STREET LLC	01133	W	9	ST	408	78200	12.22	97.75	109.97	112.55	115.19	117.90	120.67	123.51	126.41
10108362	1.13	TXURSELF-CLE LLC	01133	W	9	ST	409	112800	12.22	141.00	153.22	156.82	160.50	164.27	168.13	172.08	176,13
10108363	1.13	CHASTEK, JONATHAN	01133	w	9	ST	410	233200	12.22	291.50	303.72	310.85	318.16	325.63	333.29	341.12	349.14
10108364	1.13	MANDAT, WENDY L.	01133	w	9	ST	411	160700	12.22	200.88	213.09	218.10	223.22	228.47	233.84	239.33	244.96
10108365	1.13	BEYER, JOSEPH D.	01133	w	9	ST	412	220500	12.22	275.63	287.84	294.60	301.53	308.61	315.87	323.29	330.89
10108366	1,13	PASS GO HOLDINGS, LLC	01133	w	9	ST	413	175000	12.22	218.75	230.97	236.39	241.95	247.63	253.45	259.41	265.51
10108367	1.13	BISHOP, ZACHARY E.	01133	w	9	ST	414	197000	12.22	246.25	258.47	264.54	270.76	277.12	283.63	290.30	297.12
10108368			01133	w	9	ST	415	223900	12.22	279.88	292.09	298.95	305.98	313.17	320.53	328.06	335.77
10108369			01133	w	9	ST	416	79500	12,22	99.38	111.59	114.21	116.90	119.64	122.46	125.33	128.28
10108370			01133	w		ST	417	79500	12.22	99.38	111.59	114.21	116.90	119.64	122.46	125.33	128.28
10108371			01133	w		ST	418	165400	12.22	206.75	218.97	224.11	229.38	234.77	240.29	245.93	251.71
10108372		TRUESDALE, STEPHEN L. AND TRUESDAL		w		ST	501	180900	12.22	226.13	238.34	243.94	249.67	255.54	261.55	267.69	273,98
10108373			01133	w		ST	502	244000	12.22	305.00	317.22	324.67	332,30	340.11	348.10	356.28	364.65
10108374			01133	w		ST	503	188000	12.22	235.00	247.22	253.02	258.97	265.06	271.29	277.66	284.19
10108375		1964 OHIO LLC	01133	w		ST	504	288100	12,22	360.13	372.34	381.09	390.05	399.21	408.59	418.20	428.02
10108376		PIPPIN, JOHN M.	01133	w		ST	505	190700	12.22	238.38	250,59	256.48	262.51	268.68	274.99	281.45	288.07
		PEZZANO, KARLEE O'CONNOR & STEWAR		w		ST	506	167000	12.22	208.75	220.97	226.16	231.47	236,91	242.48	248.18	254.01
10108377			01133	w		ST	507	135000	12.22	168,75	180.97	185,22	189,57	194.03	198.59	203,25	208.03
10108378			01133	w		ST	508	139900	12.22	174.88	187.09	191.49	195,99	200,59	205.31	210.13	215.07
10108379			01133	w		ST	601	212700	12.22	265.88	278.09	284.63	291.31	298.16	305.17	312.34	319.68
10108380		chanter of the second	01133	w		ST	602	186500	12.22	233.13	245.34	251,11	257,01	263.05	269,23	275.55	282,03
10108381	1.13		01133	W		ST	603	200000	12.22	250.00	262.22	268.38	274.68	281.14	287.75	294.51	301.43
10108382						ST	604	185000	12.22	231.25	243.47	249.19	255.04	261.04	267.17	273.45	279.88
10108383	1.13		01133	W		ST	605	167500	12.22	201.23	221.59	226.80	232.13	237.58	243.17	248.88	254,73
10108384			01133	W		ST	605	114700	12.22	143.38	155,59	159.25	162,99	166,82	170.74	174,75	178,86
10108385			01133	W			607	154700	12.22	193.38	205.59	210.42	215.37	220.43	225.61	230.91	236.34
10108386	1.13	GRAY STACY	01133	W		ST				199.25	203.33	216.42	210.07	226.73	232.05	237.51	243.09
10108387	1.13	NOLAN, MARK A.	01133	W		ST	608	159400	12.22 12.22	357.50	369.72	378,40	387.30	396.40	405,71	415.25	425.01
10108388	1.13	GUARDIANS TRANSPORTATION MANAGE		w		ST	701	286000			113.97	116.64	119.38	122.19	125.06	128.00	131.01
10108389	1.13		01133	w		ST	702	81400	12.22	101.75		116.77	119.52	122.13	125.20	128.14	131.15
10108390	1.13	APARTMENT 92 WATER STREET LLC	01133	w		ST	703	81500	12.22	101.88	114.09		119.52	122.32	125.20	128.14	131.15
10108391	1,13		01133	w		ST	704	81500	12.22	101.88	114.09	116.77	119.52	122.32	125.20	128.14	131.15
10108392	1.13		01133	W		ST	705	81500	12.22	101.88	114.09	116.77	119.52	122.32	125.20	128.70	131.73
10108393			01133	w		ST	706	81900	12.22	102.38	114.59	117.28		239.59	245.22	250,99	256.88
10108394	1.13	BELLINGER, SCOTT & BELLINGER, DAW		w		ST	707	169000	12.22	211.25	223.47	228.72	234.09	239.59	245.22	230.99	232,31
10108395	1.13	BENJAMIN, JONATHAN E.	01133	w		ST	708	151900	12.22	189.88	202.09	206.84	211.70		122.59	125.47	128.42
10108396	1.13	APARTMENT 92 WATER STREET LLC	01133	w		ST	709	79600	12.22	99.50	111.72	114.34	117.03	119.78	240.29	245.93	251.71
10108397	1.13	FERGUSON, TRAMPAS B.	01133	w	9	ST	710	165400	12.22	206.75	218.97	224.11	229.38	234.77		245.93	237.92
10108398	1.13	GOOD, CASEY	01133	w		ST	711	155800	12.22	194.75		211.83	216.81	221.90	227.12		265.65
10108399	1.13	BCD PROPERTIES INC	01133	W		ST	704	175100	12.22	218.88		236.52	242.08	247.77	253.59	259.55	11382.17
10109001	453	323 LAKESIDE LLC	0323		WEST LAK			4003600	4896.93	5004.50		10134.11	10372.27	10616.01	10865.49	11120.83	
10109002	348	STONE BLOCK 425 LLC	00425		LAKESIDE		1	5422800	3761.88	6778.50		10788.08	11041,60	11301.08	11566.65	11838.47	12116.67
10109003		THE CLOAK FACTORY CONDO	00615		LAKESIDE	AVE		0	0.00	0.00		0.00	0.00	0.00	0.00	0.00	0.00
10109005	198	MARSHALL ON 9TH LLC	01211	w		ST		3500000	2140.38	4375.00	·····	6668.49	6825.20	6985.59	7149.75	7317.77	7489.74
10109006			01239	w	9	ST		1600000	3334.89	2000.00	5334.89	5460.25	5588.57	5719.90	5854.32	5991.90	6132.71
10109007		1267 WEST 9TH STREET LLC.	1265-1267	W	9	ST		1028100	1740.41	1285.13	3025.54	3096.64	3169.41	3243.89	3320.12	3398.14	3478.00
10109010		WEST NINTH STREET REAL ESTATE, LLC	01281	w	9	ST		427200	223.77	534.00		775.57	793.80	812.45	831.55	851.09	871.09
10109011		SPOTH FAM LTD PART 1/4%	01285	w		ST		294600	231.33	368.25	599.58	613.67	628,10	642.86	657.96	673.43	689,25
10109012		1293 W 9TH LLC	01293	w		ST	1	750000	335.11	937.50	1272.61	1302.52	1333,13	1364.45	1396.52	1429.34	1462.93
LINGOIZ	31	1200 11 0111 220	1		1												

10109019           10109020           10109023           10109024           10109025	30.6 LK PENNINGTON UNITED LLC 284.6 SN WORTHINGTON HOLDINGS LLC 26.1 ST CLAIR RESTORATION 228 ST CLAIR RESTORATION LTD	01299	W S		ST AVE		419000 715000	330.79	523.75	854.54	874.62	895.17	916.21	937.74	959.78	982.33
10109019           10109020           10109023           10109024           10109025	26.1 ST CLAIR RESTORATION	*****		STCLAIR	AVE	1										
10109020           10109023           10109024           10109025						+		3076.53	893.75	3970.28	4063.58	4159.07	4256.81	4356.84	4459.23	4564.02
10109023 10109024 10109025		00700	· · · · ·		AVE		556400	282.14	695.50	977.64	1000.62	1024.13	1048.20	1072.83	1098.04	1123.85
10109024 10109025		00608-007			AVE	ļ	3543600	2464.68	4429.50	6894.18	7056.19	7222.01	7391.73	7565.44	7743.22	7925.19
10109025	224 WESTON PROPERTY INVESTMENTS	00380	++		AVE	ļ	1144100	2421.44	1430.13	3851.57	3942.08	4034.72	4129.53	4226.58	4325.90	4427.56
	265 WESTON PROPERTY INVESMENTS	00310			AVE	<u> </u>	1283100	2864.65	1603.88	4468.53	4573.54	4681.01	4791.02	4903.61	5018.84	5136.78
110100000	124.8 WESTON PROPERTY INVESTMENTS,	01292	w is		ST	ļ	1038300	1349.09	1297.88	2646.96	2709.17	2772.83	2837.99	2904.69	2972.95	3042.81
10109026	71.5 1280 W 3RD STREET LLC	01280	w a	3	ST		801400	772.92	1001.75	1774.67	1816.37	1859.05	1902.74	1947,46	1993.22	2040.06
10109027	193.4 MARISUPHAM, LLC	1264-1276	w 3	3	ST		2100000	2090.65	2625.00	4715.65	4826.47	4939.89	5055.98	5174.80	5296.40	5420.87
10109028	129.6 WESTON PROPERTY INVESTMENTS,		W 4	4	ST		676800	1400.98	846.00	2246.98	2299.78	2353.82	2409.14	2465.75	2523.70	2583.01
10109029	40 WESTON PROPERTY INVESTMENTS,	01292	w a	3	ST		159500	432.40	199.38	631.78	646.62	661.82	677.37	693.29	709.58	726.26
10109030	116 1223 WEST SIXTH LLC	01221-012	we	6	ST		1616300	1253.96	2020.38	3274.34	3351.28	3430.04	3510.64	3593,14	3677.58	3764.01
10109032	27.5 WEST FOURTH STREET REAL ESTATE, L	01278	W 4	ţ	ST		285000	297.28	356.25	653.53	668,88	684.60	700.69	717.16	734.01	751.26
10109035	66 1299 WEST 6TH PARKING LLC		We	3	ST		684100	713.46	855.13	1568.59	1605,45	1643.17	1681.79	1721.31	1761.76	1803.16
10109036	44 1299 WEST 6TH PARKING LLC	01285	We	3	ST		373100	475.64	466.38	942.02	964.15	986.81	1010.00	1033.73	1058.03	1082.89
10109037	47.8 1277 WEST SIXTH LLC	01277	w e	3	ST		414600	516.72	518.25	1034.97	1059.29	1084.18	1109.66	1135.74	1162.43	1189.75
10109038	47,5 1299 WEST 6TH PARKING LLC	01290	W 4	ŀ	ST		234900	513.48	293,63	807.10	826.07	845.48	865.35	885.68	906.50	927,80
10109039	68.3 GEORGE-FAINE ENTERPRISES LTD	1261-1265	wle	 }	ST		1029800	738,32	1287.25	2025,57	2073.17	2121.89	2171.76	2222.79	2275.03	2328,49
10109040	41.3 WHITE-CORT LTD	01261-012	wle		ST		275000	446.45	343.75	790.20	808.77	827.78	847.23	867.14	887.52	908.38
10109041	66.2 WHITE CORT LIMITED	01241	we		ST	<u> </u>	550000	715.62	687,50	1403,12	1436,10	1469,84	1504.38	1539.74	1575.92	1612.96
10109042	66.9 WHITE-CORT LIMITED	01235-012	i		ST		2819300	723.19	3524.13	4247.31	4347.13	4449,28	4553,84	4660,86	4770.39	4882.49
10109044	280 BRADLEY BUILDING CLEVELAND LLC	01210-012			ST		7474200	3026.80	9342.75	12369.55	12660.23	12957.75	13262.26	13573.92	13892.91	14219.39
	262.3 GREATER CLEVE REGIONAL TRANS	1240	wle		ST		3724500	2835,46	4655.63	7491,09	7667,13	7847,31	8031.72	8220,46	8413,64	8611,36
	140.3 1266 WEST 6TH STREET LLC.	1260-1272			ST		751100	1516.64	938,88	2455.52	2513.22	2572.28	2632.73	2694.60	2757.92	2822.74
10109048	99 WD DOWNTOWN LTD	1276-1282	++-		ST		1708100	1070.19	2135,13	3205.32	3280,64	3357.73	3436.64	3517.40	3600.06	3684.66
10109049	68,5 1296 WEST 6TH LLC	01296	we		ST		613300	740.49	766,63	1507,11	1542.53	1578.78	1615.88	1653.85	1692.72	1732.50
10109054	12 1267 WEST 9TH STREET LLC.	01230		OHNSON			9800	129.72	12.25	141.97	145.31	148.72	152.22	155.79	159.45	163.20
10109058		01299	we		ST		438000	713,46	547.50	1260.96	1290.59	1320.92	1351.96	1383.73	1416.25	1449.53
	66 1299 WEST 6TH PARKING LLC 129.5 WESTON PROPERTY INVESTMENTS	01233	w la		ST		1398200	1399.90	1747,75	3147.65	3221.61	3297.32	3374.81	3454,12	3535,29	3618.37
	0 WORTHINGTON YARDS LTD	01242		ST CLAIR			485100	0.00	606.38	606.38	620.62	635,21	650.14	665.42	681.05	697.06
10109061		711		AKESIDE			648900	40.00	811.13	851.12	871.12	891,59	912.55	933,99	955.94	978.41
10109062	3.7 GREATER CLEVELAND RTA	ŧ					1769800	40.00	2212.25	2650.06	2712.33	2776.07	2841.31	2908.08	2976.42	3046.37
10109064	40.5 S-I CLE DEVELOPMENT PARTNERS I, LLC		W S		ST					20846.08	21335.97	21837.36	22350.54	22875.78	23413.36	23963,57
	233.9 WORTHINGTON YARDS LTD	00725		OHNSON			14654100	2528.46 2609.10	18317.63	10984.10	11242.23	11506.42	11776.82	12053.58	12336.84	12626.75
	241.36 SN WORTHINGTON HOLDINGS, LLC	00836		N ST CLA			6700000		8375.00				736.55	753.86	771.58	789.71
10109301	5.12 GA 100, LLC	1303	W 6		ST	100	505300	55.35	631.63	686.97	703.12	719.64				
10109302	5.12 LSMJ V, LLC	500		VEST ST.		101	735000	55.35	918.75	974.10	996.99	1020.42	1044.40	1068.94	1094.06	1119.77
10109303	5.12 VLAXOS, LLC	408		VEST ST.			35800	55.35	44.75	100.10	102.45	104.86	107.32	109.84	112.42	115.07
10109304	5.12 BROCKMAN, THOMAS J. TRS.	00408		VEST ST.		105	35000	55.35	43.75	99.10	101.43	103.81	106.25	108.75	111.30	113.92
10109305	5.12 BEEJA, LLC				ST	110	304700	55.35	380.88	436.22	446.47	456.97	467.70	478.70	489.94	501.46
10109306	5.12 IONIANLLS, LLC	408		VEST ST.		120	175900	55.35	219.88	275.22	281.69	288.31	295.08	302.02	309.12	316.38
10109307	5.12 GA 130 ,LLC	408		VEST ST.		130	176700	55.35	220.88	276.22	282.71	289.36	296.16	303.12	310.24	317.53
10109308	5.12 SIMCOX, DAVID W. & JEANETTE W.	00408		VEST ST.		201	170100	55.35	212.63	267.97	274.27	280.71	287.31	294.06	300.97	308.05
10109309	5.12 MESSINA, ALFONSO	00408		VEST ST.		202	119800	55.35	149.75	205.10	209.92	214.85	219.90	225.07	230.36	235.77
10109310	5.12 DAVIES, TREVOR C.	00408	$ \rightarrow $	VEST ST.		203	142400	55.35	178.00	233.35	238,83	244.44	250.19	256.07	262.08	268.24
10109311	5.12 POSEA EL MUNDO ENTERPRISES, INC	00408	<u>ا</u>	VEST ST.	AVE	204	113500	55.35	141.88	197.22	201.86	206.60	211.46	216.42	221.51	226.72
10109312	5.12 PM PROPERTIES OF OHIO, LLC	00408		VEST ST.			135000	55.35	168.75	224.10	229,36	234,75	240.27	245.92	251.70	257.61
10109313	5.12 GRAND ARCADE 206, LLC	00408	V	VEST ST.	AVE	206	80000	55.35	100.00	155.35	159.00	162.73	166.56	170.47	174.48	178.58
10109314	5.12 KPG REAL ESTATE LLC	00408		VEST ST.		207	90800	55.35	113.50	168.85	172.82	176.88	181.03	185.29	189.64	194.10
10109315	5.12 408 W ST CLAIR PROPERTIES LLC	00408		VEST ST.		208	140000	55.35	175.00	230.35	235.76	241.30	246.97	252.78	258.72	264.80
10109316	5.12 MORRIS, GEOFFREY	00408	ν	VEST ST.	ST	209	<del>9</del> 4100	55.35	117.63	172.97	177.04	181.20	185.46	189.81	194.27	198.84
10109317	5.12 LSMJ3 LLC	00408	V	VEST ST.	ST	210	100000	55.35	125.00	180.35	184.59	188.92	193.36	197.91	202.56	207.32
10109318	5.12 GRAND ARCADE 200, LLC	408	V	VEST ST	ST	200	125000	55.35	156.25	211.60	216.57	221.66	226.87	232.20	237,66	243.24
10109319		00408		VEST ST.		212	102500	55.35	128.13	183.47	187.78	192.20	196.71	201.34	206.07	210.91
10109320		00408		VEST ST.		213	102500	55.35	128.13	183.47	187.78	192.20	196.71	201.34	206.07	210.91
10109321		00408		VEST ST.		214	159900	55.35	199.88	255.22	261.22	267.36	273.64	280.07	286.65	293.39
		00408		VEST ST		215	164800	55.35	206.00	261.35	267.49	273.77	280.21	286.79	293,53	300,43

10109323         5.12         BLICKENSDERFER, ALEXANDRIA STORM         00408         WEST ST. ST         216         110600         55.35         138.25         193.60         198.15         202.80         207.55           10109324         5.12         NORTON, MICHELE LYNETTE         00408         WEST ST. ST         217         144300         55.35         180.38         235.72         241.26         246.93         252.77           10109325         5.12         BOURNE, KEVIN         00408         WEST ST. AVE         218         73900         55.35         92.38         147.72         151.19         154.75         158.30		217.44 222.55
10109324 5.12 NORION, MICHELE LINETTE 04466 WEEP OF 10 210 11000 0010 01 20 11000 0010 01 10 10 10 10 10 10 10 10	200.07	
10109325 5 12 BOURNE KEVIN 00408 WEST ST. AVE 218 73900 55.35 92.38 147.72 151.19 154.75 158.3	400.44	264.75 270.97 165.91 169.81
10109326 5.12 VEVERKA, ASHLEIGH 00408 WEST ST. ST 219 97200 55.35 121.50 176.85 181.00 185.26 189.6		198.63 203.29
10109327 5.12 POPOVICH BNB LLC 00408 WEST ST. ST 220 108400 55.35 135.50 190.85 195.33 199.92 204.62		214.35 219.39
10109328 5.12 POPOVICH BNB LLC 00408 WEST ST. ST 221 108600 55.35 135.75 191.10 195.59 200.18 204.80		214.63 219.68
10109329 5.12 HERRICK, CHRISTINE M. 00408 WEST ST. AVE 222 97500 55.35 121.88 177.22 181.39 185.65 190.0		199.05 203.73
10109330 5.12 MCANDREW, EDWARD 00408 WEST ST. ST 223 102000 55.35 127.50 182.85 187.14 191.54 196.04		205.37 210.19
10109331 5.12 PIGNATIELLO, GARY R. & MADELINE & AR 00408 WEST ST. ST 224 99400 55.35 124.25 179.60 183.82 188.14 192.50		201.72 206.46
10109332 5.12 POTTS, RICHARD M. 00408 WEST ST. ST 225 57800 55.35 72.25 127.60 130.60 133.66 136.8		143.31 146.68
10109333 5.12 PROCHAZKA JIM 00408 WEST ST. ST 226 174500 55.35 218.13 273.47 279.90 286.48 293.2		307.15 314.37
10109334 5.12 CHEN, KIMBERLY C. 408 WEST ST 230 62300 55.35 77.88 133.22 136.35 139.56 142.84		149.63 153.15
10109335 5.12 GIACO, KAREN -TR & GIACO, MARK-TR 00408 WEST ST. ST 301 73500 55.35 91.88 147.22 150.68 154.22 157.84	5 161.56	165.35 169.24
10109336 5.12 GIACO, KAREN - TR & GIACO, MARK-TR 00408 WEST ST. ST 302 73300 55.35 91.63 146.97 150.43 153.96 157.50	161.28	165.07 168.95
10109337 5.12 GIACO, KAREN P. TRS. AND GIACO, MAR 00408 WEST ST. ST 303 120000 55.35 150.00 205.35 210.17 215.11 220.1	225.34	230.64 236.06
10109338 5.12 KPG REAL ESTATE LLC 00408 WEST ST. ST 304 105700 55.35 132.13 187.47 191.88 196.39 201.00	205.73	210.56 215.51
10109339 5.12 PM PROPERTIES OF OHIO, LLC 00408 WEST ST. ST 305 170000 55.35 212.50 267.85 274.14 280.58 287.14	3 293.93	300,83 307.90
10109340 5.12 HUNT, KYLE T 00408 WEST ST. ST 306 91900 55.35 114.88 170.22 174.22 178.32 182.5	186.80	191.19 195.68
10109341 5.12 HUNT, KYLE T 00408 WEST ST. ST 307 92100 55.35 115.13 170.47 174.48 178.58 182.70	8 187.07	191.47 195.97
10109342 5.12 OLEARY, ZINA CHANG 00408 WEST ST ST 308 103400 55.35 129.25 184.60 188.94 193.38 197.93		207,33 212.20
10109343 5.12 OLEARY, ZINA CHANG 00408 WEST ST. ST 310 102900 55.35 128.63 183.97 188.30 192.72 197.24	5 201.88	206,63 211.48
10109344 5.12 KTC PROPERTIES, LLC 00408 WEST ST. ST 309 55200 55.35 69.00 124.35 127.27 130.26 133.33	136.45	139.66 142.94
10109345 5.12 KTC PROPERTIES, LLC 00408 WEST ST. ST 311 55300 55.35 69.13 124.47 127.40 130.39 133.40	136.59	139,80 143.09
10109346 5.12 SEVERN, VINCENT 00408 WEST ST. ST 312 114200 55.35 142.75 198.10 202.75 207.52 212.30	217.39	222.49 227.72
10109347 5.12 VASANDANI, PARESH 00408 WEST ST. ST 313 144000 55.35 180.00 235.35 240.88 246.54 252.3	3 258.26	264.33 270.54
10109348 5.12 MILLER, MATT C AND MEREDITH L 00408 WEST ST. ST 314 115200 55.35 144.00 199.35 204.03 208.83 213.75	3 218.76	223.90 229.16
10109349 5.12 ROGERS, KRISTIN E. 00408 WEST ST ST 315 159000 55.35 198.75 254.10 260.07 266.18 272.4	4 278.84	285,39 292.10
10109350 5.12 VERMILLION LAKEFRONT RENTAL, LLC 00408 WEST ST. ST 316 90100 55.35 112.63 167.97 171.92 175.96 180.00	184.33	188.66 193.09
10109350 5.12 VERMILEION BIRLING LINE 00408 WEST ST. ST 317 227000 55.35 283.75 339.10 347.07 355.22 363.5	7 372.11	380.86 389.81
10109352 5.12 RINALDI, ANTHONY 00408 WEST ST. ST 318 112100 55.35 140.13 195.47 200.07 204.77 209.5	3 214.50	219.55 224.70
10109352 5.12 KINKES, KINGKI 200408 WEST ST. AVE 319 115400 55.35 144.25 199.60 204.29 209.09 214.0	219.03	224.18 229.45
10109353 5.12 DOD THOLE (N.C. 100, 100, 100, 100, 100, 100, 100, 100	4 219.58	224.74 230.02
10109355 5.12 METCALF, MATTHEW L. 00408 WEST ST. ST 321 125300 55.35 156.63 211.97 216.95 222.05 227.2	7 232.61	238.08 243.67
10109356 5.12 ZINGREBE, CHRISTOPHER & JANELLE R 00408 WEST ST. ST 322 136300 55.35 170.38 225.72 231.03 236.46 242.0	1 247.70	253.52 259.48
10109356 5.12 ZINGREBE, CHRISTOPHER & JANELLE R 00408 WEST ST. ST 323 139100 55.35 173.88 229.22 234.61 240.12 245.7	7 251.54	257.45 263.50
10109357 5.12 ZINGKEBE, CINKGTOT HEIKOGONEELE K 00408 WEST ST. ST 324 94900 55.35 118.63 173.97 178.06 182.24 186.5	3 190.91	195.40 199.99
10109358 5.12 MOEINENKO, JAMES & VALENCE 00408 WEST ST. ST 325 58000 55.35 72.50 127.85 130.85 133.93 137.0	7 140.30	143.59 146.97
10109339 3.12 WHELENIN 2010 2010 107 07 07 01 152500 55 35 191 88 247 22 253 03 258 98 265 0	5 271.29	277.67 284.19
10109380 3.12 GRAND ARCADE 401402, EEC 00100 10100 10100 10100 55 35 122 38 177 72 18190 186 17 190.5	5 195.03	199.61 204.30
10109382 3.12 REFIAN, DAVID 3. HOUTEL 00100 100 100 100 100 100 100 100 100	3 237.69	243.27 248.99
10109363 3.12 KOSTENDT, AKTION 00000 WEDT OT ALS 167000 55 35 208 75 264 10 270 30 276 66 283.1	6 289.81	296.62 303.59
10109364 5.12 CHEN, NIMBERLI C. 00406 WEST ST. 10 1405 06400 55 35 120 13 175 47 179 60 183.82 188.1	4 192.56	197.08 201.71
10109365 5.12[SOBOLE, IAN 00400 WEDTOT.] CT 100 00000 000 00 00 00 00 00 00 00 00 0	7 245.92	251.70 257.61
10109366 5.12 GARMENT DISTRICT COTTOTLEC 00406 WET CI. 101 101 101 101 101 101 101 101 101 10	6 210.80	215.75 220.82
10109367 5.12 TUCKER BUILDING & DESIGN, ELC. 00406 WIST OF 100 77800 55 35 97 25 152 60 156 18 159.85 163.6		171.39 175.42
10109368 5.12 DEMICHEL, CHRISTOPHER P& DEMICHELGOOD WEST ST. AVE 410 96100 55 35 120 13 175 47 179 60 183.82 188.1	4 192.56	197.08 201.71
10109369 5.12 REGAN, ROBERT & SUSAN 00400 FEB 101 101 101 101 101 101 101 101 101 10		199.89 204.59
10109370 5.12 ONK, JAMES J. & CAROLIN SDE 00403 WEST OT 1/12 126500 55.35 158.25 213.60 218.62 223.75 229.0	1 234.39	239.90 245.54
101093/1 5.12 KO, RICHARD G 00000 11201 01.012 112 112 112 112 112 112 112 112 112	1 206,55	211.40 216.37
10109372 5.12 KOPF, DONALD M& NANCE B 00408 WEST OT 0144 70200 55 35 99 13 154 47 158 10 161.82 165.6	2 169.51	173.50 177.57
10109373 5.12 HIGGINS, TIMOTHY P. & BEVERLET, LAOHOUNG WEST ST. 14 100000 55 35 216 00 271 35 277.72 284.25 290.9	3 297.77	304.76 311.93
10109374 5.12 GABRIELSEN, DEREK M. 00408 WEST SALVE 415 64400 55.35 80.50 135.85 139.04 142.31 145.6	5 149.07	152.58 156.16
10109375 5.12 LA HOMES LLC 00408 WEST SATAVE 410 04100 0000 000 000 000 000 000 000	4 319.58	327.09 334.77
10109376 5.12 KULICK, THOMAS M. & WENDY K. 00406 WEST ST ACT 405 76800 55.35 96.00 151.35 154.90 158.54 162.2	7 166.08	169.99 173.98
10109377 5.12 SMITH, MICHELLE MARIE & DAVID PAOL 00406 WEST ST. ST. 425 10000 55 35 138 63 193 97 198 53 203.20 207.9	7 212.86	217.86 222.98
10109378 5.12 HOUSTON, ALPHONSO 00408 WEST ST. ST 420 110500 00505 10050 10050 105500 10550 10550 10550 10550 10550 105500 10550 10550 105		174.90 179.01
10109379 5.12 BRUMMETT, TYLER P & LEWIS, BRIAN 00408 WEST ST. ST 501 80300 55.35 100.38 155.72 159.38 163.13 168.3		

10109380	5 12	JLP MANAGEMENT COMPANY, INC.	00408	1	WEST ST.	IST	502	67500	55,35	84,38	139.72	143.01	146.37	149.81	153.33	156,93	160.62
10109381		GAC 503 LLC	00408	†	WEST ST.		503	76800	55.35	96,00	151.35	154.90	158.54	162.27	166.08	169.99	173,98
10109382		SANDYS, CLINTON	00408	$\mathbf{t}$	WEST ST		504	109600	55.35	137.00	192.35	196.87	201.49	206.23	211.08	216.04	221.11
10109383	5.12		00408	+	WEST ST		505	119000	55.35	148.75	204,10	208.89	213.80	218.83	223.97	229.23	234.62
10109386		DWORKEN, PHILLIP S.	00408	+	WEST ST.		508	109400	55.35	136.75	192.10	196.61	201.23	205.96	210.80	215.75	220.82
10109387		TACCONE, LEAH	00408		WEST ST.		509	100000	55.35	125.00	180,35	184.59	188.92	193.36	197.91	202.56	207.32
10109388		DUBELKO, JAMES & ELLA	00408	-	WEST ST.		510	128000	55.35	160.00	215.35	220,41	225.59	230,89	236,31	241.87	247.55
10109389		WILDERSON, LESLIE RAND	00408	+	WEST ST.		511	115600	55,35	144.50	199.85	204.54	209,35	214.27	219.31	224.46	229.73
10109390		WEHMEYER, MARC A & ASHLEIGH D	00408	-	WEST ST.		601	80300	55.35	100.38	155.72	159.38	163.13	166.96	170.88	174.90	179.01
10109391		WEHMEYER, MARCA & ASHLEIGH D	00408	1	WEST ST.		602	80400	55.35	100,50	155.85	159.51	163.26	167.09	171.02	175.04	179.15
10109392		LEWIS, BRIAN	00408		WEST ST.		610	155300	55.35	194,13	249,47	255,33	261.34	267.48	273,76	280.20	286.78
10109392		WEHMEYER, MARC A & ASHLEIGH D	00408	+	WEST ST.		603	281700	55.35	352.13	407.47	417.05	426.85	436,88	447.15	457.65	468,41
10109393		BONITATI, ROBERT J	00408	+	WEST ST.		604	282000	55.35	352,50	407.85	417.43	427,24	437.28	447.56	458.08	468.84
			00408		WEST ST.	f	605	132000	55.35	165.00	220.35	225.53	230.83	236,25	241.80	247.48	253.30
10109395	5.12		00408	┼──	WEST ST.		606	122300	55.35	152.88	208.22	213.12	218.12	223.25	228.50	233.87	239.36
10109396			00408		WEST ST.		607	103000	55.35	132.33	184.10	188.42	192.85	197.38	202.02	206,77	211.63
10109397		VERMILLION LAKEFRONT RENTAL LLC				1	608	85400	55.35	106.75	162,10	165.91	169.81	173.80	177.88	182.06	186,34
10109398			00408 00408		WEST ST. WEST ST.	+	609	190500	55.35	238.13	293.47	300,37	307.43	314.65	322.05	329.61	337.36
10109399		MASTROIANNI, TODD & JENNIFER M.	00408		LAKESIDE	+	1009	1060500	40.00	1325.63	1365.62	1397.71	1430.56	1464.18	1498.59	1533.80	1569.85
10109400		701 LAKESIDE, LLC	00704					1654600	40.00	2068.25	2108,25	2157,79	2208.50	2260.40	2313.52	2367,89	2423.53
10109403		BRIGGS ROBERT W TRS	00701	1.01	LAKESIDE		402	299100	40.00	373.88	413.87	423.60	433,55	443.74	454.17	464.84	475.77
10109405			00701	1	LAKESIDE	4	402	470300	40.00	587.88	627.87	642.63	657.73	673.19	689.01	705.20	721.77
10109406			00701				502	349000	40.00	436.25	476.25	487,44	498.89	510.62	522.62	534,90	547,47
10109407		ZELKIND, EDIT A.	00701	–	WEST LAP			409100	40.00	511.38	551,37	564.33	577.59	591,16	605.06	619,28	633.83
10109408		SALOPEK, JULIE L. & MARK S.	00701	-	WEST LAP		503 601	555100	40.00	693.88	733.87	751.12	768.77	786.84	805.33	824.25	843.62
10109409		SHAPIRO, MARSHALL & ALANNA E. COOP		-	LAKESIDE		602	355000	40.00	443.75	483,75	495.12	506.75	518.66	530,85	543,32	556,09
10109410		BADRINATHAN, AVANTI & USHARANI	00701	+			602		40.00	543.25	583.25	596,95	610,98	625.34	640.04	655.08	670,47
10109411		HONAKER, ROBERT M. & WEEKES, MONI		┝	LAKESIDE		603	434600	40.00	461.25	501.25	513.03	525.08	537.42	550.05	562.98	576.21
10109412		QUIGGLE, RYAN C.	00701		LAKESIDE		005	369000	40.00	612.00	652.00	667.32	683.00	699.05	715.48	732.29	749,50
10109413		TOLBERT, ERIC & ELIZABETH R	00701		LAKESIDE		605	489600		643.75	683,75	699.82	716,26	733.09	750.32	767.95	786,00
10109414		COUGHLIN, TIMOTHY J.	00701		LAKESIDE	+		515000	40.00	531.63	571.62	585.06	598.80	612.88	627.28	642.02	657,11
10109415		OCRAN, YOOFI EFEOSA-TRUSTEE	00701	ļ	WEST LAP		607	425300	40.00	508.75	548.75	561.64	574.84	588.35	602.18	616.33	630.81
10109416		PARKER, DANIEL JTRUSTEE	00701		LAKESIDE		608	407000	40.00		533.87	546,42	559.26	572.40	585.85	599.62	613.71
10109417	3.7		00701		LAKESIDE			395100	40.00	493.88	713.62	730.39	747.56	765.12	783.10	801.51	820.34
10109418			00701	<u> </u>	LAKESIDE			538900	40.00	673.63		729.88	747.03	764.59	782.56	800.95	819.77
10109419		TINKOFF, GLEN & LAUREN	00701	┥	WEST LAP		701	538500	40.00	673.13	713.12	612,69	627.09	641.82	656.91	672.34	688.14
10109420		HORUS FALCON GROUP INC	00701		LAKESIDE			446900	40.00	558.63	598,62	583.90	597.63	611.67	626.04	640.76	655.81
10109421		MELLOW GLADE LLC	00701		LAKESIDE			424400	40.00	530.50	570.50		555.72	568,78	582.15	595.83	609.83
10109422		REHMAN, SAIF U. & SHAHZAD N.	00701		LAKESIDE			392400	40.00	490.50	530.50	542.96	643,19	658.31	673.78	689,61	705.82
10109423	3.7	STACKHOUSE, ANGELA	00701		LAKESIDE			459200	40.00	574.00	614.00	628.43			813.28	832.39	851.96
10109424		DHATT, ROOPA & RENU	00701	<b> </b>	LAKESIDE			560900	40.00	701.13	741.12	758.54	776.36	794.61	548.68	561.57	574.77
10109425	3.7	PENCE, MICHAEL A TRUSTEE	00701		WEST LA		707	368000	40.00	460.00	500.00	511.75	523.77	536.08 580.31	593.95	607,90	622.19
10109426		HABLITZEL, JAN E. TRS	00701	<b> </b>	LAKESIDE		708	401000	40.00	501.25	541.25	553.97	566.98	580.31	602.31	616,47	622.19
10109427	3.7	CHOI, HUMBERTO K. TRUSTEE	00701	_	WEST LA		709	407100	40.00	508.88	548.87	561.77	574.97	588.48 691.28	707.52	724.15	741.17
10109428		SNEVEL, REBECCA A.	00701	<b>_</b>	WEST LA	1	710	483800	40.00	604.75	644.75	659.90	675.41		858.00		898.80
10109429	3.7	THOMAS, SUMA A	00701	<b>_</b>	WEST LA		801	593500	40.00	741.88		800.25	819.05	838.30		878.16 599.06	613.14
10109430		SALOPEK, MARK & JULIE	00701	<b>_</b>	LAKESIDE			394700	40.00	493.38		545.91	558.74	571.87	585,30 602.86	617.03	631.53
10109431		ABELE, ADAM D. & JEANNINE M.	00701	1	LAKESIDE			407500	40.00	509.38		562.28	575.50	589.02	602.86 544.56	557.36	570.46
10109432		DEDINSKY, JOHN G JR	00701	1	LAKESIDE			365000	40.00	456.25		507.91	519.84	532.06		788.59	807.12
10109433		WNEK, GARY E. & MARIA D.	00701	<u> </u>	WEST LAI			529700	40.00	662.13		718.62	735.51	752.79	770.48	788.59	788.87
10109434	3.7	HIGGINS, TIMOTHY & BEVERLEY, LAURE		<b>_</b>	WEST LA			517000	40.00			702.37	718.88	735.77	753.06		577,64
10109435	3.7	STAKES PROPERTIES LLC	00701		WEST LA			370000	40.00	462.50		514.31	526.39	538.76	551.42	564.38	611.12
10109436	3.7	ERLE, ULRICH	00701	<b>_</b>	WEST LA		And in case of the local division of the loc	393300	40.00	491.63		544.12	556.90	569.99	583.38	597.09	477.06
10109437	3.7	WALDEN HEALTHCARE, LLC.	00701		WEST LA			300000	40.00	375.00		424.75	434.73	444.95	455.40	466.11	740.59
10109438	3.7	DEFREITAS, PETER	00701	<b>_</b>	WEST LAI			483400	40.00	604.25		659.39	674.88	690.74	706.97	723.59	725.22
10109439	3.7	STEELMEN LLC	00701	_	WEST LAI			472700	40.00	590.88		645.70	660.87	676.40	692.30	708.57	649.20
10109440	3.7	JIANNUZZI, ANTHONY	00701		WEST LAI	AVE	902	419800	40.00	524.75	564.75	578.02	591.60	605.50	619.73	634.30	649.20

rr				<b></b>		1	1		(0.00)	550.05	502.05	007.40	601 46	636,06	651,01	666,31	681,97
10109441			00701		WEST LAP		903	442600	40.00	553.25	593.25	607.19	621.46 532.94	545,46	558,28	571.40	584,83
10109442			00701		WEST LAP			375000	40.00	468.75	508.75	520.70 769.16	787.23	805.73	824.67	844.05	863,88
10109443			00701		WEST LAP		905	569200	40.00	711.50	751.50		851.26	871,27	891.74	912,70	934,15
10109444			00701	$\rightarrow$	WEST LAP		906	618100	40.00	772.63	812.62	831.72	636,52	651.47	666.78	682.45	698,49
10109445			00701		WEST LAP		907	454100	40.00	567.63	607.62	621.90				660,55	676.07
10109446			00701		LAKESIDE			438500	40.00	548.13	588.12	601.94	616.09	630.57	645.38		
10109447			00701		WEST LAP		909	451400	40.00	564.25	604.25	618.45	632.98	647.86	663.08	678.66	694.61
10109448			00701		WEST LAP		910	516400	40.00	645.50	685,50	701.61	718.09	734.97	752.24	769.92	788.01
10109449		EONARD, JOSEPH T. & LEONARD, JESS			WEST LAP		1001	675000	40.00	843.75	883.75	904.52	925.77	947.53	969.79	992.58	1015.91
10109450			00701		WEST LAP		1002	375000	40.00	468.75	508.75	520.70	532.94	545.46	558.28	571.40	584.83
10109451	3.7 K		00701		WEST LAP		1003	417000	40.00	521.25	561.25	574.44	587.94	601.75	615.89	630.37	645.18
10109452	3.7 V		00701		WEST LAP		1004	455300	40.00	569.13	609.12	623,44	638.09	653.08	668.43	684.14	700,21
10109453	3.7 E	DGELL , JOSHUA D.	00701		WEST LAP		1005	560000	40.00	700.00	740.00	757.39	775,19	793.40	812.05	831.13	850.66
10109454	3.7 V	VITT JR., BENJAMIN A. & KAREN A. CO-TI	00701		WEST LAP	AVE	1006	626100	40.00	782.63	822.62	841.95	861.74	881.99	902.72	923.93	945.64
10109455	3.7 🗆	DIVINCENZO, EUGENE M. AND NASTASI,	00701		WEST LAP	AVE	1007	413900	40.00	517.38	557.37	570.47	583.88	597.60	611.64	626.01	640.73
10109456	3.7 C	CHAMOUN, FADY F.	00701		WEST LAP	AVE	1008	375000	40.00	468.75	508.75	520.70	532.94	545.46	558.28	571.40	584.83
10109457	3.7 G	GREEN, JOSHUA	00701		WEST LAP	AVE	1009	359900	40.00	449.88	489.87	501.38	513.17	525.23	537.57	550.20	563.13
10109458	3.7 P	PRICE, DIANA & DOOLEY, PATRICK J TRS	00701		WEST LAP	AVE	1010	675000	40.00	843.75	883.75	904.52	925.77	947.53	969.79	992.58	1015.91
10109459	3.7 G	GERARDO, ERNESTO A., TRS.	00701		WEST LAP	AVE	1101	576500	40.00	720.63	760.62	778.50	796.79	815.52	834.68	854.30	874.37
10109460	3.7 C	DBLONSKY, JOEL	00701		WEST LAP	AVE	1102	404400	40.00	505,50	545.50	558.32	571.44	584.87	598.61	612.68	627.07
10109461	3.7 F	ISCHER, JACOB A	00701		LAKESIDE	AVE	1103	465500	40.00	581.88	621.87	636.49	651.44	666.75	682.42	698.46	714.87
10109462	3.7 H	IGGINS, TIMOTHY P. & BEVERLEY, LAUR	00701		WEST LAP	AVE	1104	430800	40.00	538.50	578.50	592.09	606.01	620.25	634.82	649.74	665.01
10109463	3.7 N	IYERS, JAMES M (CO TRS)	00701		WEST LAP	AVE	1105	461100	40.00	576.38	616.37	630.86	645.68	660.86	676.39	692.28	708.55
10109464	3.7 S	KOVSGAARD , JON & CHRISTINA	00701		LAKESIDE	AVE		587100	40.00	733.88	773.87	792.06	810.67	829.72	849.22	869.18	889,60
10109465	3.7 F	ENOGLIO, BILL	00701		LAKESIDE	AVE	1107	358500	40.00	448.13	488.12	499.59	511.33	523.35	535.65	548.24	561.12
10109466	3.7 L	OVE, ALLAN S. TRUSTEE	00701		WEST LAP	AVE	1108	414700	40.00	518.38	558.37	571.49	584.92	598.67	612.74	627.14	641.88
10109467	3.7 L	OVE, ALLAN S. TRUSTEE	00701		WEST LAP	AVE	1109	369400	40.00	461.75	501,75	513.54	525,61	537.96	550.60	563.54	576,78
10109468	3.7 B	BROWN, FRANK	00701		WEST LAP	AVE	1110	517000	40.00	646.25	686.25	702.37	718.88	735,77	753.06	770.76	788.87
10109469	3.7 S	SOBERAY, MARK	00701		LAKESIDE	AVE		1100000	40.00	1375.00	1415.00	1448.25	1482.28	1517.12	1552.77	1589,26	1626.61
10109470	3.7 N	MAHER, DAVID	00701		LAKESIDE	AVE	1202	945100	40.00	1181.38	1221.37	1250.07	1279.45	1309.52	1340.29	1371.79	1404.03
10109471	3.7 N	MINOFF, ALICJA	00701		LAKESIDE	AVE		1485200	40.00	1856.50	1896.50	1941.06	1986.68	2033.37	2081.15	2130.06	2180.11
10109472	3.7 N	MYERS, JAMES M. & MYERS, JOSEPHINE	00701		WEST LAP	AVE	PH 1	1115800	40.00	1394.75	1434.75	1468.46	1502.97	1538.29	1574.44	1611.44	1649.31
10109473			00701		LAKESIDE	AVE	1205	900200	40.00	1125.25	1165.25	1192.63	1220.66	1249.34	1278.70	1308.75	1339.51
10109474	3.7 5	SOBERAY, MARK	00701		LAKESIDE	AVE		990000	40.00	1237.50	1277.50	1307.52	1338.24	1369.69	1401.88	1434.83	1468.54
10109475			00701		LAKESIDE	AVE		1200000	40.00	1500.00	1540.00	1576.19	1613.23	1651.14	1689.94	1729.65	1770.30
10109476			00701		LAKESIDE	AVE	1	1055600	40.00	1319.50	1359.50	1391.45	1424.14	1457.61	1491.87	1526.92	1562,81
10109477			00701		LAKESIDE	AVE	1	720000	40.00	900.00	940.00	962.09	984.70	1007.84	1031.52	1055.76	1080.57
10109478			00701	+	WEST LA		PH3	1132000	40.00	1415.00	1455.00	1489.19	1524.19	1560.00	1596.66	1634.19	1672.59
10109479			00701		LAKESIDE	+	1	1101600	40.00	1377.00	1417.00	1450.30	1484.38	1519.26	1554.96	1591.51	1628.91
10109480			00701		LAKESIDE	-		751100	40.00	938.88	978.87	1001.88	1025.42	1049.52	1074.18	1099.42	1125.26
10109481			00701		LAKESIDE	AVE	1307	596200	40.00	745.25	785.25	803.70	822.59	841.92	861.70	881.95	902.68
10109482			00701		LAKESIDE	AVE	401	416000	40.00	520.00	560.00	573.16	586.63	600.41	614.52	628.96	643.74
10109483			01260	w	4	ST	101	1200	79.89	1.50	81.39	83,30	85.26	87.26	89,31	91.41	93.56
10109484				w	4	ST	201	434400	79.89	543.00	622.89	637.52	652.51	667.84	683.53	699.60	716.04
10109485				w		ST	301	454500	79.89	568.13	648.01	663.24	678.83	694.78	711.10	727.82	744.92
10109485				w		ST	401	386000	79.89	482,50	562.39	575.60	589,13	602.97	617.14	631.65	646.49
10109486				w		ST	402	284100	79.89	355.13	435.01	445.23	455.70	466.41	477.37	488.58	500.07
10109487				w		ST	403	325000	79.89	406.25	486.14	497.56	509.25	521.22	533.47	546.01	558.84
10109488				w		ST	404	329000	79.89	411.25	491.14	502.68	514.49	526,58	538.96	551.62	564.58
10109489				w		ST	501	461900	79.89	577.38	657.26	672.71	688.52	704.70	721.26	738.21	755.55
10109490				w		ST	601	284800	79,89	356.00		446.13	456.61	467.34	478.33	489.57	501.07
		DSTROWSKE, JOSEPH M. AND OSTROWS		w		ST	602	375000	79.89	468.75	548.64	561.53	574,72	588.23	602.05	616,20	630,68
10109492				w		ST	603	350000	79.89	437.50	517.39	529.54	541.99	554,73	567.76	581.10	594.76
10109493				w		ST	302	229400	79.89	286.75	366.64	375.25	384.07	393.10	402.33	411.79	421.47
10109494				w		ST	303	309000	79.89	386.25		477.09	488.30	499.78	511.52	523.54	535.85
10109495		RAMADAN, RANEIA AND TUBBS, KRISTEN		w		ST	304	282500	79.89	353.13		443.19	453.60	464.26	475.17	486.34	497.77
10109496	7.39	KAMADAN, KANEIA AND TUBBS, KRISTEN	01200	1 * *	7	191	1004		,								

r			T 1.			1.00		(0.00)	100 50	440.50	450.00	400 54	474.42	485,58	496.99	508.67
10109497	3.7 MORRISON, ALEC P & SANDRA K	00701	++	LAKESIDE		403	322000	40.00	402.50	442.50	452.90	463.54	474.43	500.76	512.53	524,57
10109500	3.43 VENESILE, SUZANNE MARIE	00635	++-	LAKESIDE		100	335400	37.08	419.25	456.33	467.05	478.03	489.26		435.87	446.11
10109502	3.43 AFJF REALTY, LLC	00635	+ +	LAKESIDE		201	280800	37.08	351.00	388.08	397.20	406.53	416.09	425.86		
10109503	3.43 AFJF REALTY, LLC	00635	++	LAKESIDE		202	59200	37.08	74.00	111.08	113.69	116.36	119.09	121.89	124.76	127.69 590,24
10109504	3.43 O'BOYLE, DANIEL & O'BOYLE, JULIE	00635		W LAKESI		203	381100	37.08	476.38	513.45	525.52	537.87	550.51	563.45	576.69	
10109506	3.43 BORK, DEBORA J.	00635		WEST LA		301	560600	37.08	700.75	737.83	755.17	772.91	791.08	809.67	828.69	848.17
10109507	3.43 PYROS, TONY	00635	++	WEST LA		302	371500	37.08	464.38	501.45	513,24	525.30	537.64	550.28	563.21	576.44
10109508	3.43 ROGERS, JAMES H. & SUSAN TRYON	00635	-	W LAKESI		303	375000	37.08	468.75	505.83	517.72	529.88	542.33	555.08	568,12	581.47
10109509	3.43 COURY, ROBERT F.	00635	++	WEST LAI		304	395600	37.08	494.50	531.58	544.07	556.86	569.94	583.34	597.04	611.07
10109510	3.43 HERNANDEZ-PEREZ, JOANY R.	00635		WEST LAP		305	359200	37.08	449.00	486.08	497.50	509.19	521.16	533.41	545.94	558.77
10109511	3.43 SABATH, STEVEN & SHARON	00635	++	WEST LAP		401	515700	37.08	644.63	681.70	697.72	714.12	730.90	748.08	765.66	783.65
10109512	3.43 HAAS, ALEC	00635	-	W LAKESI		402	205200	37.08	256.50	293.58	300.48	307.54	314.77	322.16	329,73	337.48
10109513	3.43 DURHAM, LAURYN B.	00635	<u> </u>	WEST LAP	<b>∮</b> AVE	403	315600	37.08	394.50	431.58	441.72	452.10	462.73	473.60	484.73	496.12
10109514	3.43 DICKINSON, JOHN & DICKINSON, SHANT	00635	1	W LAKESI	AVE	404	392400	37,08	490,50	527.58	539.98	552.67	565.65	578.95	592.55	606.48
10109515	3.43 VOGLER II, EDWARD & VOGLER, DEBRA	00635		WEST LAP	AVE	405	367500	37.08	459.38	496.45	508.12	520.06	532.28	544.79	557.59	570.70
10109516	3.43 KENNEDY, JACQUELINE WYNN	00635		W LAKESI	AVE	406	416700	37.08	520.88	557.95	571.07	584.49	598.22	612.28	626.67	641.39
10109517	3.43 BROADBENT, PAUL W. TRUSTEE ET AL	00635	<u> </u>	WEST LAP	AVE	501	509400	37.08	636,75	673.83	689.66	705.87	722.46	739.44	756.81	774.60
10109518	3.43 BROADBENT, PAUL W. TRUSTEE ET AL	00635		WEST LAP	AVE	502	269000	37.08	336.25	373.33	382.10	391.08	400.27	409.68	419.31	429.16
10109519	3.43 PRITCHARD, THOMAS AND PRITCHARD,	00635		WEST LAP	AVE	503	232900	37.08	291.13	328.20	335.92	343.81	351.89	360.16	368.62	377.29
10109520	3.43 NADIAK, ALEX D.	00635	<u> </u>	WEST LAP	AVE	504	422400	37.08	528.00	565.08	578.36	591.95	605.86	620.10	634.67	649.58
10109521	3.43 AE HOLDINGS LLC	00635		WEST LAP	AVE	505	449300	37.08	561.63	598.70	612.77	627.17	641.91	657.00	672.44	688.24
10109522	3.43 SEDLAK, LAUREN & MURPHY, MATTHEW	00635	1	WEST LAP	AVE	506	441000	37.08	551.25	588.33	602.15	616.30	630.79	645.61	660.78	676.31
10109524	3.43 CORNELL, AARON & NIXON, SUNNY	00635		W LAKESI	AVE	601	773500	37.08	966.88	1003.95	1027.55	1051,69	1076.41	1101.70	1127.59	1154.09
10109525	3.43 KRONENBERG, JACOB A & BELOVICH, BA	00635		W LAKESI	AVE	605	505800	37.08	632.25	669.33	685.06	701.16	717.63	734.50	751.76	769.42
10109526	3.43 KOMAR, MARK K. & ELIZABETH V.	00635		W LAKESI	AVE	606	630000	37.08	787.50	824.58	843.96	863.79	884.09	904.86	926.13	947.89
10109527	7.39 LOJEK, SEAN	01260		LAKESIDE	AVE	604	439700	79.89	549.63	629,51	644.30	659.45	674.94	690.80	707.04	723.65
10109528	7.39 BELL, BENJAMIN	01260	W 4	4	ST	502	325800	79.89	407,25	487.14	498.58	510.30	522.29	534.57	547.13	559.99
10109529	7.39 1260 W 4TH LLC	01260	W	4	ST	503	290000	79.89	362.50	442.39	452.78	463.42	474.31	485.46	496.87	508.54
10109530	7.39 CALLENS EDDY R.	01260	W	4	ST	504	285000	79.89	356.25	436.14	446.39	456.88	467.61	478.60	489.85	501.36
10109533	3.43 AFJF REALTY, LLC	00635	ļ	W LAKESI	AVE	204A	367800	37.08	459.75	496.83	508.50	520,45	532.68	545.20	558.01	571.13
10109534	3.43 AFJF REALTY, LLC	00635	ļ	W LAKESI	AVE	205A	286700	37.08	358.38	395.45	404.75	414.26	423.99	433.96	444.15	454.59
10109535	3.43 635 WEST LAKESIDE CLOAK FACTORY LL	00635	W	LAKESIDE	AVE	126-/	191700	37.08	239.63	276.70	283.21	289.86	296.67	303.64	310.78	318.08
10109536	3.43 KIM, NAM	00635	W	LAKESIDE	AVE	600	1078400	37.08	1348.00	1385.08	1417.63	1450.94	1485.04	1519.94	1555.66	1592.21
10109537	3.43 HIBBARD II, JOSEPH ROSS	00635	W	LAKESIDE	AVE	602	271500	37.08	339,38	376.45	385.30	394.35	403.62	413.11	422.81	432.75
10109538	5.12 WRIGHT, KYLE & JESSICA-ETAL	00408	W	ST CLAIR	AVE	507	248700	55.35	310.88	366.22	374.83	383.64	392.65	401.88	411.32	420.99
10109539	3.43 TJOTJOS, ANDREAS	00635	W	LAKESIDE	AVE	101	330000	37.08	412.50	449.58	460,14	470.96	482.02	493.35	504.95	516.81
10109540	3.43 GLAVAC, KEITH L.	00635	W	LAKESIDE	AVE	102	306000	37.08	382.50	419.58	429.44	439.53	449.86	460.43	471.25	482.33
10109541	3.43 GUS GEORGALIS TRUSTEE	00635	W	LAKESIDE	AVE	104	129300	37.08	161.63	198,70	203.37	208.15	213.04	218.05	223.17	228.42
10110001	126.8 1350 W III, LLC	01350	W :	зW	ST		3375000	1370.71	4218.75	5589.46	5720.81	5855,25	5992.85	6133.68	6277.82	6425.35
10110019	149 820 COMPANY LLC	00820	ľ	WEST SU	AVE		2040300	1610.69	2550.38	4161.07	4258.85	4358.93	4461.37	4566.21	4673.52	4783.34
10110020	158.5 1415 HILLIARD, LLC	01415	W	9	ST		2607800	1713.39	3259.75	4973.14	5090.00	5209.62	5332.04	5457.35	5585.60	5716.86
10110021	168.5 WEST 9TH STREET PARKING, LLC	01397	W	9	ST		1835300	1821.49	2294.13	4115.61	4212.33	4311.32	4412.63	4516.33	4622.46	4731.09
10110022	72 WEST 9TH STREET PARKING, LLC	01391	W	9	ST		1467000	778.32	1833.75	2612.07	2673.45	2736.28	2800.58	2866.40	2933.76	3002.70
10110023	243.5 WEST 9TH STREET PARKING, LLC	01369-138	W	9	ST		1488000	2632.24	1860.00	4492.24	4597.80	4705.85	4816.44	4929.62	5045.47	5164.04
10110024	49.1 WEST 9TH STREET PARKING, LLC	00733		ST CLAIR	AVE		587700	530.77	734.63	1265.40	1295.13	1325.57	1356.72	1388.60	1421.23	1454.63
10110025	39 WEST 9TH STREET PARKING, LLC	00725		ST CLAIR	AVE		469000	421.59	586.25	1007.84	1031.52	1055.77	1080.58	1105,97	1131.96	1158.56
10110026	66 WEST 9TH STREET PARKING, LLC	00715	_	ST CLAIR			840700	713.46	1050.88	1764.34	1805.80	1848.23	1891.67	1936.12	1981.62	2028.19
10110027	132 WEST 9TH STREET PARKING, LLC	00701		ST CLAIR			2079700	1426.92	2599.63	4026.55	4121.17	4218.02	4317.14	4418.59	4522.43	4628.71
10110028	66 623 W ST CLAIR AVENUE LLC	00623-631		WEST ST			1027700	713,46	1284.63	1998.09	2045.04	2093.10	2142.29	2192.63	2244.16	2296.89
10110029	296.9 1352 W 6TH ST LTD & 1352 WEST SIXTH 5	01352-013	w	6	ST		2200000	3209.49	2750.00	5959.49	6099.54	6242.88	6389.58	6539.74	6693.42	6850.72
10110038	202.7 V-6 STREET, LTD	01400	w		ST		2000000	2191.19	2500.00	4691.19	4801.43	4914.26	5029.75	5147.95	5268.92	5392.74
10110039	40.3 FRANFORT & SIXTH, LLC	00620		FRANKFO			472600	435.64	590.75	1026,39	1050.51	1075.20	1100.47	1126.33	1152.80	1179.89
10110039	46 WEST 9TH STREET PARKING, LLC		++	FRANKFO			831200	497.26	1039.00	1536.26	1572.36	1609.31	1647.13	1685.84	1725.46	1766.00
10110040	283 BOGOMOLNY, RICHARD TRUSTEE	01439-014			ST		1353500	3059.23	1691.88	4751.11	4862.76	4977.03	5093.99	5213.70	5336.22	5461.62
10110041	77.2 FRANKFORT COURT ASSOCIATES LLC	1		FRANKFO			953400	834.53	1191.75	2026.28	2073.90	2122.64	2172.52	2223.57	2275.83	2329.31
10110042	0 WEST 9TH STREET PARKING, LLC		_	FRANKFO			267900		334,88	334.88	342.74	350.80	359.04	367.48	376.12	384.95
			<u>,                                     </u>					A	• • • • • • • • • • • • • • • • • • • •							

			r		· ····	,		r						00700 07	04004 74	04704 00
10110063	798.2 ROCKEFELLER BUILDING ASSOC.,	00614		SUPERIOF	AVE		8255700	8628.54	10319.63	18948,17	19393.45	19849.19	20315.65	20793.07	21281.71	21781.83
10110064	62.3 ROCKEFELLER BUILDING ASSOC.,	00621		FRANKFO	AVE		952000	673.46	1190.00	1863.46	1907.25	1952.07	1997.95	2044.90	2092.96	2142.14
10110067	138.98 PERRY PAYNE, LTD	00740	w	SUPERIOF	AVE		8061600	1502.37	10077.00	11579.37	11851.49	12130.00	12415.05	12706.81	13005.42	13311.05
10110068	865.67 THE SHERWIN-WILLIAMS COMPANY		W	6TH	ST		10607400	9357.89	13259.25	22617.14	23148.65	23692.64	24249.42	24819.28	25402.53	25999.49
10110069	540.67 W3ST LL I LLC & WEST LL II LLC		W	3RD	ST		10518600	5844.64	13148.25	18992.89	19439.23	19896.05	20363.60	20842.15	21331.94	21833.24
10110070	682.25 THE SHERWIN-WILLIAMS COMPANY		W	6TH	ST		8487200	7375.12	10609.00	17984.12	18406.75	18839.31	19282.03	19735.16	20198.94	20673.61
10110071	753.84 W3ST LL I LLC & WEST LL II LLC		W	3RD	ST		10014500	8149.01	12518.13	20667.14	21152.81	21649.90	22158.68	22679.41	23212.37	23757.86
10111003	872,48 CITY OF CLEVELAND			MAIN	AVE		1000	9431.51	1.25	9432.76	9654.43	9881.31	10113.52	10351.19	10594,44	10843.41
10111004	1365.43 AP 1155 W 11TH PROPERTY, LLC	01016		MAIN	ST		6100000	14760.30	7625.00	22385.30	22911.35	23449.77	24000.84	24564.86	25142.13	25732.97
10111014	0 FLATS EAST PHASE 2 LLC	00996	++		AVE		1145900	0.00	1432.38	1432.38	1466.04	1500.49	1535.75	1571.84	1608.78	1646.58
10111015	1173.65 CITY OF CLEVELAND, OHIO	1036-1106	_	OLD RIVER			1733500	12687.16	2166,88	14854.03	15203,10	15560.37	15926.04	16300.30	16683.36	17075.42
10111016	89.38 CLEVELAND-CUYAHOGA COUNTY PORT				AVE		4486500	966.20	5608,13	6574.32	6728.82	6886.95	7048.79	7214.44	7383.98	7557.50
	168.4 FLATS EAST PHASE 2 LLC	1056		OLD RIVE			2253800	1820.40	2817,25	4637.65	4746.64	4858,18	4972,35	5089.20	5208,80	5331,21
10111017		1030	+		AVE		6056400	13523.85	67586.56	81110.41	83016.51	84967,39	86964,13	89007.78	91099.47	93240.30
10111301	1251.05 FLATS EAST BUILDING 4 LLC		+		AVE		2327700		see 10111301	0.00	0.00	0.00	0.00	0.00	0.00	0.00
10111302	0 FLATS EAST BUILDING 4 LLC		$\left  \right $						see 10111301	0.00	0.00	0.00	0.00	0.00	0.00	0.00
10111303	0 FLATS EAST BUILDING 4 LLC		+		AVE		3761500			0.00	0.00	0.00	0.00	0.00	0.00	0.00
10111304	0 FLATS EAST BUILDING 4 LLC		╀╌┦		AVE		2000		see 10111301	0.00	0.00	0.00	0.00	0.00	0.00	0.00
10111305	0 FLATS EAST BUILDING 4 LLC	ļ	╀──┦	FRONT	AVE		2000		see 10111301		0.00	0.00	0.00	0.00	0.00	0.00
10111306	0 FLATS EAST BUILDING 4 LLC		+		AVE		2000		see 10111301	0.00		0.00	0.00	0.00	0.00	0.00
10111307	0 FLATS EAST BUILDING 4 LLC		<b>_</b>		AVE		2000		see 10111301	0.00	0.00		0.00	0.00	0.00	0.00
10111308	0 FLATS EAST BUILDING 4 LLC		-		AVE		2000		see 10111301	0.00	0.00	0.00		0.00	0.00	0.00
10111309	0 FLATS EAST BUILDING 4 LLC				AVE		2000		see 10111301	0.00	0.00	0.00	0.00		0.00	0.00
10111310	0 FLATS EAST BUILDING 4 LLC	01055	++	OLD RIVER			4266500		see 10111301	0.00	0.00	0.00	0.00	0.00		
10111311	0 FLATS EAST BUILDING 4 LLC				AVE		925200		see 10111301	0.00	0.00	0.00	0.00	0.00	0.00	0.00
10111312	0 FLATS EAST BUILDING 4 LLC	01055		OLD RIVER	RD		40789200		see 10111301	0.00	0.00	0.00	0.00	0.00	0.00	0.00
10111313	0 FLATS EAST BUILDING 4 LLC			FRONT	AVE		11000	0.00	13.75	13.75	14.07	14.40	14.74	15.09	15.44	15.81
10112001	306 CLEVELAND-CUYAHOGA COUNTY PORT	01100	w	9	ST		2716300	3307.86	3395.38	6703.24	6860,76	7021.99	7187.01	7355,90	7528,76	7705.69
10112003	286.7 MCSWEENEY FAMILY, L.L.C	01138	W	9	ST		1616600	3099.23	2020.75	5119.98	5240.30	5363.44	5489.48	5618.49	5750.52	5885.66
10112004	496.78 FED/MAIN STREET LLC	00960		MAIN	ST		1100	5370.19	see 10112301	5370.19	5496.39	5625,56	5757.76	5893.06	6031,55	6173.29
10112005	69 FLATS EAST TRIANGLE PARCEL D LLC	1060	w	10	ST		459800	745.89	see 10112301	745.89	763.42	781.36	799.72	818.51	837.75	857.44
10112007	530.04 FED/MAIN STREET LLC	00989		MAIN	ST		1100	5729.73	see 10112301	5729.73	5864.38	6002.19	6143.25	6287.61	6435.37	6586.60
10112009	551,55 CITY OF CLEVELAND, OHIO			MAIN	AVE	1	1000	5962.26	1.25	5963.51	6103.65	6247.08	6393.89	6544.15	6697.93	6855.34
10112301	0 FLATS EAST OFFICE TOWER LLC	00950		MAIN	AVE	1	64558600	0.00	93750.00	93750.00	95953,13	98208.02	100515.91	102878.04	105295.67	107770.12
10112302	0 FLATS EAST 1111 HOTEL LLC	01111	w	10	ST		900	0.00	see 10112301	0.00	0.00	0.00	0.00	0.00	0.00	0.00
10112302	0 FLATS EAST PHASE 1 RETAIL LLC	01111	W		ST		4698700	0.00	see 10112301	0.00	0.00	0.00	0.00	0.00	0.00	0.00
10112303	0 FLATS EAST 1111 HOTEL LLC	01111	w		ST		1125500	0.00	see 10112301	0.00	0.00	0.00	0.00	0.00	0.00	0.00
10112304	0 FLATS EAST 1111 HOTEL LLC	01111	w		ST		11743800	0.00	see 10112301	0.00	0.00	0.00	0.00	0.00	0.00	0.00
	0 FLATS EAST OFFICE TOWER LLC	00950		MAIN	IST		1000	0,00	see 10112301	0.00	0.00	0.00	0.00	0.00	0.00	0.00
10112306	0 FLATS EAST OFFICE TOWER LEG			MAIN	AVE		10482900	0.00	see 10112301	0.00	0.00	0.00	0.00	0.00	0.00	0.00
10112307	0 FLATS EAST OFFICE TOWER LLC	00950		MAIN	AVE	1	3518300	0.00	see 10112301	0.00	0.00	0.00	0.00	0.00	0.00	0.00
10112308		00950		MAIN	AVE		989200	0.00	see 10112301	0.00	0.00	0.00	0.00	0.00	0.00	0.00
10112309	0 FLATS EAST OFFICE TOWER LLC		+	MAIN	AVE		571400		see 10112301	0.00	0.00	0.00	0.00	0.00	0.00	0.00
10112310	0 FLATS EAST OFFICE TOWER LLC	00950			AVE		25568800		see 10112301	0.00	0.00	0.00	0.00	0.00	0,00	0.00
10112311	0 FLATS EAST OFFICE TOWER LLC	00950		MAIN	ST		21706300	8387.37	27132.88	35520.25	36354.97	37209.31	38083.73	38978.70	39894.70	40832.22
10113001	775.89 ARCHER APARTMENTS, LLC	01215	W		ST	+	523500	327.54	654.38		1004.99	1028.61	1052.78	1077.52	1102.84	1128.76
10113002	30.3 WEST 9TH PROPERTIES II, LLC	1200-1240							44425.50		49492.38			53064.23		55587.56
10113003	363.6 BINGHAM APARTMENTS LLC	01278	W		ST		35540400		19723.75		26788.06		28061.89	28721.35	29396.30	30087.11
10113004	596.6 OTIS ASSOCIATES LTD PART	01338	W		ST	1	15779000	6449.25			10677.16		11184.88	11447.72	11716.75	11992.09
10113005	198 OTIS ASSOCIATES LTD PART	01300	W		ST	w_	6633300	2140.38	8291.63		6681,07	6838.08	6998,77	7163,25	7331.58	7503.87
10113007	410.4 1285 OLD RIVER ROAD LLC	01285		OLD RIVE			1673000	4436.42	2091.25			2527.59	2586.99	2647.79	2710.01	2773.69
10113012	151.49 1295 OLD RIVER ROAD LLC	01295		OLD RIVE			620200	1637.61	775.25		2469.56	1609.12	1646.93	1685.64	1725.25	1765.79
10113013	95.74 1295 OLD RIVER ROAD LLC	01313		OLD RIVE		1	400900	1034.95			1572.17		743.49	760.97	778.85	797.15
10113017	59.35 1295 OLD RIVER ROAD LLC			OLD RIVE			41500	641.57	51.88		709.74	726.42		2861.12	2928.35	2997.17
10113018	151.77 FRANK MORRISON BUILDING LLC	01330		OLD RIVE		1	773300	1640.63	966.63	2607.26	2668.53	2731.24	2795.42	545.43	558.25	571.37
10113019	21.5 1322 OLD RIVER ROAD LLC	01322	_	OLD RIVE			211700	232.42			508.72	520.68	532.91		2568.29	2628.64
10113020	108.92 1322 OLD RIVER ROAD LLC	01294-013		OLD RIVE			887400	1177.43			2340.41	2395.41	2451.70	2509.32		5439.65
10113022	132.7 1250 OLD RIVER ROAD, LLC	01250		OLD RIVE	RD		2638000	1434.49	3297.50	4731.99	4843.19	4957.00	5073.49	5192.72	5314.75	3439.00

r								(17000)	170 70	001.00	4000.05	4404.40	1450 57	4477.01	1205,29	1000 61	1262.60
10113025		1220 OLD RIVER OZ LLC	01220		OLD RIVE			497300	476.72	621.63	1098,35	1124.16	1150.57	1177.61		1233.61	1262.60
10113026	76	1204 OLD RIVER OZ LLC	01204		OLD RIVE			622100	821.56	777.63	1599,19	1636.77	1675.23	1714.60	1754.89	1796.13	1838.34
10113027		1198 OLD RIVER OZ LLC	01198		OLD RIVE			571700	818.32	714.63	1532.94	1568.97	1605.84	1643.57	1682.20	1721.73	1762.19
10113028	104	CUYAHOGA COUNTY BD OF COMM	1170		OLD RIVE			439100	1124.24	548.88	1673,12	1712.43	1752.68	1793.86	1836.02	1879.17	1923.33
10113029	166	CUYAHOGA COUNTY BD OF COMM		W	11	ST		1000	1794,46	1.25	1795.71	1837.91	1881.10	1925.31	1970.55	2016.86	2064.25
10113031	292	CUYAHOGA COUNTY BD OF COMM		w	9	ST		456800	3156.52	571.00	3727.52	3815.12	3904.77	3996.53	4090.45	4186.58	4284.96
10113032	19	1295 OLD RIVER ROAD LLC	01295		OLD RIVE	RD		149900	205.39	187.38	392.77	401.99	411.44	421.11	431.01	441.14	451.50
10113034	0	FLATS EAST DEVELOPMENT LLC			MAIN	AVE		12100	0,00	15.13	15.13	15.48	15.84	16,22	16,60	16.99	17.39
10113035	20.5	FLATS EAST DEVELOPMENT LLC	01187		OLD RIVE	RD	Τ	79800	221.61	99.75	321.36	328.91	336.64	344.55	352.64	360.93	369.41
10113036	152.75	FLATS EAST PHASE 2 LLC	01146		MAIN	AVE	T	1413900	1651.23	1767.38	3418.60	3498.94	3581.16	3665.32	3751.46	3839.62	3929.85
10113037		CLEVELAND CITY OF		w	10	ST		456800	2378.20	571.00	2949.20	3018.51	3089,44	3162.04	3236.35	3312.41	3390.25
10113038		1322 OLD RIVER ROAD LLC	01316		OLD RIVE		1	102200	232.42	127.75	360,17	368.63	377.29	386,16	395.23	404.52	414.03
10113039		GREATER CLEVE REGIONAL		w		ST	1	19200	0.00	24.00	24.00	24.56	25.14	25.73	26.34	26,96	27.59
10113040		CLEVELAND REGIONAL TRANSIT		_			+	74900	324,30	93.63	417.93	427.75	437.80	448.09	458.62	469.39	480.42
10113040		GREATER CLEVELAND REGIONAL TRANSI				AVE		1800	0.00	2.25	2,25	2.30	2.36	2.41	2.47	2.53	2.59
- Hinning - Henry - He				W		ST		650000	1826.89	812.50	2639.39	2701.42	2764.90	2829.87	2896.38	2964.44	3034.11
10113042		WEST 9TH PROPERTIES II, LLC		_		ST		807300		1009.13	2832.77	2899.34	2967.48	3037.21	3108.59	3181.64	3256.41
10113043		WEST 9TH PROPERTIES II, LLC		w					1823.65			5022.95	5140.99	5261.81	5385.46	5512.02	5641,55
10113301		WEST 9TH PROPERTIES II, LLC	00000			AVE		3926100	0.00	4907.63	4907.63						
10114001		BEHRENS GROUP, LLC.		W		ST		1946100	2259.29	2432.63	4691.92	4802.18	4915.03	5030.53	5148.75	5269.74	5393.58
10114002		PARRAS VICTORIA TR		W		ST		2791400	1048.57	3489,25	4537.82	4644.46	4753.60	4865.31	4979.65	5096.67	5216.44
10114003	22	CRITTENDEN COURT JOINT VENT		W		ST		171800	237.82	214.75	452.57	463.21	474.09	485.23	496.63	508.31	520.25
10114004	415	CRITTENDEN COURT		w		ST	<u> </u>	4086100	4486.15	5107.63	9593.78	9819.23	10049.98	10286.16	10527.88	10775.28	11028.50
10114010	453.04	WRB PARTNERS LLC	1448-1468			ST		4604500	4897.36	5755.63	10652.99	10903,33	11159.56	11421.81	11690.22	11964.94	12246.12
10114018	1068	CITY OF CLEVELAND			OLD RIVE	RD		1071000	11545.08	1338.75	12883.83	13186.60	13496.49	13813.65	14138.27	14470.52	14810.58
10114019	4572	CLEVELAND CITY OF			OLD RIVE	RD		3306100	49423.32	4132.63	53555.95	54814.51	56102.65	57421.06	58770.46	60151.56	61565.13
10114026	300.89	955 ST CLAIR LLC	00951-009	55	WEST ST.	AVE		11219200	3252.62	14024.00	17276.62	17682.62	18098.16	18523,47	18958.77	19404.30	19860.30
10114027	181	10TH & ST CLAIR, LLC	959		ST CLAIR	AVE		1338800	1956,61	1673,50	3630.11	3715.42	3802.73	3892,09	3983.56	4077.17	4172.99
10114028	22.2	MONDAY, CARL	01401	w	10	ST		418200	239.98	522.75	762.73	780.66	799.00	817.78	837.00	856.67	876.80
10114029		GREATER CLEVELAND RTA		w	10	ST	1	29600	0.00	37.00	37.00	37.87	38.76	39,67	40.60	41.56	42.53
10114030		MIAO, BING	01403	w	10	ST	1	429000	237.82	536.25	774.07	792.26	810.88	829.93	849.44	869.40	889.83
10114031		WRIGHT, MATTHEW W. & PYSA, CORRIN	01405	w	10	ST		410800	237.82	513.50	751.32	768.98	787.05	805.54	824.47	843.85	863.68
10114032		KRAUS, KELLY E.	01407	w		ST	1	453300	237.82	566.63	804.45	823.35	842.70	862.50	882.77	903.52	924.75
10114033		LEWIS, NICOLE CHRISTINE		w		ST		410700	237,82	513.38	751,20	768.85	786.92	805,41	824.34	843.71	863.53
10114033		MUCCIO, MATTHEW & THRANE, KELLY		w		ST	+	362700	237.82	453.38	691.20	707.44	724.06	741.08	758.49	776.32	794.56
	453.03	SETTLER'S POINT ASSOCIATES, LLC & AL				ST		3597600	4886.34	4497.00	9383.34	9603.84	9829.53	10060.53	10296.95	10538.93	10786.59
10114035				w		ST	+	220600	1239.37	275.75	1515.12	1550.72	1587,16	1624.46	1662,64	1701.71	1741.70
10114036		WEST 10TH VIEW, LLC	01114	~~	CENTER	ST	+	540700	1703.44	675.88	2379.31	2435.23	2492.46	2551.03	2610.98	2672.34	2735,14
10115003		RSJ HOLDING COMPANY, LLC	01575			AVE		237700	1039.92	297.13	1337.05	1368.47	1400.63	1433.54	1467.23	1501.71	1537.00
10115004		TARGET INDUSTRIES INC						541800	2812.76	677.25	3490.01	3572.03	3655.97	3741.89	3829.82	3919.82	4011,94
10115005		CITY OF CLEVELAND	1573	-	MERWIN		-	400400	3089.50	500.50	3590.00	3674,36	3760,71	3849.09	3939,54	4032.12	4126.87
10115007		CITY OF CLEVELAND			WEST	ST						1333.20	1364.53	1396.60	1429.42	1463.01	1497.39
10115008		GREATER CLEVELAND REGIONAL TRANS				AVE		272400	962.09	340.50	1302.59 6135.75	6279.94	6427.52	6578.57	6733.16	6891.39	7053.34
10115009		CITY OF CLEVELAND		W		ST		368400	5675.25	460.50				1396.01	1428.81	1462.39	1496.76
10115013		MONROE, ROBERT W- SUC TRS.	01646	L	COLUMBU			55500	1232.66	69.38	1302.04	1332.64	1363.95				1879.88
10115014		MONROE, ROBERT W- SUC TRS.	01664		COLUMBU			54300	1567.45	67.88	1635.33	1673.76	1713.09	1753.35	1794.55	1836.72	
10115016	89.17	MONROE, ROBERT W- SUC TRS.	1666 - 167	2	COLUMBU	RD	<u> </u>	95800	963.93	119.75	1083.68	1109.14	1135.21	1161.89	1189.19	1217.14	1245.74
10115018	95.1	CITY OF CLEVELAND	1104		CENTER			116500		145.63		1201.24	1229.47	1258.36	1287.93	1318.20	1349,17
10115020	105	CITY OF CLEVELAND		Е		ST		0	1135.05	0.00	1135.05		1189.02	1216.97	1245.56	1274.84	1304.79
10115021	1132	CITY OF CLEVELAND			WEST	AVE		741700	12236.92	927.13	13164.05	13473.40		14114.09	14445.77	14785.25	15132.70
10115023		THE GREATER CLEVELAND TRANSIT AUT	00000					19600	0.00	24.50	24.50	25.08	25.67	26.27	26.89	27.52	28.16
10115024		THE GREATER CLEVELAND TRANSIT AUT			NONE			20500	0.00	25.63	25.63	26.23	26.84	27.47	28.12	28.78	29.46
10115025		PRIME PROPERTIES LTD	00000		NONE		1	84800	2841.08	106.00	2947.08	3016.34	3087.22	3159.77	3234.03	3310.03	3387.81
10115026		THE GREATER CLEVELAND TRANSIT AUT			NONE		1	23500	1686.36	29.38	1715.74	1756.05	1797.32	1839.56	1882.79	1927.03	1972.32
10115028		R.T.A.			COLUMBU	RD		47900	1994.77	59.88	2054.64	2102.93	2152.35	2202.93	2254.70	2307.68	2361.91
		R.T.A.			COLUMBU		1	3900	0.00	4.88	4.88	4.99	5.11	5.23	5.35	5.48	5.60
10115028		GREATER CLEVELAND RTA			NYPA RR	<u> </u>	+	3300	241.71	4.13	245.84	251.61	257.53	263.58	269.77	276,11	282.60
10115030					MERWIN		+	446300	0.00	557,88	557.88		584.40	598,14	612.19	626.58	641.30
10115031	0	CLEVELAND CITY OF	I	L	TALELOAN			-40000	0.00	007,00							

						I	,				0007.45	2422.52	2400 74	0000 40	2290,69	2344,52	2399.62
10115034		MONROE, ROBERT W- SUC TRS.			WEST	ST		74400	1994.45	93.00	2087.45	2136.50	2186.71	2238.10		1222.72	
10115035	92	PRIME PROPERTIES, LLC			CANAL	RD		75300	994.52	94,13	1088.65	1114.23	1140.41	1167.21	1194.64		1251.45
10115039		CITY OF CLEVELAND			MERWIN			351300	1863.64	439,13	2302.77	2356.88	2412.27	2468.96	2526.98	2586.36	2647.14
10115040	83.05	NORTHEAST OHIO REGIONAL SEWER DIS			MERWIN	ļ		206800	897.77	258,50	1156.27	1183,44	1211.25	1239.72	1268,85	1298.67	1329.19
10120003	781.49	SHERWIN WILLIAMS	00601		CANAL	RD		9440000	8447,91	11800.00	20247.91	20723.73	21210,74	21709.19	22219.36	22741.51	23275.94
10120004	389.2	SHERWIN WILLIAMS CO	00829		CANAL	RD		575300	4207.25	719.13	4926.38	5042.15	5160.64	5281.91	5406.04	5533.08	5663.11
10120005	0	THE SHERWIN WILLIAMS CO	597		LIME	ST		1091700	0.00	1364.63	1364.63	1396.69	1429.52	1463.11	1497.49	1532.68	1568,70
10120008	0	SHERWIN WILLIAMS CO			LIME	ST		568400	0.00	710.50	710.50	727.20	744.29	761.78	779.68	798.00	816.75
10120009	0	SHERWIN WILLIAMS CO			LIME	ST		554000	0.00	692.50	692.50	708.77	725.43	742.48	759.93	777.78	796.06
10120010	0	SHERWIN WILLIAMS CO	00000		LIME	RD		506000	0.00	632.50	632.50	647.36	662.58	678.15	694.08	710.39	727.09
10120011	0	SHERWIN WILLIAMS CO			LIME	ST		156800	0.00	196.00	196.00	200.61	205.32	210.15	215.08	220.14	225.31
10120012	186.1	SHERWIN WILLIAMS			COLUMBU	RD		843100	2011.74	1053.88	3065.62	3137.66	3211.39	3286.86	3364.10	3443.16	3524.07
10120014	0	THE SHERWIN-WILLIAMS COMPANY			COLUMBU	RD		53900	0.00	67.38	67.38	68.96	70.58	72.24	73.94	75.67	77.45
10121002	1756.44	ROCK OHIO CAESARS CLEVELAND LLC	351		CANAL	RD		19763000	18987.12	24703.75	43690.87	44717.60	45768.47	46844.02	47944.86	49071.56	50224.74
10122002	278	CEICO			CANAL	RD		737800	3005.18	922.25	3927.43	4019.72	4114.19	4210.87	4309.83	4411.11	4514.77
10122003	0	THE GREATER CLEVELAND TRANSIT AUT	HORITY		CANAL	RD		143800	0.00	179.75	179.75	183.97	188.30	192.72	197.25	201.89	206.63
10123002	3.8	CLEVELAND PROPCO II LLC	00200		PUBLIC SC	QUARE		33500	41.08	see 10123050F	41.08	42.04	43.03	44.04	45.08	46.14	47.22
10123004	0	CLEVELAND PROPCO II LLC		w	PROSPEC	ST		1119100	0.00	see 10123050F	0.00	0.00	0.00	0.00	0.00	0.00	0.00
10123007	273.1	SKYLINE CLEVELAND RENAISSANCE LLC	00024		PUBLIC SC	UARE		10912000	2952.21	13640.00	16592.21	16982.13	17381.21	17789.67	18207.72	18635.61	19073.54
10123008	100	SKYLINE CLEVELAND RENAISSANCE LLC	00000		SUPERIOF	AVE		638000	1081.00	797.50	1878.50	1922.64	1967.83	2014.07	2061.40	2109.84	2159,43
10123009	33	SKYLINE CLEVELAND RENAISSANCE LLC	00000		SUPERIOF	AVE		210400	356.73	263.00	619,73	634.29	649.20	664.46	680.07	696.05	712.41
10123010	0	SKYLINE CLEVELAND RENAISSANCE LLC	00000		SUPERIOF	AVE		84200	0.00	105.25	105.25	107.72	110.25	112.85	115.50	118.21	120.99
10124006	0	TOWER CITY AVE LLC	00000		CANAL	RD		900	0.00	see 10123050/	0.00	0.00	0.00	0.00	0.00	0.00	0.00
10124007	0	SAPPHIRE ACQUISITIONS LLC			HURON	RD		110000	0.00	see 10123050/	0.00	0.00	0.00	0.00	0.00	0.00	0.00
10124008	0	SAPPHIRE ACQUISITIONS LLC		w	HURON	RD		1100	0.00	see 10123050/	0.00	0.00	0.00	0.00	0.00	0.00	0.00
10126001	790.2	G&I IX 200 PUBLIC SQUARE LLC	0200		PUBLIC SO	UARE		136692100	8542.06	93750.00	102292.06	104695.93	107156.28	109674.45	112251.80	114889.72	117589.63
10126006			00320		SUPERIOR	AVE		10110600	3225,70	12638.25	15863.95	16236.76	16618.32	17008.85	17408.56	17817.66	18236.38
10126008		SKYLINE CLEVELAND ACQUISITIONS, LLC	00401		EUCLID AI	AVE		15973800	3379.21	19967.25	23346.46	23895.10	24456.63	25031.36	25619.60	26221.66	26837.87
10126010		526 SUPERIOR AVENUE LTD	00522-0053	30	SUPERIOF	AVE		26170700	3939.06	32713,38	36652.43	37513.76	38395.34	39297.63	40221.12	41166.32	42133.73
10126011		526 SUPERIOR AVENUE LTD	00530		SUPERIOR	AVE		2082900	0.00	2603.63	2603.63	2664.81	2727.43	2791.53	2857.13	2924.27	2992.99
10126012			419-519	Е	6	ST	1	93800	3538.11	117.25	3655.36	3741.26	3829.18	3919.17	4011.27	4105.53	4202.01
10126013		1900 EAST 6TH LLC	1900-1990	Е	6	ST		1825000	1448.54	2281.25	3729.79	3817.44	3907.15	3998.97	4092.94	4189.13	4287.57
10126014			00515		EUCLID	AVE		8992600	0.00	11240,75	11240.75	11504.91	11775.27	12051.99	12335,21	12625.09	12921.78
10126028		HADDAS WINDOWPANE LLC	00158-002	18	EUCLID	AVE		48970200	4533.71	61212.75	65746.46	67291.51	68872.86	70491.37	72147.92	73843.39	75578.71
10126029		WPOI GRANT APARTMENTS LLC	00222		EUCLID	AVE		215000	1731.76	268.75	2000.51	2047.52	2095.64	2144.89	2195.29	2246.88	2299.68
10126033		AJAPPJR LLC	00322-0034	42	EUCLID	AVE		6177700	2810.60	7722.13	10532.73	10780,24	11033.58	11292.87	11558.25	11829.87	12107.87
10126043		413 PROSPECT LLC	00413 - 004		PROSPEC			1405800	670.22	1757.25	2427.47	2484.52	2542.90	2602.66	2663.82	2726.42	2790.49
10126044		G & Z REAL ESTATE LLC TRS	00000		PROSPEC			100	0.00	0.13	0.13	0.13	0.13	0.13	0.14	0.14	0.14
10126049		211 PROSPECT LLC	00217		PROSPEC			246400	345.92	308,00	653.92	669.29	685.02	701.11	717.59	734.45	751.71
10126050		211 PROSPECT LLC	00211		PROSPEC	AVE		189700	381.59	237.13	618.72	633.26	648.14	663.37	678.96	694.92	711.25
10126050		MAY GARAGE PROPERTY LLC	00021		PROSPEC			13247500	2411.71	16559.38	18971.09	19416.91	19873.20	20340.22	20818.22	21307.45	21808.17
10126053		MAY GARAGE PROPERTY LLC			ONTARIO	1		742100	432.40	927.63	1360.03	1391.99	1424.70	1458.18	1492.44	1527.52	1563.41
10126053		MAY GARAGE PROPERTY LLC			ONTARIO	ST	†	1391000	838.42	1738.75	2577.17	2637,74	2699,72	2763.17	2828.10	2894.56	2962.58
10126055		HADDAS NEIGHBOR LLC	2025		ONTARIO	+		2400000	902.64	3000.00	3902.64	3994.35	4088.21	4184.29	4282.62	4383.26	4486.27
		EAST FOURTH I HOB LLC			4	ST		848200	378.35	1060.25	1438.60	1472.41	1507.01	1542.42	1578.67	1615.77	1653.74
10126065				E		ST	<b>†</b>	416300		520.38		809.20	828.22	847.68	867.60	887.99	908,86
10126066		EAST FOURTH I LIMITED PARTNERSHIP EAST FOURTH III LIMITED PARTNERSHIP				ST	1	2955100	643.20	3693.88		4438.99		4650.08	4759.35	4871.20	4985.67
10126069		2063 EAST FOURTH III LIMITED PARTNERSHIP		E		ST	1	6915300	1812.84	8644.13	10456.96	10702.70		11211.64	11475.11	11744.78	12020.78
10126071		2003 EAST FOURTH LLC.		E		ST		1000	1097.97	1.25		1125.05	1151.49		1206.25	1234.60	1263.61
10126077		MONUMENTAL PARK	100					19193500	7932.38	23991.88		32674.47	33442.32	34228.22	35032.58	35855.85	36698.46
10126078			02065		3	ST		630500	318.90		1107.02	1133.03	1159.66	1186.91	1214.81	1243.35	1272.57
10126080		MRN LIMITED PARTNERSHIP HISTORIC BUCKEYE LLC	02085		4	ST	<u>†</u>	3527700	2212.59		6622.22	6777.84	6937.12	7100.14	7266,99	7437.77	7612.55
10126081			308			AVE	1	2000	87.89		90.39	92.51	94.68	96.91	99.19	101.52	103.90
10126301		308 EUCLID LTD.,	308		EUCLID	AVE	t	2000	87.89		90.39	92.51	94.68	96.91	99.19	101.52	103.90
10126302			308		EUCLID	AVE		2000	87.89		90.39	92.51	94.68	96,91	99.19	101.52	103.90
10126303		SALBERG FISH LTD				AVE		2000				92.51	94.68	tt	99,19	101.52	103.90
10126304	8.13	308 EUCLID LTD.,	308	L		IVE	1	2000	07.05	2,00							

						r=	1 1		07.00	0424.00	2248.00	3294.53	3371,95	3451,19	3532.29	3615.30	3700.26
10126305		SALBERG FISH,LTD.	306 TO 318		EUCLID	AVE		2504800	87.89	3131.00	3218,89				625.51	640.21	655.25
10126306	8.13	AJAPPJR LLC.		Ε	4	ST		385700	87.89	482.13	570.01	583.41	597.12	611.15			
10126307	8.13	308 EUCLID LTD.,	308		EUCLID	AVE		2000	87.89	2.50	90.39	92.51	94.68	96.91	99.19	101.52	103.90
10126308	8,13	318 EUCLID LLC	308		EUCLID	AVE		2000	87.89	2.50	90.39	92.51	94.68	96.91	99.19	101.52	103.90
10126309	8.13	308 EUCLID LTD.,	308		EUCLID	AVE		2000	87.89	2.50	90.39	92.51	94.68	96.91	99,19	101.52	103.90
10126310	8.13	308 EUCLID LTD.,	308		EUCLID	AVE		2000	87.89	2.50	90.39	92.51	94.68	96.91	99.19	101.52	103.90
10126311	8.13	308 EUCLID LLC	308		EUCLID	AVE		2000	87.89	2.50	90.39	92.51	94.68	96.91	99.19	101.52	103.90
10126312	8.13	308 EUCLID LTD.,	308		EUCLID	AVE		1075600	87.89	1344.50	1432.39	1466.05	1500.50	1535.76	1571.85	1608,79	1646.60
10126313	8.13	SALBERG FISH,LTD.	308		EUCLID	AVE		2000	87.89	2.50	90.39	92.51	94.68	96.91	99.19	101.52	103.90
10126314	8,13	308 EUCLID LTD.,	308		EUCLID	AVE		2000	87.89	2.50	90.39	92.51	94.68	96.91	99.19	101.52	103.90
10126315	8,13	318 EUCLID LLC	308		EUCLID	AVE		1900	87.89	2.38	90.26	92,38	94.55	96.77	99.05	101.38	103.76
10126316	8,13	308 EUCLID LTD.	308		EUCLID	AVE		2000	87.89	2.50	90.39	92.51	94.68	96,91	99,19	101.52	103.90
10126317	0	MRN LTD		Е	4	ST		2000	0.00	2.50	2.50	2.56	2.62	2.68	2.74	2.81	2.87
10126318	0	MRN LTD		E	4	ST		2000	0.00	2.50	2.50	2.56	2,62	2.68	2.74	2.81	2.87
10126319		MRN LTD		Е	4	ST		2000	0.00	2.50	2.50	2.56	2.62	2.68	2.74	2.81	2.87
10126320		MRN LTD		Е	4	ST		2000	0.00	2.50	2.50	2.56	2.62	2.68	2.74	2.81	2.87
10126321		MRN LTD		E	4	ST		2000	0.00	2,50	2.50	2.56	2.62	2.68	2.74	2.81	2.87
10126322		WPOI GRANT APARTMENTS LLC	00222		EUCLID	AVE		2800	0.00	3.50	3.50	3.58	3.67	3.75	3.84	3.93	4.02
10126323		WPOI GRANT APARTMENTS LLC	00222		EUCLID	AVE		2800	0.00	3,50	3.50	3.58	3.67	3,75	3.84	3.93	4.02
10126323		WPOI GRANT APARTMENTS LLC	00222		EUCLID	AVE		2800	0,00	3,50	3,50	3.58	3,67	3.75	3.84	3.93	4.02
10126325		WPOI GRANT APARTMENTS LLC	00222		EUCLID	AVE		2800	0.00	3.50	3,50	3.58	3.67	3.75	3.84	3.93	4.02
10126325		WPOI GRANT APARTMENTS LLC	00222		EUCLID	AVE		2800	0.00	3,50	3.50	3.58	3.67	3.75	3.84	3.93	4.02
10126326		WPOI GRANT APARTMENTS LLC	222		EUCLID	AVE	+	2800	0.00	3,50	3,50	3.58	3,67	3.75	3.84	3.93	4.02
		WPOI GRANT APARTMENTS LLC	00222-0024	L	EUCLID	AVE		3731300	0.00	4664.13	4664.13	4773.73	4885.91	5000.73	5118,25	5238.53	5361.64
10126328			02079	F	4	ST		135200	65.83	169.00	234.83	240.35	246.00	251,78	257.70	263.75	269.95
10126329		SINCERE RETAIL LLC SINCERE BUILDING LIMITED	02015	L	PROSPEC			100200	65,83	1.25	67.08	68.66	70.27	71.92	73.61	75.34	77.12
10126330					PROSPEC			1000	65,83	1.25	67.08	68,66	70.27	71.92	73.61	75.34	77.12
10126331		DOWNTOWN BUILDINGS LLC.	02070	_	FROSFED	ST		466000	65.83	582.50	648.33	663.57	679.16	695,12	711.46	728.18	745.29
10126332			02079	<b>E</b>	4 PROSPEC			1000	65.83	1.25	67.08	68,66	70.27	71,92	73.61	75.34	77.12
10126333	6.09	SINCERE BUILDING LIMITED PARTNERSH		<u> </u>	ANDSPEC			19700	65.83	24,63	90,46	92,58	94.76	96,99	99.27	101.60	103,99
10126334		DOWNTOWN BUILDINGS LLC.			4	ST		1000	65.83	1.25	67.08	68.66	70.27	71.92	73.61	75.34	77.12
10126335		G & Z REALESTATE LLC, TRUSTEE	00.007		PROSPEC		014/		65.83	186.25	252.08	258.01	264.07	270,28	276.63	283.13	289.78
10126336	6.09	LINDNER, DANIEL F. CO., L.P.A.	00407		PROSPEC		2W	149000		2,50	68.33	69.94	71.58	73.26	74.99	76.75	78.55
10126337	6.09				PROSPEC		-	2000	65.83		67.08	68.66	70,27	71.92	73.61	75.34	77.12
10126338	6.09	SINCERE BUILDING INVESTMENT, LLC			PROSPEC			1000	65.83	1.25	256,46	262.48	268.65	274.97	281.43	288.04	294.81
10126339	6.09	LINDNER, DANIEL F. CO., L.P.A.	00407		PROSPEC		2E	152500	65.83	190.63		568.77	582.13	595.81	609,81	624.15	638.81
10126340	6.09	BOGA, LLC	00407		PROSPEC		3W	391900	65.83	489.88	555.71	420.49	430.37	440.48	450,83	461.43	472.27
10126341	6.09	GARCIA, RUBEN & VEGA, SHARON	00407	L	PROSPEC			276000	65.83	345.00	410.83		505.01	516.87	529.02	541.45	554.18
10126342		BSI REALTY LLC	00407		PROSPEC		4W	333000	65.83	416.25	482.08	493.41	430.37	440.48	450.83	461.43	472.27
10126343	6.09	GALLAGHER, NOLAN & GALLAGHER, CAT	00407		PROSPEC		4E	276000	65,83	345.00	410.83	420.49			430.83	401.43	506.76
10126344	6.09	KYLE STACEY & RICHARD TRUSTEES	00407	ļ	PROSPEC		5W	300000	65.83	375.00	440.83	451.19	461.80	472.65	483.75	692.10	708.36
10126345	6.09	SINTSIMAS, DEMETRIOS P.	00407	I	PROSPEC		5E	440300	65.83	550.38	616.21	630.69	645.51	660.68			516,24
10126346	6.09	HOFFMAN, DANIEL L	02077	E	4	ST	6-W	306600	65.83	383.25	449.08	459.64	470.44	481.49	492.81	504.39	
10126347	6.09	ARCH, JOHN & KRISTINA L.	02077	E	4	ST	6E	373000	65.83	466.25	532.08	544,59	557,38	570.48	583.89	597.61	611.65
10126348	6.09	THARP, ANN MARIE & THARP, CLAY BRIA	02077	E	4	ST	7W	306600	65.83	383.25	449.08	459.64	470.44	481.49	492.81	504.39	516.24
10126349	6.09	TURBATU, MARIA	00407		PROSPEC	AVE	7E	421400	65.83	526.75	592.58	606.51	620.76	635.35	650.28	665.56	681.20
10126350	6.09	LAKE, BRIAN	00407		PROSPEC	AVE	8W	380000	65.83	475.00	540.83	553.54	566.55	579,86	593.49		621.71
10126351		MOLNAR, ERIC B	02077	E	4	ST	8-EA	310000	65,83	387.50	453.33	463.99	474.89	486.05	497.47	509.16	521.13
10126355		515 EUCLID AVENUE RESIDENTIAL, LLC	00515		EUCLID	AVE		37008300	0.00	46260.38		47347.49	48460.16	49598.97	50764.55	51957.52	53178.52
10126356		WPOI GRANT APARTMENTS LLC	00222		EUCLID	AVE		706800	0.00	883.50	883.50	904.26	925.51	947.26	969.52	992.31	1015.63
10126357	0	INTERWEST WT PARTNERS LLC -ETAL	00222		EULCID	AVE		2800	0.00	3.50	3.50	3.58	3.67	3.75	3.84	3.93	4.02
10126358		WPOI GRANT APARTMENTS LLC	00222		EUCLID	AVE		5247300	0.00	6559.13	6559.13	6713.26	6871.03	7032.50	7197.76	7366.91	7540.03
10126366		KRAUSE PROJECT PARTNERS		E	4	ST	100	234300	45.40	292.88	338,28	346.23	354.36	362.69	371.21	379,94	388,87
10126367		KRAUSE PROJECT PARTNERS		E	4	ST	200	240000	45.40	300.00	345.40	353.52	361.83	370.33	379.03	387.94	397.06
10126368		KRAUSE PROJECT PARTNERS LLC	02042	E		ST	300	243000	45.40	303.75	349.15	357.36	365.75	374.35	383.15	392.15	401.37
10126369		KRAUSE PROJECT PARTNERS		Ē		ST	400	250000	45.40	312.50	357.90	366.31	374.92	383.73	392,75	401.98	411.43
		KRAUSE PROJECT PARTNERS		E		ST	500	266000	45,40	332.50	377.90	386.78	395.87	405,18	414.70	424.44	434.42
10126370	4.2	INNAUSE FRUJEUT FARTNERS	102072	<u> </u>	1	1	1										

·							1					405.40	405 40	445.00	455.05	466 56	477 50
10126371	4.2	KRAUSE PROJECT PARTNERS		E		ST	600	296000	45.40	370.00	415.40	425.16	435.16	445.38	455.85	466.56	477.52
10126372		MAGEE, CAROLYN S.	00140		PUBLIC SC		200	496000	100.10	620.00	720.10	737.02	754.34	772.07	790.21	808,78	827.79
10126373	9.26	HOWELLS & HOWELLS ENTERPRISES LLC	00140		PUBLIC SC	ST		218700	100.10	273.38	373.48	382.25	391.24	400.43	409.84	419.47	429.33
10126374	9.26	MK PARK INV LLC	00140		PUBLIC SC	ST		166900	100.10	208.63	308.73	315.98	323.41	331.01	338.78	346,75	354.89
10126375	9.26	BURDICK, WENDY	00140		PUBLIC SC	ST	202	170000	100,10	212.50	312.60	319.95	327.47	335,16	343.04	351.10	359.35
10126376	9.26	BURKHARDT, CINDY LEE TRUSTEE	00140		PUBLIC SC	ST	203	465900	100.10	582.38	682.48	698.51	714.93	731.73	748.93	766.53	784.54
10126377	9,26	MEDLEY, ADRIENNE & SIMON D.	00140		PUBLIC SC	ST	300	585200	100.10	731.50	831.60	851.14	871.15	891.62	912.57	934.02	955.96
10126378	9.26	DOPICO, WILLIAM T.	00140		PUBLIC SC	ST	302	195000	100.10	243.75	343.85	351.93	360,20	368,67	377.33	386.20	395.27
10126379	9.26	GRIFF, JOHN	00140		PUBLIC SC	ST	303	370000	100.10	462.50	562.60	575.82	589.35	603.20	617.38	631.89	646.74
10126380	9.26	HANLON, NICOLE ANGELA & MARCO JOS	00140		PUBLIC SC	ST	400	337500	100.10	421.88	521.98	534.24	546.80	559.65	572.80	586.26	600.04
10126381	9.26	GRIFF, JOHN	00140		PUBLIC SC	ST	402	304500	100,10	380.63	480.73	492.02	503.59	515,42	527.53	539.93	552,62
10126382	9.26	PUBLIC SQUARE CONDO LLC	00140		PUBLIC SC	ST	403	421900	100.10	527.38	627.48	642.22	657.31	672.76	688.57	704.75	721.31
10126383	9.26	KOCI, KEITH A TRUSTEE	00140		PUBLIC SC	ST	500	315000	100.10	393.75	493.85	505.46	517.33	529.49	541.93	554.67	567.70
10126384	9.26	140 PUBLIC SQUARE PROPERTY, LLC	00140		PUBLIC SC	ST	502	256600	100.10	320.75	420.85	430.74	440.86	451.22	461.83	472.68	483.79
10126385	9,26	MOUNTCASTLE, KENNETH & SHARON	00140		PUBLIC SC	ST	503	216100	100.10	270.13	370.23	378.93	387.83	396.94	406.27	415.82	425.59
10126386			00140		PUBLIC SC	ST	600	416600	100.10	520.75	620.85	635.44	650.37	665.66	681.30	697.31	713.70
10126387		TRIMBLE. KATHY & STEPHEN D	00140		PUBLIC SC	ST	602	190100	100.10	237.63	337.73	345.66	353.79	362.10	370,61	379.32	388.23
10126388		GILL, INDERJIT S. AND GILL, NUTAN	00140		PUBLIC SC		603	394900	100.10	493.63	593.73	607.68	621.96	636.57	651.53	666.85	682.52
10126389		GOIN, CECILIA	00140		PUBLIC SC		700	440300	100.10	550.38	650.48	665.76	681.41	697.42	713.81	730.58	747.75
10126390		MACIAS, PHILLIP ANDREW & EMILY JANE			PUBLIC SC		702	316300	100,10	395,38	495,48	507.12	519.04	531,23	543.72	556.50	569,57
10126391		SHERWOOD REAL ESTATE, LLC	00140	_	PUBLIC SC		703	321300	100.10	401.63	501.73	513.52	525.58	537.94	550,58	563.52	576.76
10126392		KASPER EMILY A.	00140	-	PUBLIC SC		800	593900	100.10	742.38	842,48	862.27	882.54	903.28	924.50	946.23	968.47
10126393			00140		PUBLIC SC		802	294500	100,10	368.13	468.23	479.23	490.49	502.02	513.81	525.89	538.25
10126394		NICHOLS, SCOTT & FLORES	00140		PUBLIC SC		803	441700	100.10	552,13	652.23	667,55	683.24	699.30	715.73	732.55	749,76
10126304		410 EUCLID LLC	00400-0050			AVE		2000	0.00	2,50	2.50	2.56	2.62	2.68	2.74	2.81	2.87
10126402		410 EUCLID LLC	00400 -005		EUCLID	AVE		2506000	3014.91	3132.50	6147,41	6291.87	6439.73	6591.07	6745.96	6904.49	7066.74
10126402		EUCLID BLOCK APARTMENTS 1 LLC		E	4	ST	+	1091700	0.00	1364,63	1364,63	1396.69	1429,52	1463.11	1497.49	1532.68	1568,70
10126404		EUCLID BLOCK APARTMENTS LLC		E	4	ST	+	870300	0.00	1087.88	1087.88	1113.44	1139.61	1166.39	1193.80	1221.85	1250.56
		2035 EAST FOURTH STREET. LLC		E	т А	ST		2022400	0.00	2528.00	2528.00	2587.41	2648.21	2710.45	2774.14	2839.33	2906,06
10126405		EUCLID BLOCK APARTMENTS LLC	<u>}</u>	E		ST		1000	0.00	1.25	1.25	1.28	1.31	1,34	1.37	1,40	1,44
10126406		AJAPPJR HOB & PARKING LLC		E	4	ST		230700	0.00	288.38	288.38	295,15	302.09	309,19	316,45	323.89	331.50
10126407			02038			ST		2264900	100.10	2831,13	2931.23	3000.11	3070.61	3142.77	3216.63	3292.22	3369.58
10126408		SOUTHWORTH LLC	02013		PUBLIC	sq	+	773600	100.10	967.00	1067.10	1092,18	1117.84	1144.11	1171.00	1198.52	1226.68
10126409			00140		SUPERIOF			53903200	8204.79	64939.50	73144.29	74863,18	76622.47	78423.09	80266.04	82152.29	84082.87
10127001			00800-0070		VINCENT	AVE		1048100	686.44	1310.13	1996.56	2043.48	2091,50	2140.65	2190.96	2242.44	2295.14
10127003		711 VINCENT, LLC.	00800-0082	L	SUPERIOF			29690600	8341.32	37113.25	45454.57	46522.75	47616.04	48735.01	49880,29	51052.47	52252.21
10127004		800 SUPERIOR LLC			9	ST	+	68717700	11353.31	74652.13	86005.44	88026.57	90095.19	92212.43	94379.42	96597.34	98867.38
10127008					9	ST		725700		see 10127008	590.98	604.87	619.09	633.63	648.52	663,76	679.36
10127010		PNC BANK NATIONAL ASSOCIATION			-	ST		13288800	5695.90	16611.00	22306.90	22831.11	23367.64	23916.78	24478.82	25054.08	25642.85
10127012			2060 00811		9 PROSPEC			2027000	619.41	2533.75	3153.16	3227.26	3303.10	3380.73	3460.17	3541.49	3624.71
10127014		811 PROSPECT AVENUE LLC	00811	L	PROSPEC			5850300	1096,13	7312.88	8409.01	8606.62	8808.88	9015.88	9227.76	9444.61	9666.56
10127020		668 ATRIUM, LLC				AVE	+	24356200	4097.42	30445.25	34542.67	35354.43	36185.25	37035.61	37905.94	38796.73	39708.46
10127021		668 ATRIUM, LLC	00668		EUCLID	AVE		2688500	1091.81	3360.63	4452.44	4557.07	4664.16	4773.77	4885.95	5000,77	5118.29
10127031		BISHOFF, DAVID W., TRUSTEE	800-850				+		2304.69	23030,88	25335.57	25930.95	26540.33	27164.03	27802.38	28455.74	29124.45
10127032		SCHOFIELD PROPERTIES, LLC & EUCLID-		-	9	ST	+	18424700	2304.69	15117.25	17942.66	18364.31	18795.87	19237.58	19689.66	20152.37	20625.95
10127038		CORNING PLACE OHIO, LLC	1965		6	ST	+	12093800						9403.29	9624.27	9850.44	10081.92
10127041			00776			AVE		4222100		5277.63	8770.34 13673.88	8976.44 13995.21	9187.39 14324.10	14660.71	15005.24	15357.86	15718.77
10127042		GSK 720 EUCLID,LLC& 720 EUCLID GARAG				AVE		9209500		11511.88 13946.00	13673.88	16491.74	16879.29	17275.96	17681.94	18097.47	18522.76
10127043	200.47		00623-0062	-		AVE		11156800	2167.08			38529.49	39434.93	40361.65	41310.15	42280.94	43274.54
10127301			510 TO 530			AVE		26858600		33573.25	37644.84	2247.09	2299.90	2353.95	2409.27	2465.88	2523.83
10127302			510 TO 530			AVE		1756400		2195.50	2195.50			1588.15	1625.47	1663.67	1702.77
10127304		SUMMIT HOSPITALITY 144 LLC	510 TO 530			AVE		1185000	++	1481.25	1481.25	1516.06	1551,69		2.74	2.81	2.87
10127318		MRN LTD PARTN				AVE	4	2000	0,00	2.50	2.50	2.56	2.62	2.68		2.81	2.87
10127319		MRN LTD PARTN				AVE		2000		2.50	2.50	2.56	2.62	2.68	2.74 3320.22	3398.24	3478.10
10127320		CORNING PLACE OHIO, LLC	00629	L		AVE	1	2420500		3025.63	3025.63	3096.73	3169.50	3243.98		647,92	663.15
10127321	0	CORNING PLACE OHIO, LLC		ļ		AVE		461500		576.88	576.88	590.43	604.31	618.51	633.04		
10127322	0	CORNING PLACE OHIO, LLC			EUCLID	AVE		2200	0.00	2.75	2.75	2.81	2.88	2.95	3.02	3.09	3.16

						r		17000			50.50		62.22	63,79	65.29	66.83	68,40
10127323		CORNING PLACE OHIO, LLC				AVE		47600	0.00	59.50	59.50	60.90	62.33				
10127324	0	CORNING PLACE OHIO, LLC				AVE		2200	0,00	2,75	2.75	2.81	2.88	2.95	3.02	3.09	3.16
10127325	0	CORNING PLACE OHIO, LLC				AVE		2200	0.00	2.75	2,75	2.81	2.88	2.95	3.02	3.09	3.16
10127326	0	CORNING PLACE OHIO, LLC			EUCLID	AVE		535500	0.00	669.38	669.38	685.11	701.21	717.68	734,55	751.81	769.48
10127327	0	CORNING PLACE OHIO, LLC	00000		EUCLID	AVE		1800	0.00	2.25	2.25	2.30	2,36	2,41	2.47	2.53	2,59
10127328	0	629 EUCLID CONDO DEVELOPMENT LLC	00629		EUCLID	AVE		656600	0.00	820.75	820.75	840.04	859.78	879.98	900.66	921.83	943.49
10127329	0	MARON, ARI & JORI	00629		EUCLID	AVE		675400	0.00	844.25	844.25	864.09	884.40	905,18	926.45	948.22	970.51
10127330	0	629 EUCLID CONDO DEVELOPMENT LLC	00629		EUCLID	AVE		936500	0.00	1170.63	1170.63	1198.13	1226.29	1255.11	1284.60	1314.79	1345.69
10127331	0	629 EUCLID HOTEL II LLC			EUCLID	AVE		8398300	0.00	10497.88	10497.88	10744.58	10997.07	11255.50	11520.01	11790.73	12067.81
10128001	209.59	CLEVELAND PROPCO II LLC	02105 & 02	115	ONTARIO	ST		1101000	2265.67	1376.25	3641.92	3727.50	3815.10	3904.75	3996.52	4090.43	4186.56
10128002	1252.21	CLEVELAND PROPCO II LLC	00112		PROSPEC	AVE		36778700	13536.39	45973.38	59509.77	60908.24	62339,59	63804.57	65303.98	66838.62	68409.33
10128003	122.17	PROSPECT AVENUE PROPERTIES LLC.	00202		PROSPEC	AVE		292500	1320.66	365.63	1686.28	1725.91	1766.47	1807.98	1850.47	1893.95	1938.46
10128004	40	PROSPECT AVENUE PROPERTIES, LLC	00210		PROSPEC	AVE		571500	432.40	714.38	1146.78	1173.72	1201.31	1229.54	1258.43	1288.00	1318.27
10128005	40	WESTON-CMG JV, LLC	00300		PROSPEC	AVE		400000	432.40	500,00	932.40	954.31	976.74	999.69	1023.18	1047.23	1071.84
10128006		HEROLD BUILDING, LLC	00310		PROSPEC	AVE	1	623900	513.48	779.88	1293.35	1323.74	1354.85	1386.69	1419.28	1452.63	1486.77
10128007		320 PROSPECT AVENUE LLC	00320		PROSPEC	t		450900	1475.35	563.63	2038.97	2086,89	2135.93	2186.13	2237.50	2290.08	2343.90
10128008	179.92	PROSPECT AVENUE ACQUISITION LLC	00420		PROSPEC	ł		821800	1944.94	1027.25	2972,19	3042,03	3113.52	3186.69	3261.57	3338,22	3416.67
10128009	65	PROSPECT AVENUE ACQUISITION LLC	00424		PROSPEC			572400	702.65	715.50	1418.15	1451.48	1485.59	1520.50	1556.23	1592.80	1630.23
10128003	50	PROSPECT AVENUE ACQUISITION LLC	00500		PROSPEC			836500	540.50	1045.63	1586.13	1623.40	1661.55	1700.60	1740.56	1781.46	1823.33
10128012	194.52		00500		PROSPEC	<u> </u>		840900	2102.76	1051.13	3153,89	3228.00	3303.86	3381.50	3460.97	3542,30	3625,54
	194.52	PROSPECT AVENUE ACQUISITION LLC	00314		PROSPEC			321300	0,00	401.63	401.63	411.06	420.72	430.61	440.73	451.09	461.69
10128013			00501		HIGH	AVE		277300	0.00	346,63	346.63	354.77	363,11	371.64	380.37	389.31	398.46
10128014	0	PROSPECT AVENUE ACQUISITION LLC	00419		HIGH	AVE		528200	0.00	660,25	660.25	675,77	691,65	707.90	724.54	741.56	758.99
10128015	0		00419			ST		581100	0.00	726,38	726,38	743.44	760.92	778.80	797,10	815.83	835.00
10128016	0		00422		4 HIGH	AVE		963600	1475.35	1204.50	2679.85	2742.83	2807.28	2873.25	2940.77	3009.88	3080.61
10128017		EAST 4TH ST. LLC			HIGH	AVE		560400	853.99	700,50	1554.49	1591.02	1628.41	1666.68	1705.84	1745,93	1786.96
10128018		HIGH STREET PROPERTIES LLC	00211			AVE		587300	1536.86	734,13	2270.98	2324.35	2378.97	2434.88	2492.10	2550,66	2610,60
10128019		HIGH STREET PROPERTIES LLC.,	00189		HIGH				3015.99	2502.38	5518.37	5648.05	5780,78	5916.62	6055.66	6197.97	6343.63
10128029		GATEWAY HURON, LLC	00507		HURON	RD		2001900 501600	363.97	627.00	990,97	1014.26	1038,10	1062.49	1087.46	1113.01	1139.17
10128031	33.67		00413		HURON	RD					1923.53	1968.73	2015.00	2062.35	2110.81	2160.42	2211.19
10128032	129.2	PROSPECT AVENUE ACQUISITION LLC	00401		HURON	RD		421500	1396.65	526.88	2359.86	2415.32	2472.08	2530.17	2589.63	2650.49	2712.77
10128033	143.5	PROSPECT AVENUE ACQUISITION LLC			9	ST	ļ	646900	1551.24	808.63			1031.16	1055.39	1080.19	1105.58	1131.56
10128035	60	PROSPECT AVENUE ACQUISITION LLC	02155	-	4	ST	ļ	268600	648.60	335.75	984.35	1007.48		12564.12	12859.38	13161.57	13470.87
10128036	550.5				HURON	RD	ļ	4614000	5950.91	5767,50	11718.41	11993.79	12275.64		17793.79	18211.94	18639.92
10128040	1500	GATEWAY ECONOMIC DEVELOPMENT CO			HURON	RD	ļ	101913900		see 10133002	16215.00	16596.05	16986.06	17385.23		1272.19	1302.09
10128067	59.5	CLEVELAND PROPCO II LLC	02121		ONTARIO	ST	ļ	391600	643.20	489.50	1132.70	1159.31	1186.56	1214.44	1242.98		
10128070	30	HIGH ST PROPERTIES, LLC	00211		HIGH	AVE		129300	324.30	161.63	485.93	497.34	509.03	520.99	533.24	545.77	558.59
10129001	185.17	PROSPECT AVENUE ACQUISITION LLC	00600		PROSPEC	AVE		656900	2001.69	821.13	2822.81	2889.15	2957.04	3026.53	3097.66	3170.45	3244.96
10129002	76	PROSPECT AVENUE ACQUISITION LLC	00620		PROSPEC	AVE	ļ	823500	821.56	1029.38	1850.94	1894.43	1938.95	1984.52	2031.15	2078.88	2127.74
10129003	195.9	KD PROSPECT LLC	00700		PROSPEC	AVE		4522700	2117.68	5653,38	7771.05	7953.67	8140.59	8331.89	8527.69	8728.09	8933.20
10129004	117.72	CLEVELAND CBD HOTEL LLC	651		HURON	RD		8636700	1272.55	10795.88	12068.43	12352.04	12642.31	12939.40	13243.48	13554.70	13873.24
10129005	135.09	PROSPECT HURON POINTE, LLC	000724-00	728	PROSPEC	AVE		1632200	1460.32	2040.25	3500.57	3582.84	3667.03	3753.21	3841.41	3931.68	4024.08
10129008	426.96	PROSPECT HURON POINTE, LLC	00800-008	50	PROSPEC	AVE		2238500	4615.44	2798.13	7413.56	7587.78	7766.09	7948.60	8135.39	8326.57	8522.25
10129009	50	CLEVELAND CBD HOTEL LLC	00633		HURON	RD		952600	540,50	1190.75	1731.25	1771.93	1813.57	1856,19	1899.81	1944.46	1990.15
10129010	50	PROSPECT AVENUE ACQUISITION LLC	630		PROSPEC	RD		553800	540,50	692.25	1232.75	1261.72	1291.37	1321.72	1352.78	1384.57	1417.11
10129011	50	PROSPECT AVENUE ACQUISITION LLC	00611		HURON	RD		602300	540.50	752.88	1293.38	1323.77	1354.88	1386.72	1419.31	1452.66	1486.80
10129012		PROSPECT AVENUE ACQUISITION LLC	00601		HURON	RD		3021800	2001.69	3777.25	5778.94	5914.74	6053.74		6341.61	6490.64	6643.17
10129018		A T & T COMMUNICATIONS OF	00700			RD	1	2531100	1783.65	3163.88	4947.53	5063.79	5182.79	5304.59	5429.24	5556.83	5687.42
10129019		CASE SCH OF APPLIED SCIENCE			HURON	RD	Ι	443500	864.80	554.38	1419.18	1452.53	1486.66	1521.60	1557.35	1593.95	1631.41
10129020		A T & T COMMUNICATIONS OF				RD	REA	388100	713.46	485.13	1198.59	1226.75	1255.58	1285.09	1315,29	1346.20	1377.83
10129020		OHIO BELL TELEPHONE CO	00750		HURON	RD	1	7546600	1221.53	9433.25	10654.78	10905.17	11161.44	11423.73	11692.19	11966.96	12248.18
		THE OHIO BELL TELEPHONE	+			RD	1	1223300	2940.32	1529.13	4469.45	4574.48	4681.98	4792.00	4904.62	5019.87	5137.84
10129022		PROPERTY OPERATIONS,LLC,	00812-008	S		RD	t	5244800	5610.39	6556.00	12166.39	12452.30	12744.93	13044.44	13350.98	13664.73	13985.85
10129023		PLAU, INC.	00828	<u> </u>		RD	1	251200	259.44	314.00	573.44	586.92	600.71	614.83	629.27	644.06	659.20
10129024			00828			RD	1	686200	405.38	857.75		1292.81	1323.19	1354.28	1386.11	1418.68	1452.02
10129025				E		ST	1	1542300	2805.20	1927.88	4733.07	4844.30	4958.14	5074.65	5193.91	5315.97	5440.89
10129026				E		ST	1	625200	540.50	781.50	1322.00	1353.07	1384.86		1450.72	1484.81	1519.70
10129027	50	FTV ENTERPRISES INC	02162	<u>ات</u>	5	131	J	020200	040.00	701.00						······································	

rr				- 10		OT	T	443300	410.78	554.13	964,91	987.58	1010,79	1034.54	1058,85	1083.74	1109.20
10129028		FTV ENTERPRISES INC		E 9 E 9		ST ST		1437900	2572.78	1797.38	4370.16	4472.85	4577.97	4685,55	4795.66	4908.36	5023.70
10129029	238	FTV ENTERPRISES, INC.	02172			RD		718500	664.82	898,13	1562.94	1599.67	1637.26	1675,74	1715.12	1755.42	1796.67
10129030		PROPERTY OPERATIONS INC TRS	00044			RD		674400	664.82	843.00	1502.34	1543,25	1579.51	1616.63	1654.62	1693.51	1733,31
10129031		811 BOLIVAR, LLC	00811			RD		1680000	799,94	2100.00	2899.94	2968.09	3037.84	3109.23	3182.29	3257.08	3333,62
10129033		PROGRESIVE OFFICES LLC	00737			RD		500000	432.40	625.00	1057.40	1082.25	1107.68	1133.71	1160.35	1187.62	1215.53
10129034		SRC HOLDINGS V LLC	00721			RD		1513200	2951.13	1891.50	4842.63	4956.43	5072.91	5192,12	5314.14	5439.02	5566.84
10129035		A T & T COMMUNICATIONS OF	707		OLIVAR			272100	345.92	340,13	686.05	702.17	718.67	735,56	752.84	770.53	788.64
10129045	32	PROSPECT AVENUE ACQUISITION LLC	00630		ROSPEC		400	272100		2,50	28.66	29.33	30.02	30,73	31.45	32.19	32.95
10129301		POINTE AT GATEWAY CONDOMINIUM OV			URON	RD	100	2000	26.16	2.50	28.66	29.33	30.02	30.73	31.45	32.19	32.95
10129302		POINTE AT GATEWAY CONDOMINIUM OV			ROSPEC		101		26.16	2.50	28.66	29.33	30.02	30.73	31.45	32,19	32.95
10129303		POINTE AT GATEWAY CONDOMINIUM OV			ROSPEC		102	2000	26,16	2.50	28.66	29.33	30,02	30.73	31,45	32.19	32.95
10129304		POINTE AT GATEWAY CONDOMINIUM OV			ROSPEC		105	2000	26.16					193,56	198.11	202.77	207.53
10129305		PROSPECT HURON POINTE, LLC	00750		ROSPEC		110	123500	26,16	154.38	180.54	184.78	189.12				
10129306		POINTE AT GATEWAY CONDOMINIUM OV				RD	102	2000	26,16	2.50	28,66	29.33	30.02	30.73	31.45	32.19	32.95
10129307	2.42	POINTE AT GATEWAY CONDOMINIUM OV			URON	RD	130	2000	26.16	2.50	28.66	29.33	30.02	30.73	31.45	32.19	32.95
10129308		POINTE AT GATEWAY CONDOMINIUM OV			URON	RD	201	2000	26.16	2.50	28.66	29.33	30.02	30.73	31.45	32.19	32.95
10129309		POINTE AT GATEWAY CONDOMINIUM OV			URON	RD	202	2000	26,16	2.50	28,66	29.33	30,02	30.73	31.45	32.19	32.95
10129310	2.42	POINTE AT GATEWAY CONDOMINIUM OV	00000		URON	RD	203	2000	26.16	2.50	28,66	29.33	30.02	30.73	31.45	32.19	32.95
10129311	2.42	PROSPECT HURON POINTE, LLC	00000		ROSPEC		204	5800	26,16	7.25	33.41	34.20	35.00	35.82	36.66	37.52	38.41
10129312		PROSPECT HURON POINTE, LLC	00000		URON	RD	205	5800	26.16	7.25	33.41	34.20	35.00	35,82	36.66	37.52	38.41
10129313	2.42	PROSPECT HURON POINTE, LLC	00740		ROSPEC		206	470500	26.16	588.13	614.29	628.72	643.50	658.62	674.10	689.94	706.15
10129314		PROSPECT HURON POINTE, LLC	00748	<b></b>	ROSPEC		207	411700	26.16	514.63	540.79	553.49	566.50	579.81	593.44	607.38	621.66
10129315	2.42	POINTE AT GATEWAY CONDOMINIUM OV	00000		IURON	RD	208	2000	26,16	2.50	28,66	29,33	30.02	30,73	31.45	32.19	32.95
10129316	2.42	POINTE AT GATEWAY CONDOMINIUM OV	00000		ROSPEC		209	2000	26.16	2.50	28.66	29.33	30.02	30.73	31.45	32.19	32.95
10129317	2.42	POINTE AT GATEWAY CONDO, LLC	00000	P	ROSPEC	AVE	210	1000	26.16	1.25	27.41	28.05	28.71	29.39	30.08	30.79	31.51
10129318	2.42	PROSPECT HURON POINTE, LLC	00750		ROSPEC		ļ	313700	26,16	392,13	418.29	428,11	438,18	448.47	459.01	469.80	480.84
10129401	2.42	BURTON, RYAN D. & BURTON, JENNIFER	00750	P	ROSPEC	AVE	201	190400	26.16	238.00	264.16	270.37	276.72	283.22	289.88	296.69	303.66
10129402	2.42	SHEGA, JOANN-TRUSTEE	00750		ROSPEC		202	134400	26.16	168.00	194.16	198.72	203.39	208.17	213.06	218.07	223.20
10129403	2.42	PROSPECT HURON POINTE, LLC	00750		ROSPEC		203	115000	26.16	143.75	169.91	173.90	177.99	182.17	186.45	190.84	195.32
10129404	2.42	PROSPECT HURON POINTE, LLC	00750	Р	ROSPEC	AVE	204	199600	26,16		275.66	282.14	288.77	295.55	302.50	309.61	316.88
10129405	2.42	GRAY, SARAH C.	00750	P	ROSPEC	AVE	205	220900	26.16	276.13	302.29	309.39	316.66	324.10	331.72	339.51	347.49
10129406	2.42	JULDAN PROPERTIES LTD	00750		ROSPEC		206	100400	26.16	125.50	151.66	155.22	158.87	162.61	166.43	170.34	174.34
10129407	2.42	CMS IMVESTMENTS LIMITED LIABILITY C	00750	Р	ROSPEC	AVE	301	260600	26,16		351.91	360.18	368.64	377,31	386.17	395.25	404.54
10129408	2.42	PAPILLON II, ERNST J.	00750	Р	ROSPEC	AVE	302	135700	26,16	169.63	195.79	200.39	205.10	209.91	214.85	219.90	225.06
10129409	2.42	PTBNL, LLC	00750	Р	ROSPEC	AVE	303	109000	26.16	136.25	162.41	166.23	170.13	174.13	178.22	182.41	186.70
10129410	2.42	MAZZEGATTI MARK	00750	P	ROSPEC	AVE	304	172600	26.16	215.75	241.91	247.60	253.41	259.37	265.46	271.70	278.09
10129411	2.42	INA, JASON G.	00750	P	ROSPEC	AVE	305	195000	26.16		269.91	276.25	282.75	289.39	296.19	303.15	310.27
10129412	2.42	HURM, MATTHEW	00750	P	ROSPEC	AVE	306	124600	26.16		181.91	186.19	190.56	195.04	199.62	204.31	209.11
10129413	2.42	BIG TOE HOLDINGS, LLC	00750	P	ROSPEC	AVE	401	211800	26.16	264.75	290.91	297.75	304.74	311.91	319.23	326.74	334.42
10129414		MORRIS, BRADLEY C.	00750	Р	ROSPEC	AVE	402	151000	26.16	188.75	214.91	219.96	225.13	230.42	235.84	241.38	247.05
10129415	2.42	BEERS, MICHAEL BRYANT AND BEERS, K	00750		ROSPEC		403	132000	26.16		191.16	195.65	200.25	204.96	209.77	214.70	219.75
10129416	2.42	MOORE, JAMES	00750		ROSPEC		404	150000	26.16	f	213.66	218.68	223.82	229.08	234.46	239.97	245.61
10129417	2.42	MALHOTRA, SACHIN	00750	P	ROSPEC	AVE	405	212200	26.16		291.41	298.26	305.27	312.44	319.78	327.30	334.99
10129418	2.42	PALKO, MARK S. AND PALKO, MARY ANN	00750	P	PROSPEC	AVE	406	104000	26.16	<u>+</u>	156.16	159.83	163.59	167.43	171.36	175.39	179.51
10129419	2.42	PELHAM, ERIC K. & NICOLE R.	00750	P	PROSPEC	AVE	501	212900	26.16		292.29	299.15	306.18	313.38	320.74	328.28	336.00
10129420	2.42	SHEGA, JOANNETRUSTEE	00750	L	PROSPEC			97600					155.21		162.59	166.41	170.32
10129421		KAZURA, SUSAN	00750		PROSPEC		503	106600			1	163.16	166.99		174.93	179.04	183.25
10129422		LILLY, GARY W.	00750		ROSPEC		504	170000	26.16			244.27	250.01	255.88	261.90	268.05	274.35
10129423		GORTA, JAYSON E	00750	P	PROSPEC	AVE	505	225200	26.16			314.89	322.29		337.62	345.55	353.67
10129424		BRADY, JAMES	00750		PROSPEC		506	123900				185.29	189.64	194.10	198.66	203.33	208.11
10129425	2.42	MAGRO, FRANK M & MAGRO, SUZANNE	00750		PROSPEC		601	242100				336.51	344.42	352.51	360.80	369.28	377.95
10129426	2.42	EVANS, BRADLEY PAUL & EVANS, DAWN	00750		PROSPEC	1	602	125000	26.16			186.70	191.08	195.57	200.17	204.87	209.69
10129427		TROYER, RICHARD W.	00750	P	PROSPEC	AVE	603	139400	26.16			205.12	209.94		219.92	225.09	230.38
10129428		MCLAUGHLIN PATRICK	00750	F	PROSPEC	AVE	604	213800				300.31	307.36	łł-	321.98	329.54	337.29
10129429		NYLANDER, MARK C. & PAULA T. (TRUST	00750		PROSPEC		605	225000				314.63	322.03	329.60	337.34	345.27	353.38
10129430	2.42	PADGETT, DAVID A. & MELISSAMCO-TF	00750	F	PROSPEC	AVE	606	110000	26,16	137.50	163,66	167.51	171.44	175.47	179.60	183.82	188.14

				_			1				070.40	000.05	200 20	200 00	303.05	310,17	317,46
10129431			00750		PROSPEC		701	200000	26.16	250.00	276.16	282.65	289.29	296.09	254.90	260.89	267.02
10129432	2.42		00750		PROSPEC		702	164900	26.16	206.13	232.29	237.74	243.33	249.05	254.90	280.89	233.40
10129433	2.42		00750		PROSPEC		703	141500	26.16	176.88	203.04	207.81	212.69	217.69			
10129434	2.42		00750		PROSPEC		704	165000	26,16	206.25	232.41	237.87	243,46	249.18	255.04	261.03	267.17
10129435	2.42	THOMAS, JEFFREY C. (TRUSTEE)	00750		PROSPEC		705	262300	26,16	327.88	354.04	362.36	370,87	379.59	388,51	397.64	406.98
10129436	2.42	TURK, KELLY L.	00750	_	PROSPEC		706	136900	26.16	171.13	197.29	201.92	206.67	211.52	216.49	221.58	226.79
10129437	2.42	OAKLAND, BENJAMIN STEVEN	00750		PROSPEC	AVE	801	235000	26.16	293.75	319.91	327.43	335,12	343.00	351.06	359.31	367,75
10129438	2.42	WAYNE & KAREN CO TRUSTEES	00750		PROSPEC	AVE	802	148800	26.16	186.00	212.16	217.15	222.25	227.47	232.82	238.29	243.89
10129439	2.42	LAVIS, JACOB C.	00750		PROSPEC	AVE	803	344000	26.16	430.00	456.16	466.88	477.85	489.08	500.57	512.34	524.38
10129440	2.42	PROSPECT HURON POINTE, LLC	00750		PROSPEC	AVE	804	328600	26.16	410.75	436.91	447.18	457.69	468.44	479.45	490.72	502.25
10129441	2.42	SEKULIC, MIROSLAV	00750		PROSPEC	AVE	805	249600	26,16	312.00	338.16	346.11	354.24	362.57	371.09	379.81	388.73
10129442	2.42	PROSPECT HURON POINTE, LLC	00750		PROSPEC	AVE	806	141500	26.16	176.88	203.04	207.81	212.69	217.69	222.80	228.04	233.40
10131001	677,96	CLEVELAND THERMAL GENERATION, LLC	02274		CANAL	RD		4472900	7328.75	5591.13	12919.87	13223.49	13534,24	13852.30	14177.83	14511.00	14852.01
10131023	22.7	LAPINE HAROLD S TRS			EAGLE RA	MP		5100	245.39	6.38	251.76	257.68	263.73	269.93	276.27	282.77	289.41
10131024	336.98	THE GREATER CLEVELAND TRANSIT AUT	HORITY		CANAL	RD		505000	3642.75	631.25	4274.00	4374.44	4477.24	4582.46	4690.15	4800,36	4913.17
10131034		GREATER CLEVELAND REGIONAL TRANS			CANAL ·	RD		164100	3916.03	205.13	4121.16	4218.00	4317.13	4418.58	4522.41	4628.69	4737.47
10133001		GREATER CLEVELAND DOMED	650		HURON	RD		45247100	11480.22	56558,88	68039.10	69638.01	71274.51	72949.46	74663.77	76418.37	78214.20
10133002		GATEWAY ECONOMIC DEVELOPMENT CO	02401-0212	25	ONTARIO	ST		216415000	21663.24	93750.00	115413.24	118125.45	120901.40	123742.58	126650.53	129626.82	132673.05
10133003			00000		BOLIVAR	RD		1993300	3361.91	see 10133002	3361.91	3440.91	3521.78	3604.54	3689.24	3775.94	3864.68
10134001		TWAIN GL XX, LLC		Е	9	ST		28286300	10572.18	35357.88	45930.06	47009,41	48114.13	49244.81	50402.07	51586,52	52798.80
10134012					9	ST		50049900	7573.27	69270,69	76843.96	78649.79	80498.06	82389.77	84325.93	86307.59	88335.81
10134012			01000		ST CLAIR	AVE		8100000	6484.38	see 10134012	6484.38	6636,76	6792.73	6952.35	7115.73	7282.95	7454.10
10134016		E12 LLC				AVE		2683200	6012.74	see 10134012	6012.74	6154.04	6298.66	6446.68	6598.17	6753.23	6911.93
			65-75		ERIEVIEW			3702500	4215,90	4628,13	8844.03	9051,86	9264.58	9482.30	9705.13	9933.20	10166.63
10134044		ALTO 55 ERIEVIEW LLC	00-10		BETHEL		<u>+</u>	697500	2994.37	871.88	3866.25	3957.10	4050.09	4145.27	4242.68	4342.39	4444.43
10134048			00055		ERIEVIEW		1	1530000	2639,80	1912.50	4552.30	4659,28	4768.77	4880.84	4995.54	5112.94	5233.09
10134051			01000		LAKESIDE		1	4083900	6668,91	5104.88	11773.78	12050,46	12333.65	12623,49	12920.14	13223.77	13534.52
10134056			1060		LAKESIDE			1665900	1070.19	2082.38	3152,57	3226.65	3302.48	3380.08	3459.52	3540.82	3624.02
10134060			1180		LAKESIDE		+	2400000	4664.08	3000.00	7664.08	7844,19	8028.53	8217.20	8410.30	8607.94	8810.23
10134061		TWAIN GL XX LLC			LAKESIDE			353700	2545.43	442.13	2987,56	3057.76	3129.62	3203,17	3278,44	3355.48	3434,34
10134063	235.47	ERIEVIEW SECOND CORP	04004	E		ST	+	14879800	3561.90	18599.75	22161.65	22682.44	23215.48	23761.04	24319.43	24890.94	25475.87
10134301	329.5				9 ERIEVIEW		2-A	1099200	3561.90	1374.00	4935.90	5051.89	5170.61	5292.12	5416.48	5543.77	5674.05
10134302	329.5		100			ST	12-M	4018400	3561.90	5023.00	8584,90	8786.64	8993,13	9204.46	9420,77	9642,16	9868,75
10134303		ERIEVIEW TOWER LLC		-	9			4018400	3561.90	569,13	4131.02	4228,10	4327,46	4429.15	4533.24	4639.77	4748.81
10134304				E	9	ST	-		0.00	7909.00	7909.00	8094.86	8285.09	8479.79	8679.07	8883.02	9091.77
10134305		YMCA OF GREATER CLEVELAND	100		ERIEVIEW	07	5	6327200	4475.34	6869,75	11345.09	11611.70	11884.57	12163.86	12449.71	12742.28	13041.72
10135001		HOBAN EDWARD F	1405-1417			ST		5495800			12437.65	12729.94	13029.09	13335.27	13648.65	13969.39	14297.68
10135004		1717 EAST 9TH LLC		E		ST		6833900	3895.28	8542.38		23819.44	24379.20	24952.11	25538.49	26138.64	26752.90
10135005	534	WALNUT REALTY HOLDING COMPANY		E		ST		14000000	5772.54	17500.00	23272.54 19312.76	19766.61	20231.13	20706.56	21193.16	21691.20	22200.94
10135008	458.5	PAL PV HUNTINGTON, LLC	00999		CHESTER			11485100	4956.39	14356.38		841.30	861.07	881.30	902.01	923.21	944.91
10135009		CLEVELAND CITY OF		L	CHESTER		<b>_</b>	372200	356.73	465.25	821.98	10027.91	10263.56	10504.75	10751.62	11004.28	11262.88
10135018	386	WALNUT REALTY HOLDING COMPANY, LL	01111		CHESTER			4500000	4172.66	5625.00	9797.66		861.07	881.30	902.01	923,21	944.91
10135020	33	CLEVELAND CITY OF			CHESTER			372200	356.73		821.98	841.30			895,70	916,75	938.30
10135021	33	CLEVELAND CITY OF			CHESTER		.l	367600	356.73		816.23	835.41	855.04	875.14		777.34	795.61
10135022	33	CLEVELAND CITY OF			CHESTER	<u></u>		268300	356.73	335.38	692.11	708.37	725.02	742.05	759,49		
10135023	24.5	CLEVELAND CITY OF			CHESTER	AVE		264600	264.85	330.75	595.60	609.59	623.92	638,58	653.59	668.94	684.66
10135024	154	CLEVELAND CITY OF			CHESTER			520000			2314.74	2369.14	2424.81		2540.12	2599.81	2660.90
10135025	222.8	CLEVELAND CTY OF		<u> </u>	WALNUT			1225600	2408.47			4033.07	4127.85	· · · · · · · · · · · · · · · · · · ·	4324.13	4425.75	4529.76
10135026	99	CLEVELAND CTY OF			WALNUT		ļ	1552300	1070.19		3010.57	3081.31	3153.72		3303.69	3381.33	3460.79
10135031		PAL PV HUNTINGTON, LLC			WALNUT	AVE		514900	563.96		1207.58	1235.96	1265.01		1325,16	1356.30	1388.17
10135032		COMM 2014-UBS3 SUPERIOR AVENUE EA	01100		SUPERIOF	AVE		5905800		+		11040.90			11837.72	12115.91	12400.63
10135036		COMM 2014-UBS3 SUPERIOR AVENUE EA			SUPERIOF			41136000	5761.95		57181.95	58525.72	59901.08		62749.51	64224.12	65733.39
10135038		HICKEY JAMES A BISHOP	01111		SUPERIOF	AVE		52000000	7322.91	63750.00	71072.91	72743.12	74452.59		77992.98	79825.81	81701.72
10135043		PILLA ANTHONY M BISHOP			ROCKWEL			56400	227.01			304.50	311.66		326.48	334.15	342.00
10135045		HICKEY JAMES B	01100	[	ROCKWEL	RD		2070900	1830.13	2588.63	4418.76	4522.60	4628.88		4848.99	4962.94	5079.57
10135046		1717 EAST 9TH LLC	1717	Е	9	ST		24111100	4148.77	30138.88	34287.64	35093.40	35918,10		37626.09	38510.30	39415,29
10136001		HH CLEVELAND HUNTINGTON L.P.	01100-02	1	CHESTER	_	1	1594200	713.46	1992.75	2706.21	2769.81	2834.90	2901.52	2969.70	3039.49	3110.92
10130001	00		1	<b>.</b>					A								

			r r		TEDIA	<i>(</i> -		700000	740.40	075 75	4580.04	1000 50	1664.78	1702.00	4742.04	1784.93	1000.07
10136002		HH CLEVELAND HUNTINGTON L.P.	01110					700600	713.46 356.73	875.75		1626.56	1549.44	1703.90	1743.94		1826.87
10136003		CHESTER/12, LTD	01118	_	TER AV			897900		1122.38	1479.11	1513.86		1585.85	1623.12	1661.26	
10136004			01120		TER AV		-+	897900	356.73	1122.38	1479.11	1513.86	1549.44	1585.85	1623.12	1661.26	1700.30
10136005	202.66		01120-0113		TER AV			1935900	2190.75	2419.88	4610.63	4718.98	4829.88	4943.38	5059.55	5178.45	5300.14
10136006		STATLER CLEVELAND HOLDING, LLC	1127	EUCI				29323100	5774.49	36653.88	42428.36	43425,43	44445.92	45490.40	46559.43	47653.58	48773.43
10136009		EUCLID AVENUE GARAGE LLC	01111	HICK			REAF	2370500	0.00	2963.13	2963.13	3032.76	3104.03	3176.97	3251.63	3328.05	3406.25
10136010		EUCLID AVENUE GARAGE LLC	ļl	EUCL				129500	0.00	161.88	161.88	165.68	169.57	173.56	177.64	181.81	186.08
10136013		HH CLEVELAND HUNTINGTON L.P.	00909-0092					20205200	8645.95	25256,50	33902.45	34699,15	35514.58	36349.18	37203.38	38077,66	38972.49
10136014	0	TOWER GROUND LLC		EUCL				1100		see 10136314	0.00	0.00	0.00	0.00	0.00	0.00	0.00
10136016	90,43	C.R. TRUMAN, L.P.	01020-1030					4689200	977.55	5861.50	6839.05	6999.77	7164.26	7332.62	7504.94	7681.30	7861.81
10136017	89	C.R. EUCLID, LLC	01104-0111	0 EUCL				963300	962.09	1204.13	2166.22	2217.12	2269.22	2322.55	2377.13	2432.99	2490.17
10136019	150	CLEVELAND-CUYAHOGA COUNTY PORT	01118-0114	B EUCL	D AV	/E		17100700	1621.50	21375.88	22997.38	23537.81	24090.95	24657.09	25236.53	25829.59	26436.58
10136021	33	1025 HURON ROAD, LLC	01025	HUR	N RD	>		574800	356,73	718.50	1075.23	1100.50	1126.36	1152.83	1179.92	1207.65	1236.03
10136022	110	PLAYHOUSE ASSOCIATES, LTD.	01001	HURC	N RC			5931300	1189,10	7414.13	8603.23	8805.40	9012.33	9224.12	9440.88	9662.74	9889.82
10136023	36	GB 921 HURON ROAD LLC	00921	HURC	N RC	2		870700	389.16	1088.38	1477.54	1512.26	1547.80	1584.17	1621.40	1659.50	1698.50
10136026	364.42	CUYAHOGA COUNTY	2073	Ξ	9 ST			1138500	3939,38	1423.13	5362.51	5488,52	5617.50	5749.52	5884.63	6022.92	6164.46
10136028	305	OSBOURN SQUARE LMT. PTSHP.	1018	HURC	N RC	>		1876000	3297,05	2345.00	5642.05	5774.64	5910.34	6049.24	6191.39	6336.89	6485.81
10136029	98	OSBOURN SQUARE LMT. PTSHP.	1020	HURC	N RD			2174600	1059.38	2718.25	3777.63	3866.40	3957.26	4050.26	4145.44	4242.86	4342.57
10136030	69.11	1030 HURON PARKING, LTD.	01405	HUR	N RC			162000	747.08	202.50	949.58	971.89	994.73	1018.11	1042.04	1066.52	1091.59
10136031	46	GATEWAY AT PLAYHOUSE SQUARE		HURC	N RD	)		134400	497.26	168.00	665.26	680.89	696.89	713.27	730.03	747.19	764.75
10136032	46	1030 HURON PARKING, LTD.		PROS	PECAV	/E		119900	497.26	149.88	647.14	662.34	677.91	693.84	710.14	726.83	743.91
10136033	46	1030 HURON PARKING, LTD.		PROS	PECIAV	/E		123700	497.26	154.63	651.89	667.20	682.88	698.93	715.36	732.17	749.37
10136034	286.2	1201 PROSPECT AVENUE LTD		PROS	PECAV	/E		3482700	3093,82	4353,38	7447.20	7622.21	7801.33	7984.66	8172.30	8364.35	8560.91
10136035	40	1201 PROSPECT AVENUE LTD	01110	HURC	N RD	5		704600	432.40	880,75	1313.15	1344.01	1375.59	1407.92	1441.01	1474.87	1509,53
10136036	29	1201 PROSPECT AVENUE LTD		PROS	PECIAV	/E		352300	313,49	440.38	753.87	771.58	789.71	808.27	827.27	846.71	866.60
10136037		1201 PROSPECT AVENUE LTD		PROS	PECIAV	/E		412600	399,97	515.75	915.72	937,24	959.26	981.81	1004.88	1028,49	1052.66
10136038			01144	PROS	PECIAV	/E		369300	745,89	461.63	1207.52	1235,89	1264.94	1294.66	1325.09	1356.23	1388.10
10136039		1138 PROSPECT, LLC.	01138	PROS	PECAV	/E		301700	745.89	377.13	1123.02	1149.41	1176.42	1204.06	1232.36	1261.32	1290.96
10136040		1122 PROSPECT AVE., LLC.	01122		PECIAV			1106300	1178.29	1382.88	2561.17	2621.35	2682.95	2746.00	2810.53	2876,58	2944.18
10136041		1104 PROSPECT REDEVELOPMENT LLC		PROS	PECT &	BOLIN	VAR	240700	908.04	300.88	1208.92	1237.32	1266.40	1296.16	1326.62	1357.80	1389.71
10136042			00000	BOLI				468600	1147,81	585.75	1733.56	1774.29	1815.99	1858.67	1902.34	1947.05	1992.81
10136043		WINTON CARTER LLC	01012		PECIAV	/E		7925600	3647.62	9907.00	13554.62	13873,15	14199.17	14532.85	14874.37	15223.92	15581.68
10136045		GEIS PROSPECT HURON GARAGE LLC	01016		PECIAV			659500	710,76	824,38	1535,13	1571.21	1608.13	1645.92	1684.60	1724.19	1764.71
10136046		GEIS PROSPECT HURON GARAGE LLC	00944		PECIAV			917500	850,42	1146.88	1997.30	2044.23	2092.27	2141.44	2191.77	2243.27	2295.99
10136047		GEIS TOWER GARAGE, LLC	02123		ST			11877500	4042.72	14846.88	18889.60	19333.50	19787.84	20252.86	20728.80	21215.92	21714.50
10136048		GEIS TOWER GARAGE, LLC			ST			836600	756.70	1045,75	1802,45	1844.81	1888,16	1932.53	1977,95	2024.43	2072.00
10136049			02173	BOLI				261600	308.09	327.00	635.09	650,01	665.28	680.92	696.92	713.30	730.06
10136050		GEIS PROSPECT HURON GARAGE LLC		BOLI				423000	778,32	528.75	1307.07	1337.79	1369.22	1401.40	1434.33	1468.04	1502.54
10136054			02173		ST			1634900	2240.37	2043.63	4284.00	4384.67	4487.71	4593,17	4701,11	4811.59	4924.66
10136055		PERKINS 55, LLC						240100	752.81	300.13	1052.93	1077.68	1103.00	1128.92	1155.45	1182.61	1210.40
10136055			01101	EUCL				30834600	2616.02	38543.25	41159.27	42126.51	43116.49	44129.72	45166.77	46228.19	47314.55
10136301		1010 EUCLID LLC	00900	EUCL				968600		see 10136314	275.24	281.71	288.33	295.11	302.04	309.14	316.41
10136301		1010 EUCLID LLC		EUCL				1649400		see 10136314	275.24	281.71	288.33	295,11	302.04	309,14	316.41
10136302		1010 EUCLID LLC		EUCL				1046800		see 10136314	275.24	281.71	288.33	295.11	302.04	309,14	316.41
		1010 EUCLID LLC		EUCL				482700		see 10136314	275.24	281.71	288.33	295.11	302.04	309,14	316,41
10136304				_				242900		see 10136314	275.24	281.71	288.33	295.11	302.04	309.14	316.41
10136305		1010 EUCLID LLC 1010 EUCLID LLC	01010	EUCL				1395500		see 10136314	275.24	281.71	288.33	295.11	302.04	309.14	316.41
10136306			01010	EUCL				1598200		see 10136314	275.24	281.71	288.33	295.11	302.04	309.14	316.41
10136307				EUCL				839900		see 10136314	275.24	281.71	288.33	295.11	302.04	309.14	316.41
10136308			01010	EUCL				839900		see 10136314	275.24	281.71	288.33	295.11	302.04	309,14	316.41
10136309			01010					9306200		see 10136314	275.24	281.71	288.33	295.11	302.04	309.14	316.41
10136310			01010	EUCL						see 10136314	275.24	281.71	288.33	295.11	302.04	309.14	316,41
10136311		CLEVELAND-CUYAHOGA COUNTY PORT		<u>=  9</u>	ST			170000		see 10136314	275.24	281.71	288.33	295.11	302.04	309.14	316.41
10136312		CLEVELAND-CUYAHOGA COUNTY PORT			ST			356500		see 10136314	275.24	281.71	288.33	295.11	302.04	309,14	316.41
10136313		CLEVELAND-CUYAHOGA COUNTY PORT			ST			2006600			275.24 72299.87	73998.92	268.33	77517.74	79339.40	81203.88	83112.17
10136314		CLEVELAND-CUYAHOGA COUNTY PORT			ST			22708500	275.24			281.71	288.33	295.11	302.04	309,14	316.41
10136315	25.462	CLEVELAND-CUYAHOGA COUNTY PORT A	NUTHORITY	- la	ST			21093100	2/5.24	see 10136314	275.24	201.71	200,33	200.11	002.04	505,14	010.41

				_ 1	<u> </u>		<b>.</b>				075.04	004 74	000.00	005.44	202.04	200.14	246.44
10136316		CLEVELAND-CUYAHOGA COUNTY PORT				ST		1500		see 10136314	275.24	281.71	288.33	295.11 295.11	302.04	309.14	316.41 316.41
10136317		CLEVELAND-CUYAHOGA COUNTY PORT				ST		1500		see 10136314	275.24	281.71	288,33		302.04	309.14	
10136318		CLEVELAND-CUYAHOGA COUNTY PORT		-		ST		317200		see 10136314	275.24	281.71	288.33	295.11	302.04	309.14	316.41 316.41
10136319		CLEVELAND-CUYAHOGA COUNTY PORT		_		ST		213300		see 10136314	275.24	281.71	288,33	295.11	302.04	309.14	
10136320	4.47	1104 PROSPECT REDEVELOPEMENT LLC			PROSPEC		103	349400	48.32	436.75	485.07	496.47	508.14	520.08	532.30	544.81	557.61
10136321	4.47	1104 PROSPECT REDEVELOPEMENT LLC			PROSPEC		201	150000	48.32	187.50	235.82	241.36	247.03	252.84	258.78	264.86	271.09
10136322	4.47	1104 PROSPECT REDEVELOPEMENT LLC			PROSPEC		202	194100	48,32	242.63	290.95	297.78	304.78	311.94	319.27	326.78	334.46
10136323	4.47	1104 PROSPECT REDEVELOPEMENT LLC			PROSPEC		203	255900	48,32	319.88	368.20	376.85	385.70	394.77	404.05	413.54	423.26
10136324	4.47	1104 PROSPECT REDEVELOPEMENT LLC	01104		PROSPEC		204	176100	48.32	220.13	268.45	274.75	281.21	287.82	294.58	301.51	308.59
10136325	4.47				PROSPEC		205	171800	48.32	214.75	263.07	269.25	275.58	282.06	288.68	295.47	302.41
10136326	4.47	1104 PROSPECT REDEVELOPEMENT LLC	01104		PROSPEC	AVE	206	178600	48.32	223.25	271.57	277.95	284.48	291.17	298.01	305.02	312,18
10136327	4.47	MURPHY, VIRGINIA	01104		PROSPEC	AVE	301	212900	48.32	266.13	314.45	321.84	329.40	337.14	345.06	353.17	361.47
10136328	4.47	1104 PROSPECT REDEVELOPEMENT LLC	01104	-	PROSPEC		302	210600	48.32	263.25	311.57	318.89	326.39	334.06	341.91	349.94	358,17
10136329	4.47	1104 PROSPECT UNIT 303, LLC	01104		PROSPEC	AVE	303	265000	48.32	331.25	379,57	388.49	397.62	406.96	416.53	426.32	436.33
10136330	4.47	SPREY, CARLTON	01104		PROSPEC	AVE	304	190400	48.32	238.00	286.32	293.05	299.94	306.98	314.20	321.58	329.14
10136331	4.47	SHAHEEN-BAHRAINI, SABA	01104		PROSPEC	AVE	305	164200	48.32	205.25	253.57	259.53	265.63	271.87	278.26	284.80	291.49
10136332	4.47	DELLICK, JOHN T. & DELLICK, F. THERES	01104		PROSPEC	AVE	306	178600	48.32	223.25	271.57	277.95	284.48	291.17	298.01	305.02	312.18
10136333	4.47	1104 PROSPECT REDEVELOPEMENT LLC	01104		PROSPEC	AVE	401	178600	48.32	223.25	271.57	277.95	284.48	291.17	298.01	305.02	312.18
10136334	4.47	1104 PROSPECT REDEVELOPEMENT LLC	01104		PROSPEC	AVE	402	210600	48.32	263.25	311.57	318.89	326.39	334.06	341.91	349.94	358.17
10136335	4.47	1104 PROSPECT REDEVELOPEMENT LLC	01104		PROSPEC	AVE	403	196300	48.32	245.38	293.70	300.60	307.66	314.89	322.29	329.87	337.62
10136336	4.47	GEAUGA HOLDINGS LLC	01104		PROSPEC	AVE	404	157000	48.32	196.25	244.57	250.32	256.20	262.22	268,38	274.69	281,15
10136337	4.47	HODUN, EMILY ROSE	01104		PROSPEC	AVE	405	150000	48.32	187.50	235.82	241.36	247.03	252.84	258.78	264.86	271.09
10136338	4.47	GRIFF, JOHN R.	01104		PROSPEC	AVE	406	187500	48.32	234.38	282.70	289.34	296.14	303.10	310.22	317.51	324,97
10136339	4.47	1104 PROSPECT REDEVELOPEMENT LLC	01104		PROSPEC	AVE	501	238000	48,32	297.50	345.82	353.95	362.27	370.78	379,49	388.41	397.54
10136340	4.47	1104 PROSPECT REDEVELOPEMENT LLC	01104		PROSPEC	AVE	502	194100	48.32	242.63	290.95	297.78	304.78	311.94	319.27	326.78	334.46
10136341	4.47	1104 PROSPECT REDEVELOPEMENT LLC	01104		PROSPEC	AVE	503	196300	48.32	245.38	293.70	300.60	307,66	314.89	322.29	329.87	337.62
10136342	4.47	1104 PROSPECT UNIT 504, LLC	01104		PROSPEC	AVE	504	210600	48.32	263.25	311.57	318,89	326.39	334.06	341.91	349.94	358,17
10136343	4.47	1104 PROSPECT REDEVELOPEMENT LLC	01104		PROSPEC	AVE	505	196800	48.32	246.00	294.32	301.24	308.32	315.56	322.98	330.57	338.34
10136344	4.47	1104 PROSPECT REDEVELOPEMENT LLC			PROSPEC	AVE	506	210600	48.32	263.25	311.57	318.89	326.39	334.06	341.91	349.94	358.17
10136345	4.47	1104 PROSPECT REDEVELOPEMENT LLC			PROSPEC	AVE	507	219600	48.32	274.50	322.82	330.41	338,17	346.12	354.25	362.58	371.10
10137001		SPHERE APARTMENTS, LP		Е	12	ST		30000000	4388.86	37500.00	41888.86	42873.25	43880.77	44911.97	45967.40	47047.63	48153.25
10137007		ALLERTON APARTMENTS LP	01802	Е	13	ST	1	4558500	4120.02	5698.13	9818.14	10048.87	10285.01	10526.71	10774.09	11027.28	11286.42
10137008		STERLING LINDER HOLDINGS, LLC			CHESTER	AVE	1	72500	0.00	90.63	90.63	92.75	94,93	97.17	99.45	101.79	104,18
10137009		STERLING LINDER HOLDINGS, LLC	01832	Е	13	ST		1054800	1428.00	1318.50	2746.50	2811.04	2877.10	2944.72	3013.92	3084.74	3157.23
10137010		STERLING LINDER HOLDINGS, LLC	1255-1275		EUCLID	AVE		6172700	6135.76	7715.88	13851.63	14177.14	14510.31	14851.30	15200.30	15557.51	15923.11
10137011		THE UNION CLUB COMPANY	01235			AVE		1335400	908.04	1669.25	2577.29	2637.86	2699,85	2763.29	2828.23	2894.69	2962.72
10137013		UNION CLUB CO	01211			AVE		3060300	4475.34	3825.38	8300.72	8495.78	8695.43	8899.78	9108.92	9322.98	9542.07
10137018		PLAYHOUSE SQUARE DEV CORP	1260			AVE		9164000	4147.47	11455.00	15602.47	15969.13	16344.41	16728.50	17121.62	17523.98	17935.79
10137010		1220 PLAYHOUSE SQUARE LLC	01220			RD		9156000	994.52	11445.00	12439.52	12731.85	13031.05	13337.28	13650.70	13971.49	14299.82
10137020		1224 PLAYHOUSE LLC	01224			RD		1385700	356.73	1732.13	2088.86	2137.94	2188.18	2239.61	2292.24	2346.11	2401.24
10137021		GREATER CLEVELAND HOSP ASSOC	01226			RD		1865500	731.84	2331.88	3063.71	3135.71	3209.40	3284.82	3362.01	3441.02	3521.88
10137022		GCP REAL ESTATE HOLDINGS LLC	01240			RD		4757700	1059.38	5947.13	7006.51	7171.16	7339.68	7512.16	7688.70	7869.38	8054.31
10137023		RENAISSANCE CENTER LIMITED	01240			RD	1	7782800	583,74	9728.50	10312.24	10554.58	10802.61	11056.47	11316.30	11582.23	11854.41
		RENAISSANCE CENTER	01340-013			AVE	1	9944700	2529.54	12430.88	14960.42	15311.98	15671.82	16040.10	16417.05	16802.85	17197.71
10137025		RENAISSANCE CENTER	00000			CT		4540000	756,70	5675.00	6431.70	6582.84	6737.54	6895.87	7057.93	7223.79	7393.55
10137026		RENAISSANCE CENTER	00000		PROSPEC			1711200		2139.00	4706.27	4816.86	4930.06	5045.92	5164.50	5285.86	5410.08
10137027		RENAISSANCE CENTER	00000		PROSPEC		1	754900	281.06		1224.69	1253.47	1282.92	1313.07	1343.93	1375.51	1407.83
10137028		RENAISSANCE CENTER	00000		PROSPEC			1711100	670.22	2138.88	2809.10	2875.11	2942.67	3011.83	3082.60	3155.05	3229.19
10137029		1303 PROSPECT LLC	01303		PROSPEC		1	403100	421.59	503.88	925,47	947.21	969.47	992.26	1015.57	1039.44	1063.87
10137030		1227 PROSPECT AVE. LAND LEASE HOLD			PROSPEC		1	301700	421.59	377.13	798.72	817.48	836,70	856.36	876.48	897.08	918.16
10137031		1227 PROSPECT AVE. LAND LEASE HOLD 1227 PROSPECT AVE. LAND LEASE HOLD			PROSPEC		1	721900	1001.22	902.38	1903.60	1948.33	1994.12	2040.98	2088.94	2138.03	2188.28
10137032			01227		PROSPEC		+	1300000	540.50	1625.00	2165.50	2216.39	2268.47	2321.78	2376.35	2432.19	2489.35
			101213		, NOOFLO		-{				1359.06	1391.00	1423.69	1457.15	1491.39	1526.44	1562.31
10137033					PROSPEC		1	5234001	704 811	654.251	[333.001					1020.11	
10137033 10137034	65.2	1201 PROSPECT AVENUE LTD	01201		PROSPEC			523400 346900	704.81	654.25 433.63			2608.64	2669.95	2732.69	2796.91	2862.64
10137033 10137034 10137036	65.2 190.25	1201 PROSPECT AVENUE LTD MIGHTY SENSIBLE LLC	01201 01224		PROSPEC	AVE		346900	2056.60	433.63	2490.23	2548.75					2862.64 3399.47
10137033 10137034	65.2 190.25 218.73	1201 PROSPECT AVENUE LTD MIGHTY SENSIBLE LLC	01201		PROSPEC PROSPEC	AVE							2608.64 3097.84	2669.95	2732.69	2796.91	

10137042	399.74 1228 EUCLID AVENUE, LTD	1	<b>—</b>	EUCLID	AVE		0	4321.19	0,00	4321.19	4422.74	4526.67	4633,05	4741.93	4853,36	4967
10137301	17.72 WORTH, WELDON & RILEY, TRACI	01148	+	PROSPEC		A	347500	191,55	434.38	625,93	640.64	655,69	671,10	686.87	703.01	719
		01148	+-	PROSPEC		В	462800	191.55	578.50	770,05	788.15	806,67	825.63	845.03	864.89	885
10137302	17.72 DEAN, BRANDON M.	01148	+	PROSPEC	·	c	340100	191.55	425,13	616.68	631.17	646.00	661,18	676.72	692,62	708
10137303	17.72 STUMP, JEFFREY	01148	+	PROSPEC		D	380000	191.55	475.00	666.55	682.22	698,25	714.66	731.45	748.64	760
10137304	17.72 HUGEBECK, SCARLETT LISBON	01148	+	PROSPEC		F	166800	191.55	208,50	400.05	409.45	419.08	428.92	439.00	449.32	45
10137305	17.72 1148 PROSPECT PROPERTIES LLC	1228		HURON	RD		9618300	0.00	12022.88	12022.88	12305.41	12594.59	12890.56	13193,49	13503.54	1382
10137306	0 HALLE BUILDING COMMERCIAL LLC		+	EUCLID	AVE	2	22756300	0.00	28445,38	28445.38	29113.84	29798.02	30498.27	31214.98	31948.53	3269
10137307	0 HALLE BUILDING RESIDENTIAL LLC	01228				2	7743000	7253.51	9678,75		17330.17	17737.43	18154.26	18580,88	19017.53	1946
10138007	671 CLEVELAND CITY OF	230			ST		[	2237.67	1056.00	3293.67	3371.07	3450.29	3531.37	3614.36	3699.30	378
10138008	207 T & M REAL ESTATE LLC	2231		9	ST		844800				5746,98	5882.04	6020.27	6161.74	6306.54	645
10138010	213 E. 9TH STREET PARTNERS LLC	02217	E		ST		2650000	2302.53	3312.50	5615.03				0.00	0,00	04
10138011	0 1020 BOLIVAR CONDOMINIUM		4-	BOLIVAR			0	0.00	0,00	0.00	0.00	0.00	0.00			
10138013	129 MTP-BOLIVAR RESIDENCES PROPCO, L		—	BOLIVAR			456600	1394.49	570,75	1965.24	2011.42	2058.69	2107.07	2156.59	2207.27	225
10138014	199.66 MTP-BOLIVAR RESIDENCES PROPCO, L			BOLIVAR			487900	2158.32	609.88	2768.20	2833.25	2899.83	2967.98	3037.73	3109.11	318
10138015	282.3 MTP-BOLIVAR RESIDENCES PROPCO, LI	01124		BOLIVAR	AVE		549200	3051.66	686.50	3738.16	3826.01	3915.92	4007.95	4102.13	4198.53	429
10138016	50 OHIO DESK CO	01196		BOLIVAR	AVE		108500	540.50	135.63	676.13	692.01	708.28	724.92	741.96	759.39	77
10138017	120 THE CLEVELAND GRAYS ARMORY	01200		BOLIVAR	AVE		279500	1297.20	349.38	1646.58	1685.27	1724.87	1765.41	1806.89	1849.36	189
10138018	52 THE CLEVELAND GRAYS ARMORY		_	BOLIVAR	AVE		120500	562.12	150.63	712.75	729.49	746.64	764.18	782.14	800.52	81
10138019	228 THE CLEVELAND GRAYS	01234		BOLIVAR	AVE		930000	2464.68	1162.50	3627.18	3712.42	3799.66	3888.95	3980.34	4073.88	416
10138020	696.43 HANNA ANNEX LLC	01238		BOLIVAR	AVE		1679100	7528,41	2098.88	9627.28	9853.52	10085.08	10322.08	10564.65	10812.92	1100
10138301	83.09 MTP-1235 EUCLID AVENUE , LLC	01020		BOLIVAR	AVE	1	838800	898.20	1048.50	1946.70	1992.45	2039.27	2087.20	2136.25	2186.45	223
10138302	83.09 MTP-1020 BOLIVAR ROAD, LLC	01020	T	BOLIVAR	AVE	2	984000	898.20	1230.00	2128.20	2178.22	2229.40	2281.79	2335.42	2390.30	244
10138303	83.09 MTP-1020 BOLIVAR ROAD, LLC	01020	T	BOLIVAR	AVE	3	984000	898.20	1230.00	2128.20	2178.22	2229.40	2281.79	2335.42	2390.30	244
10138304	83.09 MTP-1020 BOLIVAR ROAD, LLC	01020	1	BOLIVAR	AVE	4	947900	898.20	1184.88	2083.08	2132.03	2182.13	2233.41	2285.90	2339.62	239
10201007	300 BD OF COUNTY COMMISSIONER	1275	5	LAKESIDE	AVE		2964800	3243.00	3706.00	6949.00	7112.30	7279.44	7450.51	7625,59	7804.80	79
10201008	260 CLEVELAND CITY OF	120	1	LAKESIDE	AVE		6102400	2810.60	7628.00	10438.60	10683.91	10934.98	11191.95	11454.96	11724.15	1199
10201009	312.7 HERTZ CLEVELAND NORTH POINT, LLC	00901	+	LAKESIDE	AVE		35562500	3380.29	see 10201011	3380,29	3459.72	3541.03	3624.24	3709,41	3796.58	388
10201010	188,73 CAMI HOTEL INVESTMENTS II LLC	01111	+	LAKESIDE	AVE	1	13000000	2040.17	16250.00	18290.17	18719.99	19159.91	19610.17	20071.01	20542.68	2102
10201011	612.4 HERTZ CLEVELAND NORTH POINT, LLC	01001	+	LAKESIDE	·		50762500	6620.04	85203.13	91823.17	93981.02	96189.57	98450.03	100763.60	103131.55	10555
10202003	216.17 WKYC-TV INC	01333	+	LAKESIDE	AVE		10335200	2336.80	12919.00	15255,80	15614.31	15981.25	16356.80	16741.19	17134.61	1753
10206001	696,1 CLEVELAND CITY OF	1300	1	LAKESIDE			2088200	7524.84	2610.25	10135.09	10373.27	10617.04	10866.54	11121.90	11383.27	1165
10206004	616.06 ST. CLAIR PARKING LOTS, LLC	00000	F	12	ST		1072700	6659,61	1340.88	8000.48	8188.49	8380.92	8577.88	8779.46	8985.77	919
10206047	573.87 ST, CLAIR PARKING LOTS, LLC		+	ST CLAIR			1009200	6203.53	1261.50	7465.03	7640.46	7820.01	8003.78	8191.87	8384,38	858
10206076	563.98 OHIO PARKING SYSTEMS OF CLEVELAN	01277	+	HAMILTON			1700000	6096.62	2125.00	8221.62	8414.83	8612.58	8814.98	9022.13	9234.15	94
	690.7 ST CLAIR PLACE CLEVELAND, LTD	01380	╞	13TH	STREE	± = т	6884300	7466.47	8605.38	16071.84	16449.53	16836.09	17231.74	17636.69	18051.15	184
10206125		1325	E	12	ST	T	1100	0.00	1.38	1.38	1.41	1.44	1.47	1.51	1.54	
10206126		1323	╧	ST CLAIR			0	0.00	0,00	0.00	0.00	0.00	0,00	0.00	0.00	
10206127		1211	+-			101	438900	93,94	548.63	642.56	657.66	673,12	688.94	705.13	721.70	7:
10206301	8.69 ST CLAIR 12, LLC.	-	+		AVE	101	235000	93.94	293.75	387.69	396.80	406,12	415.67	425.44	435,43	44
10206302	8.69 ST CLAIR 12, LLC.	01211	+-	ST CLAIR		+	380700	93.94	475.88	569.81	583.20	596.91	610.94	625.29	639.99	
10206303	8.69 ST CLAIR 12, LLC.	01211	+-	ST CLAIR	AVE	201		93.94	652.63	746.56	764.11	782.06	800.44	819.25	838.51	8
10206304	8.69 ST CLAIR 12, LLC.	01211	+	ST CLAIR	AVE	202	522100		274.25	368,19	376.84	385.70	394.76	404.04	413.53	42
10206305	8.69 ST CLAIR 12, LLC.	01211	+	ST CLAIR	AVE	203	219400	93.94	436.63	530.56	543.03	555.79	568.85	582.22	595,90	
10206306	8.69 ST CLAIR 12, LLC.	01211	+-	ST CLAIR	AVE	204	349300	93.94		473.44	484.56	495.95	507.61	519.54	531.74	5
10206307	8.69 ST CLAIR 12, LLC.	01211	_	ST CLAIR	AVE	205	303600	93.94	379.50			495.95	528.25	540.66	553,37	5
10206308	8.69 ST CLAIR 12, LLC.	01211		ST CLAIR	AVE	206	319000	93.94	398.75		504.27	516.12	528.25	540.66	595.20	6
10206309	8.69 ST CLAIR 12, LLC.	01211	+-	ST CLAIR		-	348800	93.94	436.00		542.39			503.76	595.20	5
10206310	8.69 ST CLAIR 12, LLC.	01211	$\perp$	ST CLAIR		208	292100	93.94	365.13		469.85	480.89	492.19		663.86	6
10206311	8.69 ST CLAIR 12, LLC.	01211		ST CLAIR		301	397700	93.94	497.13		604.95	619.17	633.72	648.61		8
10206312	8.69 ST CLAIR 12, LLC.	01211		ST CLAIR		302	508300	93.94	635.38		746.45	763.99	781.95	800.32	819.13	
10206313	8.69 ST CLAIR 12, LLC.	01211		ST CLAIR		303	219400	93.94	274.25		376.84	385.70	394.76	404.04	413.53	
10206314	8.69 ST CLAIR 12, LLC.	01211		ST CLAIR		304	290900	93.94	363.63		468.32	479.32	490.59	502.11	513.91	5
10206315	8.69 ST CLAIR 12, LLC.	01211		ST CLAIR		305	303600	93.94	379.50		484.56	495.95	507.61	519.54	531.74	5
10200313 1		01211	T	ST CLAIR	AVE	306	362300	93,94	452.88	546.81	559.66	572.82	586.28	600.05	614.16	6
10206315	8.69 ST CLAIR 12, LLC.	01211	_	101 00 11												5
	8.69 ST CLAIR 12, LLC. 8.69 ST CLAIR 12, LLC.	01211		ST CLAIR		307	286700	93.94	358.38		462.94	473.82	484.96	496,35	508.02	~~~~
10206316					AVE	307 308	286700 260600	93.94 93.94	358.38 325.75		462.94 429.55	473.82 439.65 595.73	484.96 449,98 609.73	496.35 460.55 624.06	508.02 471.38 638.73	4

		Tararr			1	1.00	000700		707.40	004.00	004 77	000.00	044.05	000.05	000 57	4040.00
10206320	8.69 ST CLAIR 12, LLC.	01211		ST CLAIR		402	629700	93.94	787.13	881,06	901.77	922,96	944.65	966.85	989.57	1012.83
10206321	8.69 ST CLAIR 12, LLC.	01211		ST CLAIR		403	263900	93.94	329.88	423.81	433.77	443.97	454.40	465.08	476.01	487.19
10206322	8.69 ST CLAIR 12, LLC.	01211	_	ST CLAIR		404	290900	93.94	363.63	457.56	468.32	479.32	490.59	502.11	513.91	525.99
10206323	8.69 ST CLAIR 12, LLC.	01211		ST CLAIR		405	355100	93.94	443.88	537,81	550.45	563.39	576.63	590.18	604.05	618,24
10206324	8.69 ST CLAIR 12, LLC.	01211		ST CLAIR		406	329300	93,94	411.63	505,56	517.44	529.60	542.05	554.79	567.83	581.17
10206325	8.69 ST CLAIR 12, LLC.	01211	_	ST CLAIR		407	286700	93.94	358,38	452.31	462.94	473.82	484.96	496.35	508.02	519.96
10206326	8.69 ST CLAIR 12, LLC.	01211		ST CLAIR		408	260600	93,94	325,75	419.69	429.55	439.65	449.98	460.55	471.38	482,45
10206327	8.69 ST CLAIR 12, LLC.	01211		ST CLAIR		702	530500	93.94	663.13	757.06	774.85	793.06	811.70	830.78	850.30	870.28
10206328	8.69 ST CLAIR 12, LLC.	01211		ST CLAIR	AVE	502	426900	93.94	533.63	627.56	642.31	657.41	672.86	688.67	704.85	721.41
10206329	8.69 ST CLAIR 12, LLC.	01211		ST CLAIR		501	405400	93.94	506.75	600.69	614.81	629.25	644.04	659.18	674.67	690.52
10206330	8.69 ST CLAIR 12, LLC.	01211		ST CLAIR	AVE	503	219400	93.94	274.25	368.19	376.84	385.70	394.76	404.04	413.53	423.25
10206331	8.69 ST CLAIR 12, LLC.	01211		ST CLAIR	AVE	504	290900	93.94	363.63	457.56	468.32	479.32	490.59	502.11	513.91	525.99
10206332	8.69 ST CLAIR 12, LLC.	01211		ST CLAIR	AVE	505	303600	93.94	379.50	473.44	484.56	495.95	507.61	519.54	531.74	544.24
10206333	8.69 ST CLAIR 12, LLC.	01211		ST CLAIR	AVE	506	311900	93.94	389.88	483.81	495.18	506,82	518,73	530.92	543.40	556,17
10206334	8.69 ST CLAIR 12, LLC.	01211		ST CLAIR	AVE	507	286700	93.94	358.38	452.31	462.94	473.82	484.96	496.35	508.02	519.96
10206335	8.69 ST CLAIR 12, LLC.	01211		ST CLAIR	AVE	508	260600	93.94	325.75	419.69	429.55	439.65	449.98	460.55	471.38	482.45
10206336	8.69 ST CLAIR 12, LLC.	01211		ST CLAIR	AVE	601	380600	93.94	475.75	569.69	583.08	596,78	610,80	625.16	639.85	654.88
10206337	8.69 ST CLAIR 12, LLC.	01211		ST CLAIR	AVE	602	451800	93.94	564.75	658.69	674.17	690.01	706.23	722.82	739.81	757.19
10206338	8.69 ST CLAIR 12, LLC.	01211		ST CLAIR	AVE	603	219400	93.94	274.25	368.19	376.84	385.70	394.76	404.04	413.53	423.25
10206339	8.69 ST CLAIR 12, LLC.	01211		ST CLAIR	AVE	604	290900	93.94	363.63	457.56	468,32	479.32	490,59	502.11	513.91	525.99
10206340	8.69 ST CLAIR 12, LLC.	01211		ST CLAIR	AVE	605	303600	93,94	379.50	473.44	484.56	495.95	507.61	519.54	531.74	544.24
10206341	8.69 ST CLAIR 12, LLC.	01211			AVE	606	329300	93.94	411.63	505.56	517.44	529.60	542.05	554,79	567.83	581,17
10206342	8.69 ST CLAIR 12, LLC.	01211			AVE	607	286700	93,94	358,38	452.31	462.94	473.82	484.96	496.35	508.02	519.96
10206343	8,69 ST CLAIR 12, LLC.	01211			AVE	608	260600	93,94	325.75	419,69	429,55	439,65	449.98	460.55	471,38	482.45
10206344	8.69 ST CLAIR 12. LLC.	01211			<b> </b>	701	376500	93.94	470.63	564.56	577.83	591.41	605.31	619.53	634.09	648,99
10206345	8.69 ST CLAIR 12, LLC.	01211	+		AVE	703	219400	93.94	274.25	368.19	376.84	385,70	394.76	404.04	413.53	423.25
10206346	8,69 ST CLAIR 12, LLC.	01211		ST CLAIR		704	352100	93.94	440.13	534.06	546.61	559.46	572,61	586.06	599.84	613.93
10206347	8.69 ST CLAIR 12, LLC.	01211		ST CLAIR		705	533300	93.94	666.63	760,56	778.44	796.73	815.45	834.62	854.23	874.30
10206348	8.69 ST CLAIR 12, LLC.	01211		ST CLAIR		706	277500	93.94	346.88	440.81	451.17	461.78	472.63	483,73	495,10	506.74
10206349	8.69 ST CLAIR 12, LLC.	01211		ST CLAIR		707	250500	93,94	313.13	407.06	416.63	426,42	436,44	446.70	457.20	467.94
10206350	8,69 ST CLAIR 12, LLC.	01211		ST CLAIR	t	801	376500	93.94	470.63	564,56	577.83	591.41	605.31	619.53	634.09	648.99
10206351	8.69 ST CLAIR 12, LLC.	01211			AVE	802	451800	93.94	564.75	658.69	674.17	690.01	706,23	722.82	739.81	757.19
		01211		ST CLAIR		803	219400	93,94	274.25	368,19	376.84	385.70	394,76	404.04	413.53	423.25
10206352	8.69 ST CLAIR 12, LLC.	01211			AVE	804	352100	93.94	440.13	534.06	546.61	559.46	572.61	586.06	599.84	613.93
10206353	8.69 ST CLAIR 12, LLC.			ST CLAIR		805	533300	93.94	666.63	760.56	778.44	796.73	815.45	834.62	854.23	874,30
10206354	8.69 ST CLAIR 12, LLC.	01211					277500	93.94	346,88	440.81	451,17	461.78	472.63	483,73	495,10	506.74
10206355	8.69 ST CLAIR 12, LLC.	01211				806		93.94	313.13	440.81	416.63	426.42	436,44	446.70	457.20	467.94
10206356	8.69 ST CLAIR 12, LLC.	01211			AVE	807	250500		794,75	888.69	909.57	930,95	952.83	975.22	998.13	1021.59
10206357	8.69 ST CLAIR 12, LLC.	01211			AVE	901	635800	93.94 93.94	886,13	980.06	1003.10	1026.67	1050.79	1075.49	1100,76	1126,63
10206358	8.69 SKIBA, SCOTT & RACHEL	01211		ST CLAIR		902	708900				695,66	712.01	728.74	745.87	763.40	781.33
10206359	8.69 ST CLAIR 12, LLC.	01211			AVE	903	468600	93.94	585.75	679.69		795.81	814.52	833.66	853.25	873.30
10206360	8.69 ST CLAIR 12, LLC.	01211		ST CLAIR		904	532600	93.94	665.75	759.69	777.54	795.81	814.52 769.48	787.57	806.08	873.30
10206361	8,69 ST CLAIR 12, LLC.	01211			AVE	905	499000	93.94	623.75	717.69		923.35		967.26	989,99	
10206362	8.69 ST CLAIR 12, LLC.	01211		ST CLAIR		906	630000	93.94	787,50	881.44	902.15		945.05	856,56	876.69	1013.26 897.30
10206363	8.69 ST CLAIR 12, LLC.	01211			AVE	907	549300	93.94	686.63	780.56	798.91	817.68	836.90			
10206364	8.69 ST CLAIR 12, LLC.	01211		ST CLAIR		908	543400	93.94	679.25	773.19	791.36	809.96	828.99	848.47	868.41	888.82
10206365	8.69 EAST 12TH APARTMENTS, LLC	01325			ST		584400	93.94	730,50	824.44	843.81	863.64	883,94	904.71	925.97	947,73
10206366	8.69 EAST 12TH APARTMENTS, LLC	1325	E	12	AVE		685600	93.94	857.00	950.94	973.29	996.16	1019.57	1043.53	1068.05	1093.15
10206367	8.69 HAMILTON AVENUE PROPERTIES, LLC			HAMILTON			48800	93.94	61.00	154.94	158.58	162.31	166.12	170.02	174.02	178.11
10206368	8.69 EAST 12TH APARTMENTS, LLC	01325		12	ST		1363500	93.94	1704.38	1798.31	1840.57	1883.83	1928.10	1973.41	2019.78	2067.25
10206369	8.69 HAMILTON AVENUE PROPERTIES, LLC	<u> </u>		ST CLAIR		1	2200	93.94	2.75	96,69	98,96	101.29	103.67	106.10	108.60	111.15
10206370	8.69 HAMILTON AVENUE PROPERTIES, LLC			HAMILTON			1100	93.94	1.38	95.31	97.55	99.85	102.19	104.59	107.05	109.57
10206371	8.69 EAST 12TH APARTMENTS, LLC	1325	E	12	ST		4090600	93.94	5113.25	5207.19	5329.56	5454.80	5582.99	5714.19	5848.47	5985.91
10206372	8.69 HAMILTON AVENUE PROPERTIES, LLC			HAMILTON	AVE		6600	93.94	8.25	102.19	104.59	107.05	109.56	112.14	114.77	117.47
10206373	8.69 HAMILTON AVENUE PROPERTIES, LLC			HAMILTON	AVE		1100	93.94	1.38	95.31	97.55	99.85	102.19	104.59	107.05	109.57
10206374	8.69 EAST 12TH APARTMENTS, LLC		E		ST		1100	93.94	1.38	95.31	97,55	99.85	102.19	104.59	107.05	109.57
10206375	8.69 HAMILTON AVENUE PROPERTIES, LLC			HAMILTON	AVE		1100	93.94	1.38	95.31	97.55	99.85	102.19	104.59	107.05	109.57
·																

L600/07         6.60/04AL TO AVARUME PROPERTIELLC         IPMUITO/AVE         100         81.8         1.18         66.3         97.5         88.6         102.6         87.6         000.5           000007         6.60/04AL TO TAVARUME PROPERTIELLC         ID         ID </th <th></th> <th></th> <th></th> <th>T</th> <th></th> <th>1</th> <th>1</th> <th>1 4400</th> <th></th> <th>1</th> <th>05.04</th> <th>07.55</th> <th>00.05</th> <th>402.40</th> <th>104.50</th> <th>107.05</th> <th>100 57</th>				T		1	1	1 4400		1	05.04	07.55	00.05	402.40	104.50	107.05	100 57
Display         Bits         Healt TON VARUE PROPERTIES, LLC         Healt TON VARUE	10206376	8.69 HAMILTON AVENUE PROPERTIES, LLC						1100	93.94		95,31	97.55	99.85	102.19	104.59	107.05	109.57
Display         Big Human Toward Perpensional Line         Parket Toward         Time         T				IE.	·												
0022001         02228         1215         02126         1127         1177	10206378	· · · · · · · · · · · · · · · · · · ·		_													
0022200         198.4 (Piscene A PMT Name) T10         0701         12         2         17         4553000         199.4 (Pis 17)         9901 T2         1990 T2	10206379			<u> </u>			_										
122209         1423         121000         15100         4600.3         1510.0         6635.6         5983.0         5985.0         9987.0         9987.0         6800.0         1500.0 <td>10222001</td> <td>424.56 1215 SUPERIOR HOLDINGS LLC</td> <td></td> <td></td> <td></td> <td></td> <td>_</td> <td></td>	10222001	424.56 1215 SUPERIOR HOLDINGS LLC					_										
1022290         102239         102239         102239         102300         101300         114430         119300         114400         119300         114430         119300         114430         119300         1144300         1193000         1193	10222003	1564.74 RESERVE APARTMENTS, LTD	01701	E	<u> </u>		_ <b>_</b>			·····							
Inspecta         Inspecta         Directod         Directod         State         Directod         Directod <thdirectod< th="">         Directod         Directod<td>10222013</td><td>426.4 CLEVE CITY OF</td><td></td><td></td><td>CHESTER</td><td>AVE</td><td>_</td><td></td><td>4609.38</td><td></td><td></td><td></td><td></td><td></td><td></td><td></td><td></td></thdirectod<>	10222013	426.4 CLEVE CITY OF			CHESTER	AVE	_		4609.38								
1022204         241 (21) AUX SUPERICA AVENUELLC.         01233         SUPERICA (20)         01232         012332         012332         01232<	10222039	199.9 1261 SUPERIOR AVENUE LLC	01261		SUPERIO	FAVE		1440000	2160.92	1800.00	3960,92						
122209         232         215         12000000000000000000000000000000000000	10222040	156 EASTWIND, LLC	01241		SUPERIO	FAVE		1834800	1686.36	2293.50	3979.86	4073.39	4169.11	4267.09	4367.36		
International Construction         Image: Construction of the construction	10222041	48 12TH AND SUPERIOR AVENUE LLC.	01231		SUPERIO	FAVE		400000	518.88	500.00	1018.88	1042.82	1067.33	1092.41			
0022006         000000000000000000000000000000000000	10222056	23.72 1215 SUPERIOR HOLDINGS LLC			ROCKWE	<b>L</b> AVE		142300	256,41	177.88	434.29	444.49	454,94	465.63	476.57	487.77	499.24
1022209         0         DESERVE SQUARE APARTMENTS, ITD         E         12         ST         12000         0.00         0	10222057	0 RESERVE SQUARE APARTMENTS, LTD		E	12	ST		11646000	0.00	see 10222003	0.00	0.00	0.00	0.00	0.00	0.00	0.00
10222060         10         ESEMPL SQUARE APARTMENTS, LTD         0000         E         12         ST         0000         0.0000         0.0000         0.0000 </td <td>10222058</td> <td>0 RESERVE SQUARE APARTMENTS, LTD</td> <td></td> <td>E</td> <td>12</td> <td>ST</td> <td></td> <td>663200</td> <td>0.00</td> <td>see 10222003</td> <td>0.00</td> <td>0.00</td> <td>0.00</td> <td>0.00</td> <td>0.00</td> <td>0.00</td> <td>0.00</td>	10222058	0 RESERVE SQUARE APARTMENTS, LTD		E	12	ST		663200	0.00	see 10222003	0.00	0.00	0.00	0.00	0.00	0.00	0.00
10222001         0         0         0.00         0	10222059	0 RESERVE SQUARE APARTMENTS, LTD		E	12	ST		28500	0.00	see 10222003	0.00	0.00	0.00	0.00	0.00	0.00	0.00
1022302         244.30         MAUNT ENTERPRISES LLC         01444         PAYNE         AVE         448800         298.75         322.88         337.827         345.88         953.97         397.827 <t< td=""><td>10222060</td><td>0 RESERVE SQUARE APARTMENTS, LTD</td><td>00000</td><td>Ε</td><td>12</td><td>ST</td><td>T</td><td>1000</td><td>0.00</td><td>see 10222003</td><td>0.00</td><td>0.00</td><td>0.00</td><td>0.00</td><td>0.00</td><td>0.00</td><td>0.00</td></t<>	10222060	0 RESERVE SQUARE APARTMENTS, LTD	00000	Ε	12	ST	T	1000	0.00	see 10222003	0.00	0.00	0.00	0.00	0.00	0.00	0.00
1072303         107.46         (T174 AND WALNUT PARK & LOCK LLC         1954         PAYNE         AVE         298600         2141.05         2224.47         2270.74         2230.24         2285.00         2441.05         2486.05           1022005         26         TT71 HAN WALNUT PARK & LOCK LLC         1078.00         407.00         243.00         3101.11         307.61         3428.01         3101.11         307.61         3428.01         3101.11         307.61         443.63         328.01         377.61         388.20         377.61         388.32         397.65         440.59         420.59         440.59         440.59         420.59         440.59         440.59         420.59         440.59         440.59         440.59         440.59         440.59         440.59         440.59         440.59         440.59         440.59         440.59         440.59         440.59         440.59         440.59         440.59         440.59         440.59         440.	10222061	0 RESERVE SQUARE APARTMENTS, LTD	00000	E	12	ST	1	302400	0.00	see 10222003	0.00	0.00	0.00	0.00	0.00	0.00	0.00
1222305       247       1711 AND WALAULT PARK 6 LOCK LLC       01825       WALAUT       AVE       942600       237.07       437.84       324.20       3319.11       3397.45       407.97       437.94       398.20       377.47       479.41       398.21       437.94       498.22       443.40       442.80       458.60       240.84       177.78       398.86       858.65       177.80       798.80       858.85       178.80       858.80       858.80       858.80       178.80       858.80       178.80       858.80       858.80       858.80       178.80       858.80       178.80       858.80       178.80       858.80       178.80       858.80       178.80       178.80       178.80       178.80       178.80       178.80       178.80       178.80       178.80       178.80       178.80       178.80	10223032	244.23 WALNUT ENTERPRISES, LLC	01444		PAYNE	AVE	1	468600	2640.13	585.75	3225.88	3301.68	3379.27	3458.69	3539.97	3623.16	3708.30
1222037         261         1711         AND         131         392.19         372.70         379.41         398.32         397.45         400.79         419.35           10222037         301         THAND WALNUT PARE & LOCK LLC         1943.01         449.30         463.01         464.00         474.80           10222003         251         TTH AND WALNUT PARE & LOCK LLC         1943.01         443.01         464.00         474.80           10222004         551         TTH AND WALNUT PARE & LOCK LLC         1947.14         VE         570.00         773.81         396.92         923.91         223.94         224.94         239.41         232.91         233.95         234.91         234.91         234.91         234.91         234.91         234.91         234.91         234.91         234.91         234.91         234.91         234.91         234.91         234.91         234.91         234.91         234.91         234.91	10223034	167.89 17TH AND WALNUT PARK & LOCK, LLC	01534	1	PAYNE	AVE		286800	1814.89	358.50	2173.39	2224.47	2276.74	2330.24	2385.00	2441.05	2498.42
1022005         1022007 <t< td=""><td>10223035</td><td>247 17TH AND WALNUT PARK &amp; LOCK, LLC</td><td>01636</td><td>1</td><td>PAYNE</td><td>AVE</td><td></td><td>340500</td><td>2670.07</td><td>425.63</td><td>3095.70</td><td>3168.44</td><td>3242.90</td><td>3319.11</td><td>3397.11</td><td>3476.94</td><td>3558.65</td></t<>	10223035	247 17TH AND WALNUT PARK & LOCK, LLC	01636	1	PAYNE	AVE		340500	2670.07	425.63	3095.70	3168.44	3242.90	3319.11	3397.11	3476.94	3558.65
10222057         103         1071 AND WALNUT PARK & LOCK LLC         WALNUT AK         E         71100         232.05         88.88         413.86         412.88         422.84         442.89         443.40         444.41         444.41         444.41         444.41         444.41         444.41         444.41         444.41         444.41         444.41         444.41         444.41        444.41			01625		WALNUT	AVE		64900	281.06	81.13	362,19	370.70	379.41	388.32	397.45	406.79	416.35
10222036         125         1711 AND WAINUT PARK & LOCK, LLC         1011         WWAINUT PARK & LOCK, LLC         PAYNE TO/AVE         352000         172,26         340,36         344,63         358,62         357,78         388,57         391,56           10223040         161 TTH AND WAINIT PARK & LOCK, LLC         PAYNE TO/AVE         111600         005,36         139,50         744,66         772,36         782,36					WALNUT	AVE	1	71100	324,30	88.88	413.18	422.88	432.82	442.99	453.40	464.06	474.96
101         101         101         101         PAYNE TG AVE         32000         172.96         428.25         174.81         223.44         228.85         228.85         228.86         228.86         228.86         228.86         228.86         228.86         228.86         228.86         228.86         228.86         228.87         702.86         471.85         328.25         708.26         471.85         328.27         228.87			01613		WALNUT		1	56300	270.25	70.38	340.63	348.63	356.82	365.21	373.79	382.57	391.56
Instruction         Instruction         PAYNE TCAVE         111600         00.36         139.50         74.48         72.28         780.28         780.28         780.28         780.28         780.28         780.28         780.28         780.28         780.28         780.28         780.28         780.28         780.25         780.25         780.25         780.25         780.25         721.45				1			+			45.25	218.21	223.34	228,59	233.96	239.46	245.08	250.84
10222042         249         DAYHOUSE SQUARE FOUNDATION         01465         CHESTER AVE         22007         299.06         3007.49         2007.49         2007.49         223.84         233.84				1			1	111600	605.36	139.50	744.86	762,36	780,28	798.62	817.38	836,59	856.25
10223043         66         PLAYHOUSE SOLARE FOLINDATION         0000         I/VESTER AVE         1143213         207.49         208.50         2244.57         214.57         228.58         228.58         228.58         228.58         228.58         228.58         228.58         228.58         228.59         228.50         224.57         271.57         771.6         283.57         228.58         228.58         228.58         228.58         228.58         228.58         228.58         228.58         228.58         228.58         228.58         227.58         243.22         248.58         243.25         248.58         243.25         248.58         243.25         248.58         257.58         243.25         248.58         257.58         243.25         243.58         1023.56         640.53         117.53         177.5			01465	+			1			3503.38	6195.07	6340.65	6489.65	6642.16	6798.25	6958.01	7121.52
1022304         0         PLAYHOUSE SQUARE FOUNDATION         00000         WALNUT         AVE         22890         0.00         258.50         258.50         2286.52         2271.51         277.15         289.87         290.34         297.78           1022304         153.71         450000         1653.31         762.50         2731.43         2737.38         2432.23         2490.39         2457.78           1022304         553.42         R & CLEVELAND PROPERTY, LLC         01776         E         17         ST         365000         727.76         440.63         1187.38         176.34         744.50         132.23         2499.39         247.79         133.61         138.31         1070.79         1022.306         31.11         3425.71         4500.50         4605.80         471.40         442.42         493.82         1123.206         31.11         1472.61         439.80         450.30         440.82         449.38         445.21         445.2			01100	╋			1						2134.37	2184.53	2235.87	2288,41	2342.19
10223045         105         114E WALNUT GROUP LLC         01740         E         17         ST         140000         1633 33         552.50         221.63         223.76.39         243.23         249.29         2547.89           10223046         53.42         R & R CLEVELAND PROPERTY, LLC         01748         E         17         ST         130000         77.47         163.63         171.10         778.34         778.45         611.27.26         643.063         1167.36         121.52         123.24         778.34         778.45         611.27.36         778.34         778.45         611.32.26         123.52         123.52         123.29         133.36         195.12         130.29         133.36         195.12         124.84         1273.07         130.29         133.36         195.12         124.84         1273.07         130.29         133.36         193.29         133.36         193.29         133.36         193.29         143.24         499.14         1022306         30.06         147.71         422.86         499.14         1022306         30.06         140.53         444.55         446.52         446.73         445.55         444.77         442.48         434.47         444.82         424.91         445.51         446.53         407.94 <td></td> <td></td> <td>00000</td> <td>+</td> <td></td> <td>283.67</td> <td>290,34</td> <td>297.16</td>			00000	+											283.67	290,34	297.16
122306         52.47         R. & R. CLEVELAND PROPERTY, LLC         01748         E         17         ST         1308900         77.27         168.83         741.10         776.34         776.34         776.34         776.34         776.34         776.34         776.34         776.34         776.34         776.34         1302.99         1333.61         1934.95           10223047         67.33         8.4         CLEVELAND PROPERTIES         O1603-0133         CHESTER AVE         552900         354.11         34.295.78         4396.73         450.05         4405.84         477.71         442.42         4439.24         4439.55         4447.64         442.42         443.55         4447.64         452.42         449.14           10223061         30         PLAYHOUSE SOURE FOUNDATION         01431         CHESTER AVE         673200         302.83         841.50         398.58         407.94         417.53         447.34         4447.74         4442.47         4442.44         4442.47         4442.44         4444.77         4444.94         3447.06           10223061         206         CLEVELAND CTY OF         1325         CHESTER AVE         673200         302.64         841.52         3246.66         3322.96         3401.05         3480.98         3562.				F									2321.83	2376.39	2432.23	2489.39	2547.89
10223007         53328         1011 CEUDINO INC.         01776         E         IT         388850         728.76         480.83         1187.38         1215.28         1243.84         1273.07         1302.99         1333.61         1344.95           10223064         328.83         VICTORY PROPERTIES INC.         01603         CHESTER AVE         75800         356.14         471.71         4424.82         4438.20           10223064         338.91         VICTORY PROPERTIES, INC.         01603         CHESTER AVE         75800         335.11         47.84         429.6         4439.6         429.6         443.96         447.17.1         442.80         447.17.1         442.80         447.17.1         442.80         447.17.1         442.80         447.17.1         442.80         447.17.1         442.80         447.17.1         442.80         447.17.1         442.80         447.17.1         442.80         447.17.1         442.80         447.17.1         442.80         447.17.1         442.80         447.17.1         442.80         447.17.1         442.80         447.17.1         442.81         447.80         447.71         444.80         103.0101         55.81         447.71         424.94         434.70         445.21         1480.41         1192.52         148							+									832,36	
1022304         3228.8         INCTORY PROPERTIES INC.         01600-1633         CHESTER AVE         582800         335.11         44.75         4396.73         4500.05         4605.80         471.10         4824.82         4938.20           1022306         31         VICTORY PROPERTIES, INC.         01603.01633         CHESTER AVE         67800         335.11         94.75         429.86         439.96         450.30         440.88         471.71         442.80         494.14           10223050         30         PLAYHOUSE SQUARE FOUNDATION         CHESTER AVE         652100         324.30         65.13         398.43         3985.21         407.94         473.38         447.64           10223061         2860         CLEVELAND CLEY ONDATION         0165.37         CHESTER AVE         67200         324.30         66.13         398.43         3985.21         405.75         442.49         434.47         444.49.4         434.47         444.50         372.20           10301001         558.8         PLAYHOUSE SQUARE FOUNDATION         CHESTER AVE         325100         983.71         4063.38         1390.06         1422.75         1456.19         1490.41         1525.43         1567.79           10301002         91.24YHOUSE SQUARE FOUNDATION         CHESTER AVE <td></td> <td></td> <td></td> <td>-</td> <td></td> <td>1302.99</td> <td>1333,61</td> <td>1364.95</td>				-											1302.99	1333,61	1364.95
1022306         32638         0UTORY PROPERTIES, INC.         01603         CHESTER AVE         73800         335.1         94.75         429.86         439.96         450.30         460.88         471.71         482.80         494.14           10223050         30         PLAYHOUSE SQUARE FOUNDATION         CHESTER AVE         57800         324.30         81.00         405.30         414.82         424.57         434.55         444.76         455.21         455.31           10223060         30         PLAYHOUSE SQUARE FOUNDATION         10431         CHESTER AVE         57200         324.30         81.00         405.30         414.82         434.45         444.76         447.68           10223061         280         CLEVELAND CITY OF         1125         CHESTER AVE         57200         326.80         841.50         3866.30         395.21         4052.25         4147.47         424.94         434.70         4444.84           10301000         16         PLAYHOUSE SQUARE FOUNDATION         CHESTER AVE         325100         983.71         406.38         1390.00         1442.75         1456.19         1490.41         1556.43         1587.30         1570.79           10301000         174.33         CHESTER AVE         73100         1067.73			ŧ		L		+										4938.20
1022305       30       DIATON LINES LINES       01000       10000       10000       10000       10000       10000       10000       10000       10000       10000       10000       10000       10000       10000       10000       10000       10000       10000       10000       100000       10000       10000       10000       10000       10000       10000       10000       10000       10000       10000       1000000       100000       1000000       11000000       11000000       11000000       11000000       11000000       11000000       11000000       11000000       11000000       11000000       110000000       11000000       110000000       110000000       110000000       110000000       1100000000000000000000000000000000000				<u>1</u>													
International         Internat			01000				+										465.91
101223061         280         CLEVELAND CITY OF         1325         CHESTER AVE         673200         3026.80         841.50         3866.30         3959.21         4052.25         4147.47         4244.94         4344.70         4446.80           10301001         255.82         PLAYHOUSE SQUARE FOUNDATION         00000         E         13         ST         385000         2765.41         481.25         246.66         3322.66         3401.05         3480.98         3565.27         3861.20         5772.75         1451.12         1597.97           10301002         19         PLAYHOUSE SQUARE FOUNDATION         1501         EUCLD         AVE         5000000         7414.47         6250.00         13664.47         13985.55         14314.25         14650.63         1499.49.2         15347.30         15707.96           10301001         0         CHESTER AVE         781000         1887.75         976.25         284.00         293.10         3000.19         3070.69         3142.86         2216.7         3222.31           10301011         468.4         PLAYHOUSE SQUARE FOUNDATION         E         17         905200         3250.46         5302.46         3405.03         3485.04         3865.93         5565.41         5666.98         5620.63			01421	+-			+										
10223061         2630         CLEVELAND CIT OP         1022         014201001         255.82         PLAYHOUSE SQUARE FOUNDATION         3662.78         3646.50         3732.20           10301001         255.82         PLAYHOUSE SQUARE FOUNDATION         CHESTER AVE         325100         983.71         406.38         1390.09         1422.75         1456.19         1490.41         1525.43         1551.28         1597.97           10301001         685.89         PLAYHOUSE SQUARE FOUNDATION         1501         EUCLID         AVE         5000000         7414.47         6250.00         13864.47         13985.59         14314.25         14660.63         1499.42         1537.30         1570.79           10301001         0         CLEVELAND CITY OF         CHESTER AVE         781000         1887.75         976.25         2664.00         2931.30         300.18         5428.83         5556.41         5666.38         42.66         43.66         44.69           10301013         00.69         JALEDELINE AVE         1750000         5063.40         see 10301033         326.44         3428.43         345.04         3666.94         350.71         3732.50           10301016         234.24         MUCTORY PROPERTIES, INC.         PROSPEC AVE         272200         432.40	- }																4446.80
10301001         23382         PCATHOUSE GUARE FOUNDATION         CHESTER         AVE         325100         983.71         406.38         1390.09         1422.75         1456.19         1490.41         1525.43         1561.28         1597.97           10301002         91         PLAYHOUSE SQUARE FOUNDATION         1501         EUCLID         AVE         5000000         7414.47         6250.00         13664.47         1395.59         14314.25         1456.03         1499.42         15347.30         1570.79           10301005         685.89         PLAYHOUSE SQUARE FOUNDATION         1501         EUCLID         AVE         781000         1887.75         976.25         2864.00         2931.30         3000.19         3070.69         3142.86         3216.71         3292.31           10301010         OLEVELAND CITY OF         CHESTER         AVE         1750000         5063.40         see 10301033         5063.40         5182.39         5304.18         5428.83         5556.41         5666.98         5820.63           10301013         300.69         PLAYHOUSE SQUARE FOUNDATION         E         17         ST         905200         3250.46         5030.18         5428.83         5056.41         566.98         5820.63         10301017         40         VICTO																	
Instruct         Strip Ext HOUSE SouARE FOUNDATION         ISONE DATE         One Date         One Date         Openation         ISONE         Date         Date <thdat< th="">         Date         Date</thdat<>			100000	╞													
10301005         10301005         10301005         10301005         10301005         10301005         10301005         10301005         10301005         10301005         10301005         10301005         10301005         10301005         10301005         10301005         10301005         1030101         10301005         1030101         1030101         0         0         102813.0         3000.19         3070.68         3142.86         42.66         43.66         44.69           10301010         0         CLEVELAND CITY OF         CHESTER AVE         175000         5063.40         see 10301033         5063.40         5182.39         5304.18         5428.83         5556.41         5686.98         5820.63           10301013         300.69         PLAYHOUSE SQUARE FOUNDATION         E         17         ST         905200         3250.46         see 10301033         3250.46         3256.47         3325.84         3405.03         342.84         347.80         3686.77         3736.56           10301017         40         VICTORY PROPERTIES, INC.         PROSPEC AVE         272200         432.40         3402.57         772.65         790.81         809.39         828.41         847.88         867.80         888.20           10301017         40 <t< td=""><td></td><td></td><td>4504</td><td></td><td></td><td></td><td></td><td></td><td></td><td></td><td></td><td></td><td></td><td></td><td></td><td></td><td></td></t<>			4504														
Instruction																	
113310101         0         CLEVELAND CHT OF         0 <td></td> <td></td> <td>01500</td> <td>+</td> <td></td> <td>-</td> <td></td>			01500	+		-											
Insol         Insol <th< td=""><td></td><td></td><td>04550</td><td></td><td></td><td></td><td></td><td></td><td></td><td></td><td></td><td></td><td></td><td></td><td></td><td></td><td></td></th<>			04550														
1330103       330.69       PATHOUSE SQUARE POUNDATION       E       17       330000       10301016       221010       2010000       221113       2753.69       2818.40       2888.41       284.84       2952.42       302.11       3092.82       3165.50         10301016       234.28       VICTORY PROPERTIES, INC.,       PROSPEC       AVE       27220       432.40       340.25       772.65       790.81       809.39       828.41       847.88       867.80       888.20         10301017       40       VICTORY PROPERTIES, INC.,       01509       PROSPEC AVE       27220       432.40       340.25       772.65       790.81       809.39       828.41       847.88       867.80       888.20         10301018       44       VICTORY PROPERTIES, INC.,       01609       PROSPEC AVE       2031600       475.64       2539.50       3015.14       3086.00       3158.52       3232.74       3308.71       3386.47       3466.05         10301019       0       PSC HANNA BUILDING LLC       01045       PROSPEC AVE       44800       0.00       56.00       57.32       58.66       60.04       61.45       62.90       64.37         10301022       35       PSC HANNA BUILDING LLC       01400-01512       EUCLID       A			01550	+													
10301016         234.28         1010104         234.28         1010104         2023.20         232.20         243.24         2010104         2023.20         2010104         2023.20         2010104         2010104         809.39         828.41         847.88         867.80         888.20           10301017         40         VICTORY PROPERTIES, INC.,         01509         PROSPEC AVE         2031600         475.64         2539.50         3015.14         3086.00         3158.52         3232.74         3308.71         3386.47         3466.05           10301019         0         PSC HANNA BUILDING LLC         01405         PROSPEC AVE         44800         0.00         56.00         57.32         58.66         60.04         61.45         62.90         64.37           10301021         379.27         PSC HANNA BUILDING LLC         01400-01512         EUCLID         AVE         13099600         4099.91         see 10301322         4099.91         4196.26         4294.87         4395.80         4499.10         4604.83         4713.04           10301022         35         PSC HANNA BUILDING LLC         1402.1D         AVE         13099600         4099.91         see 10301322         378.35         387.24         396.34         405.66         415.19				F	<u> </u>					f							
10301017       40       VICTORY PROPERTIES, INC.,       01509       PROSPEC       AVE       2031600       475.64       2539.50       3015.14       3086.00       3158.52       3232.74       3308.71       3386.47       3466.05         10301018       44       VICTORY PROPERTIES, INC.,       011045       PROSPEC       AVE       2031600       475.64       2539.50       3015.14       3086.00       3158.52       3232.74       3308.71       3386.47       3466.05         10301019       0       PSC HANNA BUILDING LLC       01045       PROSPEC       AVE       44800       0.00       56.00       57.32       58.66       60.04       61.45       62.90       64.37         10301021       379.27       PSC HANNA BUILDING LLC       01400-01512       EUCLID       AVE       13099600       4099.91       see 10301322       378.35       387.24       396.34       405.66       415.19       424.95       434.93         10301022       35       PSC HANNA BUILDING LLC       EUCLID       AVE       10484000       3590.54       see 10301033       3590.54       3674.92       3761.28       3849.67       3940.14       4032.73       4127.50         10301031       332.15       PLAYHOUSE SQUARE FOUNDATION       01511																	
Instant         Instant <t< td=""><td></td><td></td><td></td><td>-</td><td></td><td></td><td></td><td></td><td></td><td></td><td></td><td></td><td></td><td></td><td></td><td></td><td></td></t<>				-													
10301031         379.27         PSC HANNA BUILDING LLC         01400-01512         EUCLID         AVE         13099600         4099.91         see 10301322         4099.91         4196.26         4294.87         4395.80         4499.10         4604.83         4713.04           10301021         379.27         PSC HANNA BUILDING LLC         IEUCLID         AVE         13099600         4099.91         see 10301322         378.35         387.24         396.34         405.66         415.19         424.95         434.93           10301022         35         PSC HANNA BUILDING LLC         I         EUCLID         AVE         332500         378.35         see 10301322         378.35         387.24         396.34         405.66         415.19         424.95         434.93           10301022         0         GREATER CLEVELAND REGIONAL TRANSIT AUTHOR E         17         ST         1000         0.00         1.25         1.28         1.31         1.34         1.37         1.40         1.44           10301031         332.15         PLAYHOUSE SQUARE FOUNDATION         01511         EUCLID         AVE         10484000         3590.54         see 10301033         3590.54         3674.92         3761.28         3849.67         3940.14         4032.73         4127.50<																	
10301021         379.27         PSC HANNA BULDING LLC         01400-01512         LOSOBOD         10200022         378.35         980 HANNA BULDING LLC         442.95         434.93           10301022         35         PSC HANNA BULDING LLC         EUCLID         AVE         332500         378.35         980 H001322         378.35         387.24         396.34         405.66         415.19         424.95         434.93           10301029         0         GREATER CLEVELAND REGIONAL TRANSIT AUTHOFE         17         ST         1000         0.00         1.25         1.28         1.31         1.34         1.37         1.40         1.44           10301031         332.15         PLAYHOUSE SQUARE FOUNDATION         01511         EUCLID         AVE         10484000         3590.54         see 10301033         3590.54         3674.92         3761.28         3849.67         3940.14         4032.73         4127.50           10301032         456.04         PSC BULKLEY BUILDING, LLC.         01407-01501         EUCLID         AVE         2924400         4929.79         see 10301033         4929.79         5045.64         5164.22         5285.57         5409.79         5536.92         5667.03           10301033         200         PLAYHOUSE SQUARE FOUNDATION																	
10301022       35       930 FIAMAGOLDMO LLO       0100 LD       0100 L	10301021		01400-015	512													
10301029         0         GREATER CLEVELAND REGIONAL TRANST ACTIONE         1//         ST         1000         0.000         1000         0.000         1000         0.000         1000         0.000			I	1													
10301031         332.15         PCATHOUSE SQUARE POUNDATION         0131         LOGELD         AVE         1001000         control control         5045.64         5164.22         5285.57         5409.79         5536.92         5667.03           10301032         456.04         PSC BULKLEY BUILDING, LLC.         01407-01501         EUCLID         AVE         2924400         4929.79         see 10301033         4929.79         5045.64         5164.22         5285.57         5409.79         5536.92         5667.03           10301033         200         PLAYHOUSE SQUARE FOUNDATION         1365-1375         EUCLID         AVE         16406500         2162.00         65339.31         67501.31         69087.59         70711.15         72372.86         74073.62         75814.35         77595.99           10301034         200         UNITED WAY SERVICES, INC.         01331-01335         EUCLID         AVE         5603800         2162.00         7004.75         9166.75         9382.17         9602.65         9828.31         10059.28         10295.67         10537.62           10301035         100.36         PLAYHOUSE SQUARE 1317 LLC         01307-01317         EUCLID         AVE         1480300         1084.89         91110.39         1136.48         1163.19         1190.52	10301029			FE_													
10301032         456.04 [PSC BURLET BUILDING, LLC.         0140701301         EUCLID         AVE         2224100         1022.10         for electron         60087.59         70711.15         72372.86         74073.62         75814.35         77595.99           10301033         200         PLAYHOUSE SQUARE FOUNDATION         1365-1375         EUCLID         AVE         16406500         2162.00         65339.31         67501.31         69087.59         70711.15         72372.86         74073.62         75814.35         77595.99           10301034         200         UNITED WAY SERVICES, INC.         01331-01335         EUCLID         AVE         5603800         2162.00         7004.75         9166.75         9382.17         9602.65         9828.31         10059.28         10295.67         10537.62           10301035         100.36         PLAYHOUSE SQUARE 1317 LLC         01307-01317         EUCLID         AVE         1480300         1084.89         91110.39         1136.48         1163.19         1190.52         1218.50         1247.13           10301036         82.44         PLAYHOUSE SQUARE 1305 LIMITED PART 01305         EUCLID         AVE         1436800         891.18         912.12         933.55         955.49         977.95         10000.93         1024.45 <td>10301031</td> <td></td>	10301031																
10301033         200         PLATHOUSE SQUARE FOUNDATION         1363-1375         LOCEID         AVE         1000000000000000000000000000000000000	10301032																
10301034         200         DNTED WAY SERVICES, INC.         0135 F0133         LOCLID         AVE         Concerns of the conce	10301033	200 PLAYHOUSE SQUARE FOUNDATION															
10301035 100.36 PLATHOUSE SQUARE 1317 ELC 0130701317 EGGEID AVE 140000 100100 1001000 1001000 1001000 100100	10301034	200 UNITED WAY SERVICES, INC.	01331-013														
	10301035			317													
10301038 280.07 PLAYHOUSE SQUARE FOUNDATION 01815 E 13 ST 609200 3027.56 761.50 3789.06 3878.10 3969.23 4062.51 4157.98 4255.69 4355.70	10301036		01305														
	10301038	280.07 PLAYHOUSE SQUARE FOUNDATION	01815	E	13	ST	<u> </u>	609200	3027.56	761.50	3789.06	3878,10	3969.23	4062.51	4157.98	4255.69	4355.70

· · · · · · · · · · · · · · · · · · ·		гг	1	1	<u> </u>							0007.45	0450 70		
10301045	266.36 PSC BULKELY BUILDING, LLC.			AVE		1632000		see 10301033	2879.35	2947.02	3016.27	3087.15	3159.70	3233.95	3309.95
10301047	100 PSC BULKELY BUILDING, LLC.	01501	EUCLID &		ļ	150000		see 10301033	1081.00	1106.40	1132.40	1159.02	1186.25	1214.13	1242.66
10301048	30 PSC BULKLEY BUILDING, LLC.	01450-01550		СТ	ļ	293600		see 10301033	324.30	331.92	339.72	347.70	355.88	364.24	372.80
10301049	60 PLAYHOUSE SQUARE FOUNDATION	ļ	EUCLID	AVE	ļ	201700		see 10301033	648.60	663.84	679.44	695.41	711.75	728.48	745.60
10301050	0 PLAYHOUSE SQUARE FOUNDATION	1	EUCLID	AVE	ļ	11475400		see 10301033	0.00	0.00	0,00	0.00	0.00	0.00	0.00
10301051	0 PLAYHOUSE SQUARE FOUNDATION	01407-01501		AVE		2193600		see 10301033	0.00	0.00	0.00	0.00	0.00	0.00	0.00
10301057	0		EUCLID	AVE		1000	0.00	1.25	1.25	1.28	1.31	1.34	1.37	1.40	1.44
10301303	67.55 PSC HANNA BLDG LLC		PROSPEC		1	2835600		see 10301322	730.22	747.38	764.94	782,91	801.31	820.14	839.42
10301304	67.55 HANNA ANNEX LLC		PROSPEC	AVE	2	95800	730.22	119.75	849.97	869.94	890.38	911.31	932.72	954.64	977.08
10301305	67.55 HANNA ANNEX LLC	01401	PROSPEC	AVE	3	860900	730.22	1076.13	1806.34	1848.79	1892.24	1936.70	1982.22	2028.80	2076.47
10301306	67,55 HANNA ANNEX LLC	01401	PROSPEC	AVE	4	868300	730.22	1085.38	1815.59	1858.26	1901.93	1946.62	1992.37	2039.19	2087.11
10301307	67.55 HANNA ANNEX LLC	01401	PROSPEC	AVE		6683200	730.22	8354.00	9084.22	9297.69	9516.19	9739.82	9968.71	10202.97	10442.74
10301308	PLAYHOUSE SQUARE FOUNDATION	01600	EUCLID	AVE		374300	0.00	see 10301322	0.00	0.00	0.00	0.00	0.00	0.00	0.00
10301309	PLAYHOUSE SQUARE FOUNDATION	1600	EUCLID	AVE		1474400	0.00	see 10301322	0.00	0.00	0.00	0.00	0.00	0.00	0.00
10301310	PLAYHOUSE SQUARE FOUNDATION	1600	EUCLID	AVE		112200	0.00	see 10301322	0.00	0.00	0.00	0.00	0.00	0.00	0.00
10301311	PLAYHOUSE SQUARE FOUNDATION	1600	EUCLID	AVE		1474600	0.00	see 10301322	0.00	0.00	0.00	0.00	0.00	0.00	0.00
10301312	416.06 PLAYHOUSE SQUARE FOUNDATION	1600	EUCLID	AVE		825800	4497.61	see 10301322	4497.61	4603.30	4711.48	4822.20	4935.52	5051.51	5170.22
10301313	PLAYHOUSE SQUARE FOUNDATION	1600	EUCLID	AVE		64800	0.00	see 10301322	0.00	0.00	0.00	0.00	0.00	0.00	0.00
10301314	PLAYHOUSE SQUARE FOUNDATION	1600	EUCLID	AVE		1235000	0.00	see 10301322	0.00	0.00	0.00	0.00	0.00	0.00	0.00
10301315	PLAYHOUSE SQUARE FOUNDATION	01600	EUCLID	AVE		1407500	0.00	see 10301322	0.00	0.00	0.00	0.00	0.00	0.00	0.00
10301316	PLAYHOUSE SQUARE FOUNDATION	1600	EUCLID	AVE		3026100	0.00	see 10301322	0.00	0.00	0.00	0.00	0.00	0.00	0.00
10301317	PLAYHOUSE SQUARE FOUNDATION	01600	EUCLID	AVE		1351200	0.00	see 10301322	0.00	0.00	0.00	0.00	0.00	0.00	0.00
10301318	PLAYHOUSE SQUARE FOUNDATION	1600	EUCLID	AVE		542000	0,00	see 10301322	0.00	0.00	0.00	0.00	0.00	0.00	0.00
10301319	PLAYHOUSE SQUARE FOUNDATION	01600	EUCLID	AVE		1505400	0.00	see 10301322	0.00	0.00	0.00	0.00	0.00	0.00	0.00
10301320	PLAYHOUSE SQUARE FOUNDATION	1600	EUCLID	AVE		527600	0.00	see 10301322	0.00	0.00	0.00	0.00	0.00	0.00	0.00
10301321	PLAYHOUSE SQUARE FOUNDATION	1600	EUCLID	AVE		322400	0.00	see 10301322	0.00	0.00	0.00	0.00	0.00	0.00	0.00
10301322		01600	EUCLID	AVE	1	78651900	0,00	93750.00	93750.00	95953,13	98208,02	100515.91	102878.04	105295.67	107770.12
10301323	PLAYHOUSE SQUARE FOUNDATION		EUCLID	AVE		150500	0.00	see 10301322	0.00	0.00	0.00	0.00	0.00	0.00	0.00
10301324	PLAYHOUSE SQUARE FOUNDATION	1621	EUCLID	AVE		356800	0.00	see 10301033	0.00	0.00	0.00	0.00	0.00	0.00	0.00
10301325	1621 KEITH EUCLID, LTD	1621	EUCLID	AVE		257100	0.00	321.38	321.38	328,93	336,66	344.57	352.67	360,95	369.44
10301326	PLAYHOUSE SQUARE FOUNDATION	1621	EUCLID	AVE		1133900	0.00	see 10301033	0.00	0.00	0.00	0.00	0.00	0.00	0.00
10301327	1621 KEITH EUCLID, LTD	1621	EUCLID	AVE		344000	0.00	430.00	430.00	440.11	450.45	461.03	471.87	482.96	494.31
10301328	1621 KEITH EUCLID, LTD	1621	EUCLID	AVE		320200	0.00	400.25	400,25	409.66	419,28	429.14	439.22	449.54	460,11
10301329	PLAYHOUSE SQUARE FOUNDATION	1621	EUCLID	AVE		703100	0.00	see 10301033	0.00	0.00	0.00	0.00	0.00	0.00	0.00
10301330	1621 KEITH EUCLID, LTD	1621	EUCLID	AVE		178500	0.00	223.13	223.13	228.37	233.74	239.23	244.85	250.60	256.49
10301330	PLAYHOUSE SQUARE FOUNDATION	1621	EUCLID	AVE		646600	0.00	see 10301033	0.00	0.00	0.00	0.00	0.00	0.00	0.00
10301332	1621 KEITH EUCLID, LTD	1621	EUCLID	AVE		313000	0.00	391.25	391.25	400.44	409.85	419.49	429.34	439.43	449.76
10301333	PLAYHOUSE SQUARE FOUNDATION	1621	EUCLID	AVE		389000	0.00	see 10301033	0.00	0.00	0.00	0.00	0.00	0.00	0.00
10301333	435.15 1621 KEITH EUCLID, LTD	1621	EUCLID	AVE		7376100	4703.97	9220.13	13924,10	14251.31	14586.22	14928.99	15279.83	15638.90	16006.42
10105022A	1400 CLEVELAND CITY OF	0		AVE		16220300	15134.00	20275.38	35409.38	36241.50	37093.17	37964.86	38857.03	39770.17	40704.77
10105022A		300	ST CLAIR			14153700	0.00	see 10107022	0.00	0.00	0.00	0.00	0.00	0.00	0.00
10103022D	483.33 CLEVELAND CITY OF	0	ST CLAIR			2846300	5224.80	3557.88	8782.67	8989.07	9200.31	9416.52	9637.80	9864.29	10096.10
10107020A	13.33 DUNLAVY, KEITH A.	01444 V	V 10	ST	101	300000	144.10	375.00	519.10	531,30	543.78	556.56	569.64	583.03	596.73
10114802C	13.33 SECRE, BRADY A.		V 10	ST	102	223600	144.10	279.50	423.60	433.55	443.74	454.17	464.84	475.76	486.95
10114803C	13.33 SMIGA, GEORGE M.		V 10	ST	103	225000	144.10	281,25	425.35	435.34	445.57	456.04	466.76	477.73	488.96
				ST	105	180000			369.10	377.77	386.65	395.73	405.03	414.55	424.30
10114804C				ST	105	226800	144.10	283.50	427.60	437.65	447.93	458.46	469.23	480.26	491.54
10114805C				ST	107	223300	144.10	279.13	423.22	433.17	443.35		464.43	475.34	486.51
10114806C				ST	108	210000	144.10	262,50	406.60	416.15	425.93	435.94	446.19	456.67	467,40
10114807C		1			201	262900	144.10	328.63	472.72	483.83	495.20	506.84	518.75	530.94	543.42
10114808C					201	233600	144.10	292.00	436.10	446.35	456.83	467.57	478.56	489.80	501.31
10114809C					202	253000	144.10	330.00	474.10	485.24	496.64	508.31	520.26	532.48	545,00
10114810C		<b></b>		ST	203	204000	144.10	281.25	425.35	435.34	445.57	456.04	466.76	477.73	488.96
10114811C					204	184700		230.88	374.97	383.78	392.80	402.03	411.48	421.15	431.05
10114812C				ST	205	235600	144.10	294.50	438.60	448.90	459.45	470.25	481.30	492.61	504,19
10114813C				ST	200	235600	144.10		431.60	441.74	452.12	462.75	473.62	484.75	496.14
10114814C	13.33 TARICSKA, JOSEPH K JR. TRS.	01444 V	V 10	131	1201	20000	144.10	207.30	-01,00	[*****	, 52. 12				

[	· · · · · · · · · · · · · · · · · · ·	1	The Let	1	1								100 20		
10114815C	13.33 DEMATTEIS, JAMES L	01444	W 10	ST	208	225000	144.10	281.25		435.34	445,57	456.04	466,76	477,73	488.96
10114816C	13.33 CHUANG, WUU-SHUNG & MANN-MANN C		W 10	ST	301	263500	144.10	329.38		484.60	495.99		519.57	531.78	544.28
10114817C	13.33 GALHOTRA, ASHISH K.	01444	W 10	ST	302	247300	144.10	309.13		463.87	474.77	485.93	497,35	509.04	521.00
10114818C	13.33 FEIN, KEVIN & LIBASSI, ELIZABETH D.	01444	W 10	ST	303	185700	144.10	232.13	376.22	385.06	394.11	403.37	412.85	422.56	432,49
10114819C	13.33 LINDSEY JR, ROBERT	01444	W 10	ST	304	190500	144.10	238.13	382.22	391.20	400.40	409.81	419.44	429.29	439.38
10114820C	13.33 GETTENS, REGAN J.	01444	W 10	ST	305	188900	144.10	236.13	380.22	389.16	398.30	407.66	417.24	427.05	437.08
10114821C	13.33 SIWINSKI, DALE J. AND SIWINSKI, BARBA	01444	W 10	ST	306	267000	144.10	333.75	477.85	489.08	500.57	512.33	524.37	536.70	549.31
10114822C	13.33 JONES, CANDACE M.	01444	W 10	ST	307	258800	144.10	323,50	467.60	478.59	489,83	501.34	513.13	525.18	537.53
10114823C	13.33 BECKER, ANTHONY T.	01444	W 10	ST	308	230800	144.10	288.50	432.60	442.76	453.17	463.82	474.72	485.87	497.29
10114824C	13.33 SIWINSKI, DALE J & SIWINSKI, BARBARA	01444	W 10	ST	401	306000	144.10	382.50	526.60	538.97	551.64	564.60	577.87	591.45	605.35
10114825C	13.33 STAYSNIAK, DALE W (ETAL)	01444	W 10	ST	402	244000	144.10	305.00	449.10	459.65	470.45	481,51	492.82	504.41	516.26
10114826C	13.33 MILLER, DAVID C. AND MILLER, MARILYN	01444	W 10	ST	403	279000	144.10	348.75	492.85	504.43	516.28	528.42	540.83	553.54	566.55
10114827C	13.33 MATTS, MARY JANE	01444	W 10	ST	404	192800	144.10	241.00	385.10	394.15	403.41	412.89	422.59	432.52	442.69
10114828C	13.33 MORRISON, JOHN C. AND MORRISON, M	01444	W 10	ST	405	173100	144.10	216.38	360,47	368.94	377.61	386.49	395.57	404.87	414,38
10114829C	13.33 MILLER, MARYLOU	01444	W 10	ST	406	237000	144.10	296.25	440.35	450.70	461.29	472.13	483.22	494,58	506.20
10114830C	13.33 YOUNG, NORMAN J.	01444	W 10	ST	407	218600	144.10	273.25	417.35	427.15	437.19	447.47	457.98	468.75	479.76
10114831C	13.33 ANK, CHAD E & LUBECKY, JESSICA A	01444	W 10	ST	408	227000	144.10	283,75	427.85	437,90	448,19	458,72	469.50	480.54	491.83
10114832C	13.33 GRIFFIN, ALLEN	01444	W 10	ST	501	184300	144.10	230.38	374.47	383.27	392.28	401.50	410.93	420.59	430.47
10114833C	13.33 BAUTISTA, JAN R.	01444	W 10	ST	502	191900	144.10	239.88	383.97	393.00	402.23	411.68	421.36	431.26	441.39
10114834C	13.33 LENEGHAN JR., DAVID M.	01444	W 10	ST	503	188900	144.10	236,13	380,22	389,16	398,30	407,66	417,24	427.05	437.08
10114835C	13.33 GRIFFITH, MELISSA & EDWARD	01444	W 10	ST	504	172000	144,10	215,00	359,10	367.54	376.17	385.01	394.06	403,32	412.80
10114836C	13.33 FULTON, ROBIN L.	01444	W 10	ST	505	172000	144.10	215.00	359,10	367.54	376.17	385.01	394.06	403.32	412.80
10114837C	13.33 NEWKIRK, KARL E. TRS	01444	W 10	ST	506	225000	144,10	281.25	425,35	435,34	445,57	456.04	466.76	477,73	488,96
10114838C	13.33 GAY, VIRGINIA	01444	W 10	ST	507	239000	144.10	298,75	442.85	453.25	463.91	474.81	485.97	497.39	509.07
10114839C	13.33 SHEMO, EDWARD S.	01444	W 110	ST	508	215000	144.10	268.75	412.85	433.25	432.48	442.64	453.04	463.69	474.59
	13.33 1444 WEST 10 ST LTD	01444	W 10	ST	601	210900	144,10	263.63	407.72	417.30	432.40	437.15	403.04	403.03	468,70
10114840C		01444	W 10		602	205000	144,10	256.25	407.72	409.76	419.38	437.13	439.33	449.65	460.22
10114841C		+	W 10	ST	602	205000	······	257.88	400.33	405.70	413.30	430,98	441.11	451,48	462.09
10114842C	13.33 BORGER REAL ESTATE HOLDINGS, LLC	01444		ST			144.10				445.57	456.04	441.11	431.40	488.96
10114843C	13.33 WELLS, DAVID K. & WELLS, ANNA E.	01444	W 10	ST	604	225000	144.10	281.25	425.35	435.34					
10114844C	13.33 MAWBY, ROBERT A.	01444	W 10	ST	605	140000	144.10	175.00	319.10	326.60	334.27	342.13	350.17	358.40	366,82
10114845C	13.33 PRISM REALTY & DEVELOPMENT CO.	01444	W 10	ST	606	177600	144.10	222.00	366.10	374.70	383.51	392.52	401.74	411.18	420.85
10114846C	13.33 ROGGE, GRETCHEN H.	01444	W 10	ST	607	167600	144.10	209.50	353.60	361.91	370.41	379.12	388.03	397.14	406.48
10114847C	13.33 COX, MATTHEW R.	01444	W 10	ST	608	187400	144.10	234,25	378.35	387.24	396.34	405.65	415,19	424.94	434.93
10114848C	5.8 REMI PROPERTY HOLDINGS LLC	01370	W 9	ST	101	248000	62.70	310.00	372.70	381.46	390.42	399,60	408.99	418.60	428.43
10114849C	5.8 PARRINO, ELIZABETH ANN	01374	W 9	ST	201	272900	62.70	341.13	403.82	413.31	423.03	432.97	443.14	453.56	464.21
10114850C	5.8 ZALUD LEE	01374	W 9	ST	301	230000	62.70	287.50	350.20	358.43	366.85	375,47	384.30	393,33	402.57
10114851C	5.8 CIRJAK MARKO & BAT-CIRJAK SNJEZANA	01374	W 9	ST	401	326100	62.70	407.63	470.32	481.38	492.69	504.27	516.12	528.25	540.66
10114852C	5.8 PREVITE, CHRISTOPHER P.	01374	w 9	ST	402	273700	62.70	342.13	404.82	414.34	424.07	434.04	444.24	454.68	465.36
10123006B	35.3 SKYLINE CLEVELAND RENAISSANCE LLC		PUBLIC S	· ·		1480600	381.59	1850.75	2232.34	2284.80	2338.50	2393.45	2449.70	2507.26	2566.19
10123011B	316.4 SKYLINE CLEVELAND RENAISSANCE LLC	00301	SUPERIO	AVE		2760500	3420.28	3450.63	6870.91	7032.38	7197.64	7366.78	7539.90	7717.09	7898.44
10123050A	1962.39 HURON HOLDINGS, LLC		HURON	RD	<b>_</b>	22237000	21213.44	93750.00	114963.44	117665.08	120430.21	123260.32	126156.93	129121.62	132155.98
10123050B	543.67 KD TOWER CITY, LLC		PROSPEC	AVE		5118400	5877.07	6398.00	12275.07	12563.54	12858.78	13160.96	13470.24	13786.79	14110.78
10123050D	0 REGIONAL TRANSIT		RTA			14000000	0.00	17500.00	17500.00	17911.25	18332.16	18762.97	19203.90	19655,19	20117.09
10123050E	582.59 KD TOWER-PARKING LLC		W SUPERIO	AVE		700000	6297.80	875.00	7172.80	7341.36	7513.88	7690.46	7871.18	8056.16	8245.47
10123050F	162.04 CLEVELAND PROPCO II LLC	00100	PUBLIC S	QUARE		66426400	1751.65	72937.81	74689.46	76444.66	78241.11	80079.78	81961.66	83887.75	85859.12
10123050G	162.04 QUINTUS LANDLORD LLC	00100	PUBLIC S	QUARE		12824300	1751.65	see 10123050/	1751.65	1792.82	1834.95	1878.07	1922.20	1967.38	2013.61
10123050H	162.04 QUINTUS LANDLORD LLC	00100	PUBLIC S	QUARE		2100	1751.65	see 10123050/	1751.65	1792.82	1834.95	1878.07	1922.20	1967.38	2013.61
101230501	162.04 QUINTUS LANDLORD LLC	00100	PUBLIC S	QUARE		12385400	1751.65	see 10123050/	1751.65	1792.82	1834.95	1878.07	1922.20	1967.38	2013.61
10123050J	0 ROCK OHIO CAESARS CLEVELAND LLC		CANAL	RD		10972100	0.00	see 10123050/	0.00	0.00	0.00	0.00	0.00	0.00	0.00
10123052K	SKYLIGHT OFFICE TOWER HOLDINGS, LI	01660	W 2ND	ST		200	0.00	0.25	0.25	0.26	0.26	0.27	0.27	0.28	0.29
10123052L	SKYLIGHT OFFICE TOWER HOLDINGS, LI		W 2ND	ST	1	200	0.00	0.25	0.25	0.26	0.26	0.27	0.27	0.28	0.29
10123052L	POST OFFICE PLAZA, LLC	1	HURON	RD		2113500	0.00	2641.88	2641.88	2703.96	2767,50	2832.54	2899.10	2967.23	3036.96
10123052M	KD POST OFFICE LLC		HURON	RD		2000	0.00	2.50	2.50	2.56	2.62	2.68	2.74	2.81	2.87
10123032N	RAISIN INDUSTRIES, LLC	00230	W HURON	RD		6877900		see 10123050/	0.00	0.00	0.00	0.00	0.00	0.00	0.00
10123072A	RAISIN INDUSTRIES, LLC		W HURON	RD		340400		see 10123050A	0.00	0.00	0.00	0.00	0.00	0.00	0,00
	TOWER CITY AVENUE LLC		W 3	ST		5924100		see 10123050/	0.00	0.00	0.00	0.00	0.00	0.00	0.00
10123072C		I	1.4 19	191	L	0024100	0.00	000 10 1200001	0.00	0.00	0.00	01			

		04545	W	10	IST	<b>T</b>	260400	0.00	see 10123050/	0.00	0.00	0.00	0,00	0.00	0.00	0.00
10123072D	RHA 250, LLC	01515	w	<b>↓</b>	ST		17000		see 10123050/	0.00	0.00	0.00	0.00	0.00	0.00	0.00
10123072E	RHA 250, LLC	100000			1		17000		see 10123050/	0.00	0.00	0.00	0.00	0.00	0.00	0.00
10123072F	RAISIN INDUSTRIES, LLC		1.01	TOWERC	Ist	+	1100		see 10123050/	0.00	0.00	0.00	0.00	0.00	0.00	0.00
10123072G	RAISIN INDUSTRIES, LLC		W	t	ST		1100	[	see 10123050/	0.00	0.00	0.00	0.00	0.00	0.00	0.00
10123072H	RAISIN INDUSTRIES, LLC		-									0.00	0.00	0.00	0.00	0.00
101230721	RAISIN INDUSTRIES, LLC	<u> </u>	w		ST		1100		see 10123050/	0.00	0.00			0.00	0.00	0.00
10123072J	RAISIN INDUSTRIES, LLC		-	HURON	RD		1100		see 101230504	0.00	0.00	0.00	0.00			
10123072K	SKYLIGHT OFFICE TOWER HOLDINGS, LI			2ND	ST		200	0.00	0.25	0.25	0.26	0.26	0.27	0.27	0.28	0.29
10123072L	SKYLIGHT OFFICE TOWER HOLDINGS, LI	01660	W	2ND	ST	+	200	0.00		0.25	0.26	0.26	0.27	0.27	0.28	0.29
10123072M	POST OFFICE PLAZA, LLC	ļ	_	HURON	RD	+	3163900	0.00	3954.88	3954.88	4047.81	4142.94	4240.30	4339.94	4441.93	4546.32
10123072N	KD POST OFFICE LLC	ļ		HURON	RD		2000	0.00		2.50	2.56	2.62	2.68	2.74	2.81	2.87
10123072P	KD POST OFFICE LLC			HURON	RD		2000	0.00		2.50	2.56	2.62	2,68	2.74	2.81	2.87
10123072Q	KD POST OFFICE LLC	L		HURON	RD	ļ	2000	0.00	2.50	2.50	2.56	2.62	2.68	2.74	2.81	2.87
10123072R	CLEVELAND PROPCO II LLC			PROSPEC		.	272100		see 10123050F	0.00	0.00	0.00	0.00	0.00	0.00	0.00
10123072S	CLEVELAND PROPCO II LLC			PROSPEC			2000		see 10123050F	0.00	0.00	0.00	0.00	0.00	0.00	0.00
10123085A	RAISIN INDUSTRIES, LLC	00230	w	HURON	RD		1938500	0.00	see 10123050/	0.00	0.00	0.00	0.00	0.00	0.00	0.00
10123085B	RAISIN INDUSTRIES, LLC	00230	W	HURON	RD		980100	0,00	see 10123050/	0.00	0.00	0.00	0.00	0.00	0.00	0.00
10123085C	RAISIN INDUSTRIES, LLC			TOWER C	ITY		56200	0.00	see 10123050/	0.00	0.00	0.00	0.00	0.00	0.00	0.00
10123085D	RAISIN INDUSTRIES, LLC			TOWER C	ITY		84300	0.00	see 10123050/	0.00	0.00	0.00	0.00	0.00	0.00	0.00
10123085E	RAISIN INDUSTRIES, LLC	00230	W	HURON	RD		49300	0.00	see 10123050/	0.00	0.00	0.00	0.00	0.00	0.00	0.00
10123085G	RHA 250, LLC	01515	W	3	ST		161700	0.00	see 10123050/	0.00	0.00	0.00	0.00	0.00	0.00	0.00
10123085H	RAISIN INDUSTRIES, LLC			PROSPEC	AVE		1100	0.00	see 10123050/	0.00	0.00	0.00	0.00	0.00	0.00	0.00
101230851	RAISIN INDUSTRIES, LLC			PROSPEC	AVE		1100	0.00	see 10123050/	0,00	0.00	0.00	0.00	0.00	0.00	0.00
10123085K	KD TOWER CITY, LLC	00050		PUBLIC S	QUARE		200	0.00	0.25	0.25	0.26	0.26	0.27	0.27	0.28	0.29
10123085L	KD TOWER CITY, LLC	00050		PUBLIC S	QUARE		200	0.00	0.25	0.25	0.26	0.26	0.27	0.27	0.28	0.29
10123085M	KD TOWER CITY, LLC		T	TOWER C	ITY		2000	0.00	2.50	2.50	2.56	2.62	2.68	2.74	2.81	2.87
10123100A	RAISIN INDUSTRIES, LLC	00230	W	PUBLIC	SQ		736800	0.00	see 10123050/	0.00	0.00	0.00	0.00	0.00	0.00	0.00
10123100B	KD TOWER CITY, LLC	00050		PUBLIC S	QUARE		2000	0.00	2.50	2.50	2.56	2.62	2.68	2.74	2.81	2.87
10123100C	RAISIN INDUSTRIES, LLC		w	HURON	RD		605000	0.00	see 10123050/	0.00	0.00	0.00	0.00	0,00	0.00	0.00
10123100D	SKYLIGHT OFFICE TOWER HOLDINGS, LL	01660	W	2ND	ST	1	34098500	0.00	42623.13	42623.13	43624.77	44649.95	45699.22	46773.16	47872.33	48997.32
10123100E	RHA 250, LLC	01515	W	3	ST		165300	0.00	see 10123050/	0.00	0.00	0.00	0.00	0.00	0.00	0.00
10123100F	489.5 SKYLINE PROPERTY PARTNERS, LLC	00250	w	HURON	RD		4124800	5291.50	see 10123050/	5291.50	5415.85	5543.12	5673.38	5806.71	5943.16	6082.83
10123100H	RAISIN INDUSTRIES, LLC		w	6	ST		1100	0.00	see 10123050/	0.00	0.00	0.00	0.00	0.00	0,00	0.00
101231001	RAISIN INDUSTRIES, LLC		w	3	ST		1100	0.00	see 10123050/	0.00	0.00	0.00	0.00	0.00	0.00	0.00
10123100J	RAISIN INDUSTRIES, LLC		w	2	ST		1100	0.00	see 10123050/	0.00	0.00	0.00	0.00	0.00	0.00	0.00
10123100K	RAISIN INDUSTRIES, LLC			PROSPEC			1100	0.00	see 10123050/	0,00	0.00	0.00	0.00	0.00	0.00	0.00
10123100L	RAISIN INDUSTRIES, LLC		1	HURON	AVE		1100	0.00	see 101230504	0.00	0.00	0.00	0.00	0.00	0.00	0.00
10123100M	RAISIN INDUSTRIES, LLC		1	HURON	AVE		1100	0.00	see 10123050/	0.00	0.00	0.00	0.00	0.00	0.00	0.00
10123100N	RAISIN INDUSTRIES, LLC		1	HURON	AVE		1100	0.00	see 10123050/	0.00	0.00	0.00	0.00	0.00	0.00	0.00
10123100P	RAISIN INDUSTRIES, LLC		-	PROSPEC			5500	0.00	see 10123050/	0.00	0.00	0.00	0.00	0.00	0.00	0.00
10123100P	665.5 RAISIN INDUSTRIES, LLC			HURON	RD		2000		see 10123050A	7194.06	7363.12	7536.15	7713.25	7894.51	8080.03	8269.91
10123100Q	94 SKYLIGHT OFFICE TOWER HOLDINGS, LL	01660	w	2ND	ST		2000	1016.14	2.50	1018.64	1042.58	1067.08	1092.15	1117.82	1144.09	1170.98
10123100R	TOWER CITY AVENUE, LLC	00050	+	PUBLIC S			200		see 10123050/	0.00	0.00	0,00	0.00	0.00	0.00	0.00
101231003	KD TOWER CITY, LLC	00050	+	PUBLIC S			200	0.00	0.25	0.25	0.26	0.26	0.27	0.27	0.28	0.29
	KD TOWER CITY, LLC	00000	+	PUBLIC S			2000	0.00	2,50	2.50	2.56	2.62	2.68	2.74	2.81	2.87
10123100U			+	PUBLIC S		+	1000		see 101230504		0.00		0.00	0.00	0.00	0.00
10123100V	RAISIN INDUSTRIES, LLC 1310.2 KD POST OFFICE LLC	1500	11		ST	1	14745000			32594.51	33360.48		34946.85	35768.10	36608.65	37468.95
10123100W		00100	1	PUBLIC S	_		6595300		see 101230504	1751.65	1792.82	1834.95	1878.07	1922.20	1967.38	2013.61
10123100X	162.04 QUINTUS LANDLORD, LLC	00000	w		ST	1	112300		see 10123050/	0.00	0.00	0.00	0.00	0.00	0.00	0.00
10123101F	RAISIN INDUSTRIES, LLC	00250		∠ HURON	RD	<b> </b>	2000		see 10123050/		0.00	0.00	0.00	0.00	0.00	0,00
10123102F	SKYLINE PROPERTY PARTNERS, LLC		1.			+	30800		see 10123050/	0.00	0.00	0.00	0.00	0.00	0.00	0.00
10123103F	RAISIN INDUSTRIES, LLC	00000	1.41	HURON	RD		1700		see 10123050/	0.00	0.00	0.00	0.00	0.00	0.00	0.00
10123104F	RHA 250, LLC	00000	W		ST	+			see 10123050/	0.00	0.00	0.00	0.00	0.00	0.00	0.00
10123105F	RHA 250, LLC	00000	W		ST		1700		see 10123050/	0.00	0.00	0.00	0.00	0.00	0.00	0.00
10123106F	RHA 250, LLC	00000	W		ST	+	1700		see 10123050/	0.00	0.00	0.00	0.00	0.00	0.00	0.00
10123107F	SKYLINE PROPERTY PARTNERS, LLC	00250	<u></u>		RD		2000				0.00	0.00	0.00	0.00	0.00	0.00
10123108F	RAISIN INDUSTRIES, LLC	00000		PROSPEC	AVE	1	138200	0.00	see 10123050/	0.00	0.00	0.00	0.00	0.00]	0.001	0.00

10123113A	KD TOWER CITY, LLC	00050		PUBLIC SO	UARE		439100	0.00	548.88	548.88	561.77	574.98	588.49	602,32	616.47	630.96
10123174A	RHA 250, LLC	01515	W	3	ST		20932900	0.00	see 10123050/	0.00	0.00	0.00	0.00	0.00	0.00	0.00
10123200A	KD TOWER CITY, LLC	00050		PUBLIC SO	UARE		51727200	0.00	64659.00	64659.00	66178.49	67733.68	69325.42	70954.57	72622.00	74328.62
10124001B	401 SAPPHIRE ACQUISITIONS LLC			HURON	RD		482100	4334,81	see 10123050/	4334.81	4436.68	4540.94	4647.65	4756.87	4868.66	4983.07
10124002C	574.2 SAPPHIRE ACQUISITIONS LLC	00025	W	PROSPEC	RD	1	30839200	6207,10	see 10123050/	6207.10	6352,97	6502.26	6655.07	6811.46	6971.53	7135.36
10124003B	503.4 SAPPHIRE ACQUISITIONS LLC	00101		PROSPEC	AVE	1	16811000	5441.75	see 10123050/	5441.75	5569.64	5700.52	5834.48	5971.59	6111.93	6255.56
10222030A	496.4 1701 HOLDINGS LLC	01701	E	13	ST		1090900	5366.08	1363.63	6729.71	6887.86	7049.72	7215.39	7384.95	7558,50	7736.12
139295.868						1505788.3	4295138.265	5800927	5937248	6076774	6219578	6365738	6515333	6668443		

.